Timanus Tenant House HO-881 8325 Grove Angle Road, Ellicott City Howard County ca. 1850 Private

The Timanus Tenant House (19th c.) is located off of Waterloo Road about 3 miles southwest of downtown Ellicott City, in Howard County, Maryland. The house, possibly once part of "Avoca" (HO-422), is now set on a 2-acre lot in a subdivision developed between WWII and the present.

The Timanus Tenant House, the primary building on the property, is a 1 ½-story, 3-bay, probably log-built, vernacular dwelling. The building is in good condition, but is nearly unrecognizable as an historic structure because it is sheathed in replacement materials and does not retain wood windows or doors. The house has a side-gable roof and a rectangular footprint.

The Timanus Tenant House is associated with events that have made a contribution to the broad patterns of Howard County history. The house, which appears to be an early 19th c. log-built house - now located in a WW-II-era subdivision - was once part of a prominent Ellicott City area farm. This type of log-built two-room dwelling was historically amongst the most common dwelling forms in the county. As the county transforms from an agricultural area to a wealthy suburb, these sorts of small vernacular dwellings are increasingly rare.

Inventory No. HO-881

Maryland Historical Trust Maryland Inventory of Historic Properties Form

1. Name of	Property	(indicate preferred na	ame)			
historic	Timanus Tenant	House				
other	n/a					
2. Location						
street and number	8325 Gro	ve Angle Road			not for pub	lication
city, town	Ellicott C	ity			vicinity	
county	Howard C	o.				
3. Owner of	Property	(give names and mailing a	addresses of all	owners)		
name	Ralph P. Jett					
street and number	8325 Grove Ang	gle Road		telephone	n/a	
city, town	Ellicott City	Week	state MD	zip code	21043	
4. Location	of Legal D	escription	*			· · · · · · · · · · · · · · · · · · ·
The same of the sa		Howard County Land Records		liber 3955 folio 4	163	20
city, town	Columbia	tax map 31	tax parcel	35 tax l	ID number 02	2-220385
Contri Detern Detern Recor	buting Resource in mined Eligible for the mined Ineligible for ded by HABS/HAE ic Structure Report	n National Register District Local Historic District the National Register/Maryland the National Register/Maryla R cor Research Report at MHT				
6. Classifica						
	ntion	Current Function		Resource	e Count	
6. Classifica Category district		Current Functionagriculture	landscape	Resource Contribution		ntributing
Categorydistrict _X_building(s)	Ownershippublic private	agriculturecommerce/trade	recreation/c	Contribution	ng Noncon	buildings
CategorydistrictX_building(s)structure	Ownership public	agriculturecommerce/tradedefense	recreation/c	Contribution 1 0	Noncon 1 0	buildings sites
CategorydistrictX_building(s)structuresite	Ownershippublic private	agriculturecommerce/trade	recreation/c	Contribution Culture	ng Noncon	buildings
CategorydistrictX_building(s)structure	Ownershippublic private	agriculturecommerce/tradedefense _X_domesticeducationfunerary	recreation/oreligion social transportation work in prog	Contribution culture	Noncon 1 0 0	buildings sites structures
CategorydistrictX_building(s)structuresite	Ownershippublic private	agriculturecommerce/tradedefense _X_domesticeducation _funerarygovernment	recreation/oreligion social transportation work in programmers	Contribution	Noncon 1 0 0 0 1	buildings sites structures objects Total
CategorydistrictX_building(s)structuresite	Ownershippublic private	agriculturecommerce/tradedefense _X_domesticeducationfunerary	recreation/oreligion social transportation work in prog	Contribution 1	Noncon	buildings sites structures objects Total Resources

-	1200	
7	Doccr	intion
	Descr	puon

Inventory No. HO-881

Condition

X	excellent	deteriorated
	_ good	ruins
	fair	X altered

Prepare both a one paragraph summary and a comprehensive description of the resource and its various elements as it exists today.

The Timanus Tenant House (8325 Grove Angle Road) was surveyed from the public way because the owner did not grant permission to survey the property. This should provide enough information for general inclusion in the Maryland Inventory of Historic Properties. However, additional documentation should be taken if the property is going to be developed or the house is going to be demolished.

The Timanus Tenant House (19th c.) is located off of Waterloo Road about 3 miles southwest of downtown Ellicott City, in Howard County, Maryland. The house, possibly once part of "Avoca" (HO-422), is now set on a 2-acre lot in a subdivision developed between WWII and the present.

The Timanus Tenant House, the primary building on the property, is a 1 ½-story, 3-bay, probably log-built, vernacular dwelling. The building is in good condition, but is nearly unrecognizable as an historic structure because it is sheathed in replacement materials and does not retain wood windows or doors. The house has a side-gable roof and a rectangular footprint. The house is covered with aluminum siding, has asphalt roofing and has replacement windows and replacement shutters. The main house has two wings: a shed roofed 1-story rear addition that extends across the rear façade and a gable-roofed addition that projects from the north façade of the rear ell and the main house.

The Timanus Tenant House is ascribed a ca. 1800 construction date in the State of Maryland assessment data. Owners almost always provide the date of construction when buildings are attributed an early date. While exterior inspection cannot confirm or deny this early date of construction, the building does display a common form for 19th c. log-built houses in the area.

The primary façade of the house faces east. The east façade is organized around its entry bay, although all of the openings are located slightly off-center is as is common in two-room floor plans. A 1-story hipped-roof porch with brick piers and a wood deck extends across the front façade.

The side (north and south) façades of the main house do not have any 1st story openings. One attic window opening is centered in the gable on each façade. A shed-roofed porch covers a side door on the south façade of the rear wing, which presumably houses the kitchen. A window opening is centered on the east façade of the gable-roofed addition.

A late 20th century CMU 2-car garage is located southwest of the house and a U-shaped asphalt drive leads past the house to the garage.

8. Signific	ance			Inventory No. HO-881
Period	Areas of Significance	Check and j	ustify below	
1600-1699 1700-1799 X 1800-1899 1900-1999 2000-	 X agriculture archeology architecture art commerce communications community planning conservation 	 economics education engineering entertainment/ recreation ethnic heritage exploration/ settlement 	 health/medicine industry invention landscape architect law literature maritime history military 	performing arts philosophy politics/government ure religion science social history transportation other:
Specific dates	1850, 1882, 1951, 19	955	Architect/Builder un	nknown
Construction da	ates 1 st half 19 th c.			
Evaluation for:				
	National Register	N	laryland Register	Xnot evaluated

Prepare a one-paragraph summary statement of significance addressing applicable criteria, followed by a narrative discussion of the history of the resource and its context. (For compliance projects, complete evaluation on a DOE Form – see manual.)

The Timanus Tenant House is associated with events that have made a contribution to the broad patterns of Howard County history. The house, which appears to be an early 19th c. log-built house - now located in a WW-II-era subdivision - was once part of a prominent Ellicott City area farm. This type of log-built two-room dwelling was historically amongst the most common dwelling forms in the county. As the county transforms from an agricultural area to a wealthy suburb, these sorts of small vernacular dwellings are increasingly rare.

The Timanus Tenant House was a worker's house on a larger estate. In 1850, Michael Pue sold 110 acres that was part of the land grants Chews Resolution Manor and a small part of Chews Vineyard to William T. Timanus. This property was part of "Avoca" (HO-422), which remains nearby on Montgomery Road. By 1860, the Timanus House (no longer extant) appears on the *Martenet's Map*. William T. Timanus was a wealthy butcher and farmer and the house at Grove Angle Road presumably housed workers at the farm. It is not yet known whether the house was built as part of Avoca or by the Timanus family.

In 1860, the Timanus family consisted of William Timanus (aged 50) – a butcher and farmer, Mary (aged 45), Laura (aged 15), Fannie (aged 13), Anna (aged 3), Willie (aged 11), Kate (aged 1), and William E. (aged 7), Oliver Martin (aged 16) – a farm hand, Howard Dorsey (aged 7), an African-American farm hand, and Harriett Linn (aged 20), a mixed race house servant. William Timanus' real estate was valued at \$12,000 and his personal estate at \$5,700.

In 1882, the property was sold to Alfred V. Thomas, who owned Avoca at that date, in a Trustee's sale, presumably after the death of both William and Mary Timanus. The property remained in the Thomas family until the middle of the 20th century when Emily Thomas McCloskey and her husband sold a 5.907-acre parcel to Walter and Harriett Ryan. In 1955, the Ryans sold a 2-acre portion including the Timanus Tenant House to Pelmar and Mabel C. Jett. Mabel Jett died in 1997 and Pelmar Jett Sr. transferred the house to his son Pelmar Ralph Jett, who still owns the house.

Department of Commerce – Bureau of the Census, Eighth Census of United States: 1860, Population Schedule, 2nd District, page 40.

9. Major Bibliographical References

Inventory No. HO-881

Department of Commerce – Bureau of the Census. Census of United States: Population Schedule, 1860, 1870, 1900, 1910, 1920, 1930.

Hopkins, G.M. Atlas of Howard County, Maryland, 1878. Ellicott City, MD: Howard County Bicentenial Commission, Inc., 1975.

Howard County Land Records, Dorsey Building, Columbia. See attached chain of title for specific libers and folios.

Martenet, Simon J. Martenet's Map of Howard County, Maryland. Baltimore, 1860.

10. Geographical Data

Acreage of surveyed property
Acreage of historical setting
Quadrangle name

2 acres
110 acres
Quadrangle scale: 1:24,000

Verbal boundary description and justification

The boundary for the Timanus Tenant house corresponds to Map 31, Grid 13, Parcel 35, which is the buildings' current legal lot.

11. Form Prepared by

name/title	Jennifer Goold, Historic Sites Surveyor		
organization	Howard County Department of Planning & Zoning	date	Sept 9, 2005
street & number	3430 Courthouse Drive	telephone	410-313-4335
city or town	Ellicott City	state	MD

The Maryland Inventory of Historic Properties was officially created by an Act of the Maryland Legislature to be found in the Annotated Code of Maryland, Article 41, Section 181 KA, 1974 supplement.

The survey and inventory are being prepared for information and record purposes only and do not constitute any infringement of individual property rights.

return to:


Maryland Historical Trust DHCD/DHCP 100 Community Place Crownsville, MD 21032-2023 410-514-7600

Pelmar C. Jett, by Pelmar Ralph Jett, his attorney-in- fact	Pelmar Ralph Jett	03- 26- 1997	3922	463	Deed	0.00	2	Mabel C. Jett died February 25, 1997.
Walter W. Ryan, Jr. and Harriett E. Ryan	Pelmar C. Jett and Mabel C. Jett	12- 07- 1955	275	491	Deed	5.00	2	
Emily Thomas McCloskey and Ervin G. McCloskey, her husband, et al	Walter W. Ryan, Jr. and Harriett E. Ryan	03- 02- 1951	223	327	Deed	5.00	5.907	Being part of the secondly described of those two parcels of ground which, by deed dated December 10, 1914 and recorded in Liber 104, folio 430 were granted and conveyed by Alfred V. Thomas and wife to James Clark Thomas. James Clark Thomas died, intestate, on the 23rf of December, 1922 and his widow, Marian Brian Thomas and daughters, Martha Clark Thomas, and Emily Thomas McClockey, under the name of Marian Emily Thomas, as his heirs-at-law. Marian Brian Thomas died February 23rd, 1929 and devised all her interest in said farm to Marian Emily Thomas, therein calling her Emily B. Thomas; The said Marian Emily Thomas intermarried with Lester C. Wilbur Jr., from whom she divorced August 4, 1943 and has since intermarried with Ervin G. McCloskey.

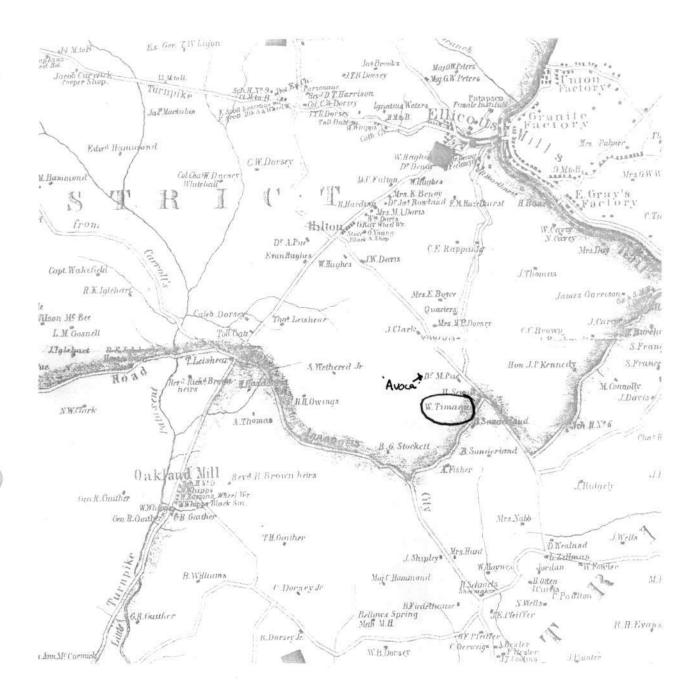
Henry E.	Alfred V.	05-	45	93	Deed	4310	110 acres,	Whereas by a decree of the Circuit Court of
Wooster, Trustee	Thomas	26- 1882					1 rood, and 19 square perches	Howard County passed on the 15th day of January 1876 in the case of E. A. Talbott, administrator, and others vs. Willimena Timanus, and others, Henry Wooster was appointed trustee to sell the property, sale of which was reported 23rd of August in 1878.
Michael Pue	Wm T. Timanus	08- 24- 1850	10	183	Deed	dollars and 62.5 cents	110 acres, 1 rood, and 19 square perches	Part of Chews Resolution Manor and a small part of Chews Vineyard.

Pelmar C. Jett, by Pelmar Ralph Jett, his attorney-in- fact	Pelmar Ralph Jett	03- 26- 1997	3922	463	Deed	0.00	2	Mabel C. Jett died February 25, 1997.
Walter W. Ryan, Jr. and Harriett E. Ryan	Pelmar C. Jett and Mabel C. Jett	12- 07- 1955	275	491	Deed	5.00	2	
Emily Thomas McCloskey and Ervin G. McCloskey, her husband, et al	Walter W. Ryan, Jr. and Harriett E. Ryan	03- 02- 1951	223	327	Deed	5.00	5.907	Being part of the secondly described of those two parcels of ground which, by deed dated December 10, 1914 and recorded in Liber 104, folio 430 were granted and conveyed by Alfred V. Thomas and wife to James Clark Thomas. James Clark Thomas died, intestate, on the 23rf of December, 1922 and his widow, Marian Brian Thomas and daughters, Martha Clark Thomas, and Emily Thomas McClockey, under the name of Marian Emily Thomas, as his heirs-at-law. Marian Brian Thomas died February 23rd, 1929 and devised all her interest in said farm to Marian Emily Thomas, therein calling her Emily B. Thomas; The said Marian Emily Thomas intermarried with Lester C. Wilbur Jr., from whom she divorced August 4, 1943 and has since intermarried with Ervin G. McCloskey.

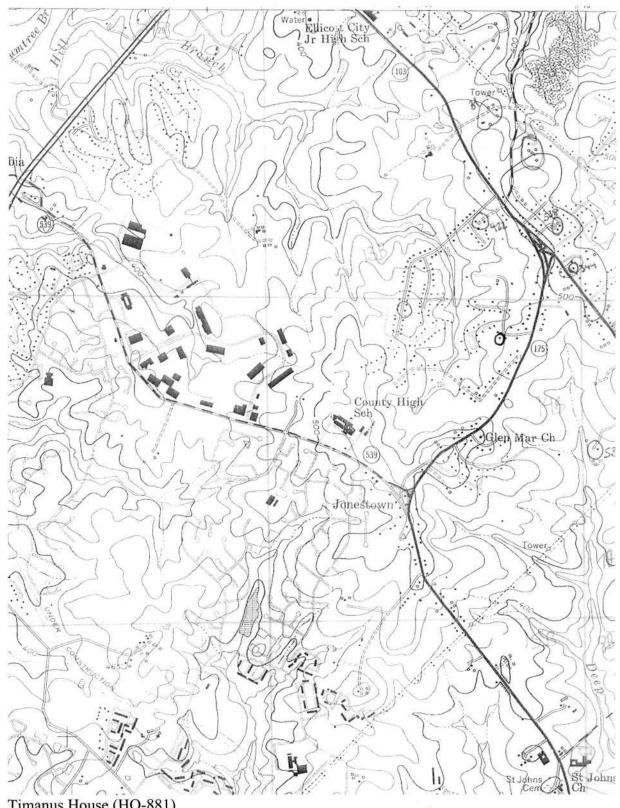
Henry E. Wooster, Trustee	Alfred V. Thomas	05- 26- 1882	45	93	Deed	4310	110 acres, 1 rood, and 19 square perches	Whereas by a decree of the Circuit Court of Howard County passed on the 15th day of January 1876 in the case of E. A. Talbott, administrator, and others vs. Willimena Timanus, and others, Henry Wooster was appointed trustee to sell the property, sale of which was reported 23rd of August in 1878.
Michael Pue	Wm T. Timanus	08- 24- 1850	10	183	Deed	3314 dollars and 62.5 cents	110 acres, 1 rood, and 19 square perches	Part of Chews Resolution Manor and a small part of Chews Vineyard.



Timanus House (HO-881) 8325 Grove Angle Road, Ellicott City Howard County Site plan/Aerial photo



Timanus House (HO-881) 8325 Grove Angle Road, Ellicott City Howard County 1860 Martenet's Map



Timanus House (HO-881) 8325 Grove Angle Road, Ellicott City Howard County USGS Savage Quad



HO-881 Timanus Tenant House. Howard County, MD Jennifer Good 09-05 MD SHPO View W. Shows house and garage in setting. 1061