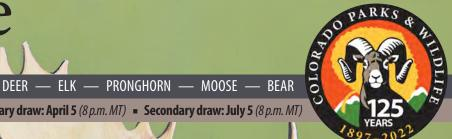
2022 Colorado Big Game



APP DEADLINES — Primary draw: April 5 (8 p.m. MT) = Secondary draw: July 5 (8 p.m. MT)

JPB

2022 BIG GAME BROCHURE CORRECTIONS

UPDATED: MARCH 30, 2022

been updated with this correction.

Please see the Colorado Parks and Wildlife website at **cpw.state.co.us/regulations** for complete regulation information.

NOTE: THE ONLINE VERSION OF THE BROCHURE HAS THE MOST ACCURATE, UP-TO-DATE INFORMATION.

PAGE(S)	CORRECTION			ASI	PRINTED) IN E	ROCH	IURE	
	DEE	R: MUZZLE	LOAD	ER HUNT	CODE	TABI	.E		
	The deer muzzleloader hunt code table was not complete at the time of publication.		1 101115	122, 125, 126, 127, NEW					
26	The correct information is: GMUs 123, 124, 125 and 126 should have been included in the deer muzzleloader hunt code table, with a "see unit _" next to them. These GMUs do		122 Plains	■129, 130, 132, 139, NEW 145, 146)ct. 8—16 vner permis.	Bu sion is c		D-M-122-O2-M e before applying.	A
	appear in the applicable GMU grouping for the hunt code itself.		127 Plains	see unit 122	nivate.				
	The online version of the brochure has been updated with this correction.				Deer mu	zzlelo	ader h	unt code table, p	age 26
	ELK: MI	UZZLELOAD	DER &	RIFLE H	UNT CO	DE T	ABLE		
	One muzzleloader cow elk hunt code and several rifle cow elk hunt codes for GMUs 14 and 214 had the wrong List designation at the time of publication.		14	14, 214		Eith	er	E-E-014-01-M	A
			*		Elle	Cov		E-F-014-O1-M	B B
	The correct information is:				LIK	muzzi	elouue	r hunt code tabl	e, paye 45
	GMU grouping 14, 214 for muzzleloader:			CI	Late		cow	L-F-UIJ-LI-K	
	Hunt code E-F-014-O1-M is a List A license, NOT a List B license.			14	0ct. 15–1 0ct. 29–N		Bull Cow Cow	E-M-014-O1 (E-F-014-O1 R E-F-014-O1 R	A B B
42 46 51	GMU 14 for rifle: The following hunt codes are List A licenses, NOT List B		14	14	Nov. 12— Nov. 23—2		Cow Bull Cow	E-F-014-O. R E-M-014-O. R E-F-014-O4	
43, 46, 51	licenses: E-F-014-O1-R			14, 214	Dec 1 21	1			
	E-F-014-O1-R E-F-014-O2-R			1					
	E-F-014-O3-R E-F-014-O4-R			3, 4, 5, 214, 301, 441	0ct. 15–1		Cow	E-F-003-O1-	В
	GMU 214 for rifle: The following hunt codes are List A licenses, NOT List B			■214	Oct. 15–1 Oct. 29–N Nov. 12–1	ov. 6	Bull Cow Cow	E-M-214-O1 R E-F-214-O2 R E-F-214-O3 R	A B B
	licenses: E-F-214-O2-R			-217	Nov. 23–2	····	Bull	E-M-214-O4 R E-F-214-O4-	A
	E-F-214-O3-R E-F-214-O4-R		214	=214 Landov Most land is p		sion is a	advisabl	le before applying.	
	The online version of the brochure has				FIL	riflo h	unt co	dotablo nanos d	16 and 51

Elk rifle hunt code table, pages 46 and 51

PRONGHORN: RIFLE HUNT CODE TABLE

The pronghorn rifle hunt code table was not complete at the time of publication.

The correct information is:

57

Hunt code A-M-068-O1-R for GMU grouping 68, 681 and 682 should have this note for GMU 681: "681 is huntable only W of CR 46AA and W of divide between Saguache Creek and Kerber Creek drainages. Map online: cpw.state.co.us/ maps"

The online version of the brochure has been updated with this correction.

ועכ	see unit 59				
	68, ∎681, 682	0ct. 1–9	Buck	A-M-068-O1-R	
	82, =681	0ct. 1–9	Buck	A-M-082-O1-R	Α
	02, =001	0(1, 1-)	Doe	A-F-082-O1-R	Α
681	82, = 681 private land only	Sept. 15–30 <i>Early</i>	Doe	A-F-082-P5-R	В
	•681 is huntable only E of CR 46AA and E of divide between Saguache Creek and Kerber Creek drainages. Map online: cpw.state.co.us/maps				
682	see unit 68	***************************************		***************************************	

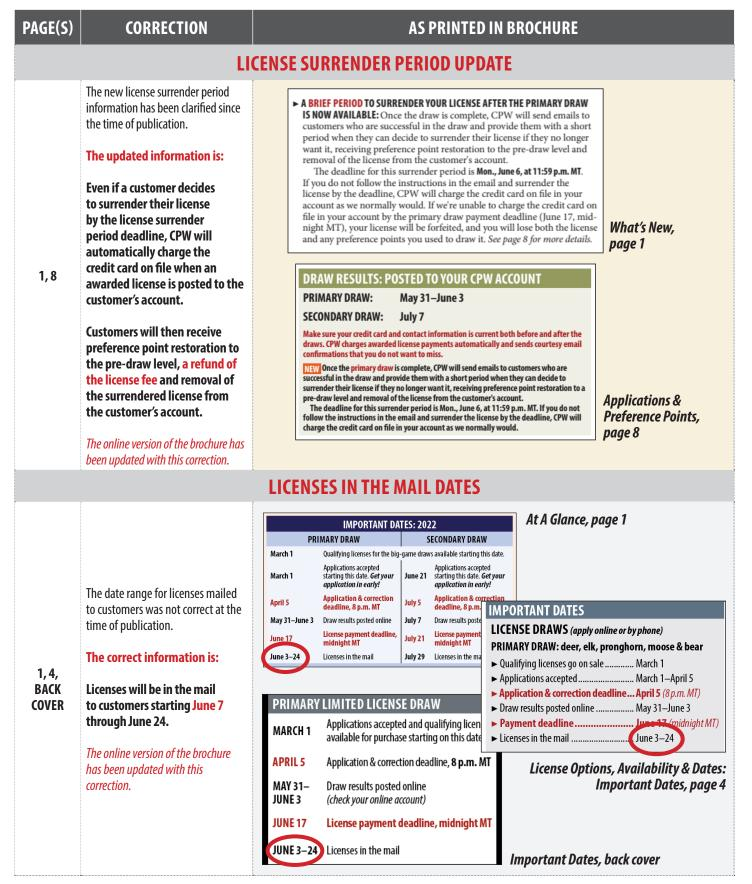
Pronghorn rifle hunt code table, page 57

2022 BIG GAME BROCHURE CORRECTIONS

UPDATED: FEB. 23, 2022

Please see the Colorado Parks and Wildlife website at cpw.state.co.us/regulations for complete regulation information.

NOTE: THE ONLINE VERSION OF THE BROCHURE HAS THE MOST ACCURATE, UP-TO-DATE INFORMATION.



	RED AST	ERISK IN DEER & ELK HUNT CODE TABLES							
	The reason for the red asterisks next to certain hunt codes for deer and elk was not entirely clear at the time of publication.								
	The information is:	Oct. 29–Nov. Doe D-F-009-O2-R A Nov. 12–18 Doe D-F-009-O3-R A							
	A total of 8 hunt codes (4 deer and 4 elk) in the rifle hunt code	■9, 19, 191 Nov. 12=10 Dec. 3-17 Late Doe D-F-009-L1-R A							
DEER: 27, 28	tables have dates that are still subject to approval at the March	9 Oct. 29–Nov. 30* Buck D-M-009-L1-R B							
ELK: 45, 49, 50, 51	Commission meeting. These hunt codes are marked with a red asterisk.	■9 private land Sept. 1—Nov. 30 Doe D-F-009-P5-R B only							
	Customers can find this information under "Need to	9 Landowner permission is advisable before applying. Most land is private.							
	Know" in the Deer and Elk sections, pages 20 and 35.	Rifle deer hunt code table, page 27							
	The online version of the brochure has been updated with this correction.								
	NONRESI	DENT SEASON CHOICE MOOSE VALID GMUs							
	The valid units for the nonresident season choice moose hunt code M-M-007-O1-X were not correct at the time of publication.								
61	The units valid to hunt in for hunt code M-M-007-O1-X are 7, 8 and 191, NOT 181 as printed.	Transformation Transfo							
	<i>The online version of the brochure has been updated with this correction.</i>	Nonresident season choice moose hunt code table, page 61							
		GMU DESCRIPTIONS							
	The boundary description for GMU 4 was not correct at the time of publication.	3 MOFFAT CO. bounded on N by WY; on E by Colo. 13 and CRs 108, 3, 5 & 17; on S by Yampa River, U.S. 40 and Colo. 318; on W by Little Snake River.							
69	The correct information is:	4 MOFFAT & ROUTT COs. bounded on N by WY; on E by Moffat CR1, Routt CR 82, USFS 150							
20	The southern boundary of GMU 4 is U.S. Hwy. 40 (NOT U.S. Hwy. 4).	and Elkhead Creek; on S V.S. 4; h W by Colo. 13. 5 MOFFAT & ROUTT COs.							
	The online version of the brochure has been updated with this correction.	bounded on N by WY; on E by Continental Divide; on S by Little Snake-Elk River divide and USFS 42; on W by USFS 150, Routt CR 82 and Moffat CR 1.							

GMU descriptions, page 69



BIG GAME HUNTING PHOTOS



Ryan Dougherty with his first Colorado bull elk, harvested with an over-the-counter licese.

© Alex Mann

Susan Thao with her first deer. © Mong Lor

Chandra Sanderson and her mule deer from Colorado high country. © Billy Lawrence

Hunter Coy, 13 years old, and his first mule deer, taken near Rifle on one of many hunts with his grandpa Mark. © Mark Rowden

-

Steve O'dell with his bull elk after a successful public-land hunt. © Kipp Ellmann













Alfredo Michael Lopez and his grandpa Alfredo Lopez Sr. with Alfredo Michael's first buck. © Alfredo Lopez Jr.

Scott and Candace Bassett with her first pronghorn, taken at 100 yards on the first morning of the hunt. © Scott Bassett



After 18 years of applying, Jeff Anderson is successful on his once-ina-lifetime moose hunt. © Donnie Hootens

Sisters on a successful doe hunt near Craig. © Duane Newton





Morgan Ortiz and her second mule deer. © *Michael Ortiz*

12-year-old Addie Nichols' first mule deer, taken at 190 yards. © *Greg Nichols*





▲ Jeremy Woolf and his first whitetail buck, taken on opening day in eastern Colorado. © *Kevin Nash*


Lifelong hunter Megan Hazlett on a successful hunt at Red Mountain Open Space. © *Steve Hazlett*



Brendan Howell with his pronghorn. © Mark Hensley







ONLINE FEATURES

Check out more Colorado Parks & Wildlife on our <u>VIMEO</u> & <u>YOUTUBE</u> CHANNELS

VIDEOS:









MY FIRST BIG GAME HUNT



Livin' the Wildlife Rocky Mountain Elk

W.M.



Livin' the Wildlife

ñ.

Shiras Moose

© CPW photo by Tony Gurzick

LIVIN' THE WILDLIFE: ROCKY MOUNTAIN ELK & SHIRAS MOOSE



Buy/Apply Online Licenses and applications

License Agent List Find an agent near you

CONTENTS

CONTENTS

	WHAT'S NEW: 2022; AT A GLANCE	•••••	.1
	PLANNING YOUR HUNT; COVER PHOTO	••••	2
	HUNTING LICENSE TERMS & DEFINITIONS	••••	3
	LICENSE INFORMATION		
	 Sales dates; important dates; nonresident license allocations License, application, Habitat Stamp & preference point fees 		
	 Residency requirements; hunter education; Habitat Stamps; qualifying licenses. 		6
	Landowner Preference Program (LPP); auction/raffle licenses; hunters with disabilit	ies	.7
	APPLICATIONS & PREFERENCE POINTS		
	 Application & correction deadlines; payment deadlines; draw result information . Account, application & group hunt information online 		8
	 Refunds, reissues & exchanges 		8
	 Preference points; preference point fee; weighted preference points How to read hunt codes & hunt code tables 	1	9
1	GENERAL INFORMATION11	1-1	3
	Big-game species identification chart	1	1
	 Hunting reservation system; Big Game Walk-in Access Program; Fishers Peak Shed antler closure; Ranching for Wildlife (RFW); outreach licenses; dream hunts 	1 1	2
	 Legal big-game hunting hours; guides & outfitters 	1	2
	 Know before you go: carcass tags; OHVs; GPS & your harvest site; horses; ear tags How to help out CPW: hunter surveys; herd management plans; TIPs program; CWD 	1)1	3
1	HUNTING LAWS		
	Legal methods of take	1	4
	 Illegal activities: Top 10 Most Common Hunting Violations; hunter orange & pinl Restrictions; bag limits; carcass tags; evidence of sex; transporting/donating game 		
1	YOUTH HUNTING		
	• Youth hunting rules for deer, elk, pronghorn & bear	1	7
_	MAPS: Youth deer, elk & pronghorn extended season hunting		
	HYBRID DRAW		
	DEER		
	MAP: CWD prevalence	2	21
	CWD mandatory testing GMUs; hunt code tables, including season choice2 MAP: Over-the-counter (OTC) whitetail-only hunts		
	 Hunt code tables: whitetail only	3 3	4
	ELK	5–5	2
	 Season dates; new information; preference point hunt code; List A, B & C licenses3 MAP: CWD prevalence 		
	MAP: OTC antlerless archery hunts	3	8
	MAP: OTC antlered & either-sex archery hunts MAP: OTC antlered 2nd & 3rd season rifle hunts		
	MAP: OTC either-sex plains rifle hunts	4	1
	CWD mandatory testing notice; hunt code tables	1–5	2
	PRONGHORN	3-5	7
	 Season dates; new information; preference point hunt code; List A, B & C licenses MAP: OTC either-sex archery hunts 	5 5	4
	Hunt code tables	5-5	7
	M00SE		
	 Season dates; new information; List A, B & C licenses; mandatory inspections Weighted preference points; preference point hunt code 		
	 Hunt code tables, including season choice	9–6	1
	BEAR		
	 Season dates; new information; preference point hunt code; List A, B & C licenses Mandatory inspections; multiple options for hunting bear 		
	Hunt code tables	3-6	57
	MAP: OTC & OTC add-on licenses		
	LANDS		
	= Lailu Ciosules & use lestil(Ciolis		
	Game management unit (GMU) descriptions6		
		7	3

Printed for free distribution by: COLORADO PARKS AND WILDLIFE (CPW) 6060 Broadway, Denver, CO 80216 - 303-297-1192



cpw.state.co.us

OUR MISSION: The mission of Colorado Parks and Wildlife is to perpetuate the wildlife resources of the state, to provide a quality state parks system and to provide enjoyable and sustainable outdoor recreation opportunities that educate and inspire current and future generations to serve as active stewards of Colorado's natural resources.

COLORADO PARKS AND WILDLIFE DIRECTOR Dan Prenzlow

COLORADO PARKS AND WILDLIFE COMMISSION MEMBERS, as of July 2021

Carrie Besnette Hauser, Chair	
Charles Garcia, Vice-Chair	
Luke B. Schafer, Secretary	
Taishya Adams	
Betsy Blecha	
Marie Haskett	
Dallas May	

Duke Phillips, IV Eden Vardy Jay Tutchton Karen Michelle Bailey Dan Gibbs, ex-officio member Kate Greenberg, ex-officio member Dan Prenzlow, CPW Director

© John P. Boone for CPW, 1978

REGULATION BROCHURE EDITOR Chelsea Harlan

PRINTED

February 2022 by Publication Printers, Denver: 525,000 copies Printing paid for with hunting and fishing license fees.

The Colorado Division of Parks and Wildlife (CPW) receives federal financial assistance from multiple bureaus within the U.S. Department of the Interior. Under Title VI of the 1964 Civil Rights Act (as amended), Section 504 of the Rehabilitation Act of 1973, Title II of the Americans with Disabilities Act of 1990 (as amended), the Age Discrimination Act of 1975 and Title IX of the Education Amendments of 1972, the U.S. Department of the Interior and its bureaus prohibit discrimination on the basis of race, color, religion, national origin, gender, disability or age. In addition, CPW adheres to all antidiscrimination laws of the state of Colorado. For more information on how to request an accommodation or to file a grievance, please visit cpw.state.co.us/accessibility.

COVER PHOTO

NOTICE: Laws and regulations in this brochure are paraphrased for easier understanding and are intended only as a guide. Complete Colorado wildlife statutes and regulations are available at the CPW offices listed below and online: cpw.state.co.us/regulations

CPW REGIONAL & AREA OFFICE LOCATIONS

ADMINISTRATION

6060 Broadway Denver, 80216 303-297-1192 (M-F, 8 a.m.-5 p.m. MT)

ONLY THE OFFICES BELOW can assist hunters with animal checks and taking samples that are related to hunting activities. See CPW's website for a complete list of our park locations that can also sell licenses, issue duplicate licenses and accept some licenses for refunds.

BRUSH 28167 County Rd. T Brush, 80723 970-842-6300

COLORADO SPRINGS 4255 Sinton Rd.

Colorado Springs, 80907 719-227-5200

DENVER 6060 Broadway Denver, 80216 303-291-7227

DURANGO 151 E. 16th St. Durango, 81301 970-247-0855

FORT COLLINS 317 W. Prospect Rd. Fort Collins, 80526 970-472-4300

GLENWOOD SPRINGS Glenwood Springs, 81601 **GRAND JUNCTION**

GUNNISON 300 W. New York Ave. Gunnison, 81230 970-641-7060

HOT SULPHUR SPRINGS 346 Grand County Rd. 362 Hot Sulphur Springs, 80451 970-725-6200

LAMAR 2500 S. Main St. Lamar, 81052 719-336-6600

MEEKER 73485 Hwy. 64 Meeker, 81641 970-878-6090

0088 Wildlife Wav 970-947-2920

711 Independent Ave. Grand Junction, 81505 970-255-6100

MONTE VISTA 0722 S. Rd. 1 E. Monte Vista, 81144 719-587-6900 MONTROSE

2300 S. Townsend Ave. Montrose, 81401 970-252-6000

PUEBLO 600 Pueblo Reservoir Rd. Pueblo, 81005 719-561-5300

SALIDA 7405 Hwy. 50 Salida, 81201 719-530-5520

STEAMBOAT SPRINGS 925 Weiss Dr. Steamboat Springs, 80487 970-870-2197

WHAT'S NEW: 2022

➤ A BRIEF PERIOD TO SURRENDER YOUR LICENSE AFTER THE PRIMARY DRAW IS NOW AVAILABLE: Once the draw is complete, CPW will send emails to customers who are successful in the draw and provide them with a short period when they can decide to surrender their license if they no longer want it, receiving preference point restoration to the pre-draw level, a refund of the license fee and removal of the license from the customer's account.

The deadline for this surrender period is **Mon., June 6, at 11:59 p.m. MT**. If we're unable to charge the credit card on file in your account by the primary draw payment deadline (June 17, midnight MT), your license will be forfeited, and you will lose both the license and any preference points you used to draw it. *See page 8 for more details.*

- ► THE LICENSE EXCHANGE FEE POLICY HAS CHANGED: All license exchanges will now be charged a fee of \$5 (formerly 50 percent of the cost of the license, not to exceed \$25). See "Exchanges" on page 8 and more details on our website: cpw.state.co.us/refunds#exchanges
- ► THERE IS NO LONGER A MAXIMUM LET-OFF PERCENTAGE FOR HAND-HELD BOWS: See "Hand-held Bows," page 14.
- ▶ **BOUNDARY MODIFICATIONS FOR SOME GMUs:** See the updated descriptions for GMUs 11 and 211 starting on page 69, "Game Management Unit (GMU) Descriptions." GMUs 3, 4, 12, 13, 22, 23, 32, 33 and 301 have had the "Colo. 13/789" boundary description clarified as "Colo. 13."

► REMEMBER THAT YOUTH-ONLY HUNT CODES ARE PART OF THE YOUTH PREFERENCE DRAW! The same hunt code choice requirement applies: If youth enter more than one hunt code on their application, ALL HUNT CODES must be youth-preference-eligible hunt codes and/or youth-only hunt codes.

Eligible hunt codes for youth preference are limited license hunt codes for doe pronghorn, antlerless and either-sex deer, and antlerless elk. Any hunt code with a "K" in the season is a youth-only hunt code, such as D-F-043-K2-R. See "The Draw(s): Youth Draw Preference" on page 17 for more information on youth hunting.

► MANDATORY CHRONIC WASTING DISEASE (CWD) TESTING IN SELECT GMUS:

In 2022, CPW will require mandatory submission of CWD test samples (heads) from all deer harvested during rifle seasons from specific hunt codes. Not all hunt codes in a unit were selected for mandatory CWD testing. Hunters that harvest a deer in the specified hunt codes will be required to submit their deer head to a CPW submission site for testing. There will be no charge for mandatory testing. Get more information about where and how to submit a CWD sample: cpw.state.co.us/cwd

If a hunter is not selected for mandatory testing but wants to know whether their harvested deer or elk has CWD, they can submit their animal's head and pay a testing fee of \$25. In 2022, testing fees for voluntary submissions will be waived for all moose statewide and all deer from hunt codes that were not selected for mandatory testing but are within the same GMUs that were selected for mandatory testing. Voluntary submissions are accepted annually statewide. *See page 22 of the "Deer" section for a list of the mandatory GMUs and page 13 for more about CWD.*

NEW DEER, ELK, PRONGHORN, MOOSE & BEAR CHANGES: For detailed species-specific new hunts and changes, see the individual species pages:
 Deer: page 20 Pronghorn: page 53 Bear: page 62
 Elk: page 35 Moose: page 58

CPW RECOMMENDS ARCHERY HUNTERS WEAR FLUORESCENT ORANGE OR PINK DURING OVERLAPPING SEASONS

Archery deer, elk, moose and bear hunters are encouraged, though not required, to wear fluorescent orange or pink during the overlapping archery and muzzleloader seasons to help address safety concerns. The overlap for these seasons in 2022 is Sept. 10–18. *See "Hunter Orange & Pink" on page 15.*

AT A GLANCE

IMPORTANT DATES: 2022				
PR	IMARY DRAW	SECONDARY DRAW		
March 1	Qualifying licenses for the big-	Qualifying licenses for the big-game draws available starting this date.		
March 1	Applications accepted starting this date. <i>Get your</i> <i>application in early!</i>	June 21	Applications accepted starting this date. <i>Get your</i> <i>application in early!</i>	
April 5	Application & correction deadline, 8 p.m. MT	July 5	Application & correction deadline, 8 p.m. MT	
May 31–June 3	Draw results posted online	July 7	Draw results posted online	
June 17	License payment deadline, midnight MT	July 21	License payment deadline, midnight MT	
June 7–24	Licenses in the mail	July 29	Licenses in the mail	

Aug. 2 at 9 a.m. MT: Over-the-counter (OTC), *including add-on bear licenses*, and remaining (leftover) limited licenses on sale online, in person and by phone.

Check out the Colorado Hunting Atlas for maps, available access and more! cpw.state.co.us/huntingatlas

SEASON DATES: 2022				
	ARCHERY	MUZZLELOADER	RIFLE	
Be sure to che	eck the hunt code p	ages for additional	species-specific season dates!	
Deer Elk Bear	Sept. 2–30*	Sept. 10—18*	Sept. rifle (bear): Sept. 2–30* 1st rifle (elk & bear): Oct. 15–19 2nd rifle: Oct. 29–Nov. 6 3rd rifle: Nov. 12–18 4th rifle: Nov. 23–27 Plains rifle (deer): Oct. 29–Nov. 8	
Pronghorn	Aug. 15—Sept. 20*	Sept. 21–29	0ct. 1–9*	
Moose	Sept. 10—30	Sept. 10—18	0ct. 1–14*	

*Unless otherwise noted in the hunt code tables.



HUNTING RESERVATION SYSTEM, page 12 cpw.state.co.us/bghuntingreservations

Check out the "Colorado's Big-Game Species" video! See how to identify our 10 big-game species: vimeo.com/478718115

Get those kids hunting! Find info on YOUTH HUNTS, pages 17–19, and online: cpw.state.co.us/youthhunting

NOTE: STATE OF COLORADO PROPERTIES

Not all state lands (blue on most maps) are open to the public. Some require permission from the leaseholder. Please see the current Colorado Recreation Lands brochure *(the new version is available each July)* for a complete list of state wildlife areas, state trust lands and state parks open to the public: **cpw.state.co.us/rec-lands**

Go online for the most up-to-date version of the brochure, including any corrections: cpw.state.co.us/bg/brochure

PLANNING YOUR HUNT

This brochure will help you decide which big-game species you'd like to hunt, when and where you'd like to hunt, which method of take you'd like to use and the requirements for getting your hunting license. It only takes a few steps to plan your hunt!



DO YOU HAVE YOUR HUNTER EDUCATION?

You'll need to have your hunter education certification and card number before applying for the draw(s) or purchasing a hunting license if you were born after Jan. 1, 1949. Remember that you *must* carry proof of hunter education in the field when you hunt! *See pages 5–6 for additional license requirements and how to obtain an apprentice certificate.*



WHICH SPECIES DO YOU WANT TO HUNT?

Colorado offers 10 big-game species. This brochure has hunting rules and options for deer (mule and whitetail), elk, pronghorn, moose and bear. Pick the species and sex you're interested in hunting: Page 11 has information that helps identify different big-game animals.





WHERE DO YOU WANT TO HUNT?

Colorado is divided into hunting areas called game management units (i.e. GMUs). It's important that every hunter knows the boundaries of their hunting area, including private land boundaries. Check out the state map and unit descriptions in the back of this brochure or online: cpw.state.co.us/maps

4

WHEN DO YOU WANT TO HUNT?

In general for deer, elk and bear hunting, archery season starts in early Sept. and lasts almost a month. Muzzleloader season starts in the middle of archery season, and four rifle seasons follow that.

The first rifle season is limited to elk and bear hunting only. The second, third and fourth rifle seasons are for elk, bear **and** deer hunters, who will be in the field at the same time.

5

WHAT DO YOU WANT TO HUNT WITH?

Colorado has seasons for archery, muzzleloader and rifle/associated methods hunting. "Associated methods" are shotguns, handguns, muzzleloaders that are a minumum of .40 caliber (.50 caliber for elk and moose), hand-held bows and crossbows. Legal requirements for the various methods and transporting them in the field are described in this brochure.





7

TYPES OF LICENSES YOU CAN GET

Each year, a set (limited) number of licenses is allotted to each GMU. You can apply for the big game draw(s) to get one of these limited licenses, or after the draws are over, you can purchase a remaining (leftover) limited license when they go on sale.

Some licenses for elk, pronghorn and bear are also available without needing to enter the draw(s) and are not restricted in quantity (unlimited). These can be purchased over the counter after they go on sale online, by phone and in person at sales agents around the state.

READ THIS BROCHURE!

Now that you have a plan, be sure to read through this brochure to help get your license and be prepared out in the field.

The first 19 pages have all of your basic hunting

information: new changes, license information, options and sales dates, general information, hunting laws, application information and deadlines, and how to read the hunt code tables.

Pages 20–67 break out each of the six big-game species in this brochure into their own sections. Each section has speciesspecific regulation changes, season dates, how to get more than one license and hunt code tables.

The last few pages, 68–73, provide a GMU map and detailed descriptions of the GMU boundaries and specific land restrictions.

125[™] ANNIVERSARY COVER:

Vintage painting of a bull moose done for the Sept./ Oct. 1978 issue of Colorado Outdoors magazine.

© John P. Boone for CPW



Follow us on social media to see how we're celebrating CPW's 125th Anniversary!



2022 COLORADO BIG GAME HUNTING: PLANNING YOUR HUNT & HUNTING LICENSE DEFINITIONS

HUNTING LICENSE TERMS & DEFINITIONS

LICENSE TYPES

- **Qualifying licenses:** A current-year qualifying license is required in order to apply for any of the big-game draws. *See page 4 for more.*
- Limited licenses: A set (limited) number of licenses are available for specific units and dates for each species, and are issued through an application and draw process.

LIMITED LICENSES INCLUDE:

Public land licenses: Licenses you can get through the draw(s) that are valid on all CPW-owned or leased public lands, private lands and most federal lands in the specific units listed on your license/in this brochure.

Private-land-only licenses: Licenses you can get through the draw(s) that are only valid on private lands in the specific GMUs listed on your license/ in this brochure. **If your license hunt code has a "P" in the second-tolast part, it's valid on private land ONLY. For example: E-F-007-P5-R.** *You MUST get landowner permission before applying for these licenses.*

Leftover limited licenses: Licenses that weren't issued in the primary draw. They become the licenses eligible for the secondary draw, and any remaining licenses after the secondary draw become available as over-thecounter leftover limited licenses (*see "leftover limited licenses" below*).

Ranching for Wildlife (RFW) licenses: Licenses that are available on certain ranch properties for Colorado residents only. See: cpw.state.co.us/rfw

- Season choice licenses: Licenses that let you hunt in any or all of the seasons (archery, muzzleloader and/or rifle and associated methods) in specified units with the correct method of take until your license is filled. These licenses are available for deer and bull or either-sex moose only. *See pages 32 and 61*.
- ◆ Over-the-counter (OTC) licenses: Licenses (unlimited, unlimited add-on bear and leftover limited) that are available without having to go through the draw(s). They do not require buying/having a qualifying license, do not use preference points and may be purchased any time before and during a season. They're available at over 650 sales agents around the state, including CPW offices and state parks, online, or by phone.

OVER-THE-COUNTER LICENSES INCLUDE:

Unlimited licenses: Licenses that are not restricted in quantity by CPW. You may purchase these licenses when over-the-counter licenses go on sale.
"Unlimited" does not mean you can purchase an unlimited number of licenses: See the "List A, B & C" definition at top right.

Add-on bear licenses: If you have an archery or muzzleloader deer or elk license, you can purchase an OTC bear license for the same method take. At least one hunting unit must overlap on both licenses. See e deer and elk hunt tables for available hunts (look for the bear paw symbol!), pages 20 and 35, and "Bear," page 66.

- **Leftover limited licenses:** Licenses that weren't issued in the primary or secondary draws go on the Leftover List. Reissued licenses (*see "reissues," bottom right and page 8*) also go onto the list. These are available for purchase in person, online or at sales agents starting on leftover day.
- Landowner preference program (LPP) vouchers: The LPP encourages private landowners to provide habitat for the benefit of wildlife populations and to relieve hunting pressure on public lands. Deer, elk and pronghorn vouchers are allocated to landowners who meet certain qualifications. Applications are drawn during the primary draw, and successful landowners receive a voucher for each winning hunt code. The voucher is transferred directly to a hunter, who then purchases a license to hunt. See page 7 and cpw.state.co.us/bg/landowner.

BIG GAME DRAWS

- **Primary draw:** The first, main big-game draw of the year for hunters applying for limited hunting licenses.
- **Secondary draw:** This draw replaces the big-game leftover draw from past years and includes deer, elk, pronghorn and bear. Applicants can apply for the secondary draw whether or not they applied for the primary draw. Preference points are not used or awarded in this draw.

LIST A, B & C

List A, B & C: All big-game hunting licenses are either List A, B or C, as indicated in the hunt code tables (*see image at right* ►) or next to most of the OTC maps. The List types exist so that you know if you can get more than one license for the same species:



Sample rifle deer table, page 27

- List A: You can only get ONE List A license = A
- List B: If a hunt is List B, you can get up to TWO licenses: one List A license and one List B license, or two List B licenses = A+B or B+B
- List C: If a hunt is List C, you can get ANY number of List C licenses, as well as one List A license and one List B license, or two List B licenses = A+B+C+C+C, etc. or B+B+C+C+C, etc.

PREFERENCE POINTS

- **Preference points:** Preference points help hunters to be successful in future primary draws because points add up per species until an applicant draws a first-choice license. One preference point is awarded to each applicant who qualifies for and **DOES NOT** draw their first-choice limited license for deer, elk, pronghorn or bear in the primary draw, or who applies using a specific preference-point hunt code that gets them a preference point only as their first choice.
- Weighted preference points: For moose, Rocky Mountain bighorn sheep and mountain goat, applicants with at least three preference points will be awarded a weighted preference point in subsequent draws and will be given weighted preference during the license draw. See page 9 and cpw.state.co.us/weightedpreference for more details.

OTHER DEFINITIONS

- **Carcass tag:** The bottom portion of a hunting license, to be signed, removed and kept with the carcass **ONLY** after harvesting the animal. *See page 16.*
- **CWD:** Chronic wasting disease (CWD) is a fatal neurological disease that attacks the brains of deer, elk and moose, and has been found in several regions in the state. In 2022, CPW will require mandatory submission of CWD test samples for deer from certain hunt codes. *See pages 13 and 20.*
- **Float groups:** When the quota or number of licenses available is assigned to a group of hunt codes, rather than just one, that is considered a float group. If you draw or purchase a hunt code in a float group, you may exchange that hunt code for another hunt in that group for a fee as long as your season hasn't started.
- **GMU:** Huntable areas are broken down into units called "game management units." These units help you decide where you'd like to hunt. *See the GMU map on the inside back cover.*
- **Method of take:** Colorado has hunting seasons based on archery, muzzleloader, and rifle and associated methods. "Associated methods" are shotguns, handguns, muzzleloaders that are a minumum of .40 caliber (.50 caliber for elk and moose), hand-held bows and crossbows. *See table on page* 14 for details on which method you can use to hunt each of the big-game species in this brochure.
- **Refunds:** You can get a refund **OR** have your preference points restored for a big-game license that you draw. You must return the license to CPW at least 30 days before the start of the season for which the license is valid.
- **Reissues:** Most limited licenses that have been returned will be made available to other hunters through a reissue process. Returned limited licenses that took 5 or more preference points to draw will be offered to the next applicant in line, up to 5 applicants. Those that took 4 or fewer preference points to draw will be available to the public on the Leftover List.
- Exchanges: You can exchange a license, as long as the license you want to get is for a hunt code for the same species as the current license and there is quota remaining (except for float groups and some unlimited licenses). In most cases, you can exchange from an OTC license to a limited license of the same species and vice versa. Note that there are no refunds or preference point restorations available on exchanged licenses. The fee to exchange is NEW \$5. Once a season starts, an exchange is no longer available.

LICENSE OPTIONS, AVAILABILITY & DATES

REMEMBER! You may submit one application for each species, per draw, per year. For each draw application, you may fill in up to **4 hunt code choices**.

LICENSE SALES DATES

Colorado offers many different options for obtaining the various types of big-game licenses:

QUALIFYING LICENSES

On sale starting March 1

All applicants must first purchase (online, by phone or in person at sales agents) or hold a qualifying hunting license for the current license year **BEFORE** applying for either the primary or secondary draws. **Draw applications will not be accessible until you purchase your qualifying license.** Licenses must be valid for the current 2022 license year. A 2022 Habitat Stamp will be automatically added when purchasing your qualifying license, if applicable.

Qualifying licenses:

- annual resident and nonresident small game
- annual resident combo small game/fishing
- annual resident senior combo small game/fishing
- ► Annual licenses are valid March 1–March 31 (13 months)
- resident and nonresident spring turkey (on sale March 8)
- resident and nonresident fall turkey (valid for the secondary draw **ONLY**)
- resident veteran lifetime combo small game/fishing
- resident first responder lifetime combo small game/fishing
- annual small-game license for resident senior lifetime fishing license holders

► LIMITED LICENSES: PRIMARY DRAW

Available through the draw process

Applications accepted: March 1-April 5 (8 p.m. MT)

To get limited licenses or preference points, hunters must apply for the primary draw, either online at **cpw.state.co.us** (click "Buy and Apply") or by phone at **1-800-244-5613**, by **April 5, 8 p.m. MT**. These licenses include public-land, private-land-only (PLO) and Ranching for Wildlife (RFW) licenses.

► LIMITED LICENSES: SECONDARY DRAW

Available through the draw process

Applications accepted: June 21–July 5 (8 p.m. MT)

The secondary draw has replaced the leftover draw of previous years. It is open to everyone, whether you applied for the primary draw or not. It includes the remaining limited licenses with quota from the primary draw for deer, elk, pronghorn and bear. To get limited licenses, hunters must apply for the secondary draw, either online at **cpw. state.co.us** (click "Buy and Apply") or by phone at **1-800-244-5613**, by **July 5, 8 p.m. MT**. If you draw a license in the primary draw, you can still apply for the secondary draw, too. You must have a qualifying license in order to apply. The \$7.13 resident and \$9.17 nonresident application fees apply. This draw does **NOT** use preference points, and you cannot apply for them. **Youth ages 12–17 receive priority for all licenses**. Any licenses remaining after the secondary draw (except for Ranching for Wildlife licenses) will be placed on the Leftover List and available for purchase starting Aug. 2 at 9 a.m. MT.

LEFTOVER LIMITED LICENSES: <u>OVER-THE-COUNTER (OTC)</u>

On sale starting August 2 (9 a.m. MT)

Available in person at sales agents (**cpw.state.co.us/license-agents**), by phone at **1-800-**

244-5613 or online at **cpw.state.co.us** (click "Buy and Apply"). The Leftover List will be av**äihbReisslatePhysics** taile hopost the ton intervent of the second state of the second sta

► UNLIMITED LICENSES: <u>OVER-THE-COUNTER (OTC)</u>

On sale starting August 2 (9 a.m. MT)

Available in person at sales agents (cpw.state.co.us/license-agents), by phone at 1-800-244-5613 or online at cpw.state.co.us (click "Buy and Apply"). Available big-game licenses can be purchased after the start of a season by phone, online and in person at sales agents around the state. *Note that add-on bear licenses are unlimited over-the-counter licenses*.

IMPORTANT DATES

LICENSE DRAWS (apply online or by phone)

PRIMARY DRAW: deer, elk, pronghorn, moose & bear

- Qualifying licenses go on sale March 1
- ► Applications accepted March 1–April 5
- ► Application & correction deadline... April 5 (8 p.m. MT)
- ► Draw results posted online May 31–June 3
- ► Payment deadline..... June 17 (midnight MT)
- ► Licenses in the mail June 7–24

SECONDARY DRAW: deer, elk, pronghorn & bear

- ► Qualifying licenses go on sale March 1
- ► Applications accepted June 21–July 5
- ► Application & correction deadline... July 5 (8 p.m. MT)
- ► Draw results posted online July 7
- ► Payment deadline July 21 (midnight MT)
- ► Licenses in the mail July 29

OVER-THE-COUNTER (OTC) LICENSES

- ► Leftover limited licenses go on sale Aug. 2 (9 a.m. MT)
- ► Unlimited OTC licenses go on sale Aug. 2 (9 a.m. MT)
- Available in person at sales agents (cpw.state.co.us/

license-agents), by phone at 1-800-244-5613 or online: cpw.state.co.us (click "Buy and Apply")

NONRESIDENT LICENSE ALLOCATIONS

Nonresident allocations are determined by the average number of preference points a Colorado resident needed to draw a specific license during a 3-year period that ended with the 2009 drawing. (Units with low numbers of available licenses may not have any remaining for nonresidents after resident licenses are drawn.)

CPW is in the process of reassessing resident/nonresident license allocation and offers multiple opportunities for the public to get involved. The timeline for this process is now through the fall of 2022. For more information, read the CPW Big Game Hunting License Distribution FAQ or subscribe to our Hunting eNews for the latest information: cpw.state.co.us

- For elk and deer hunt codes that required six or more points for a Colorado resident to draw, up to 20 percent may go to nonresidents. These hunts are designated in unit tables by a + under the SEX column.
- **2.** For hunt codes that required fewer than six points for a Colorado resident to draw an elk or deer license, up to 35 percent may go to nonresidents.
- **3.** Nonresident allocations may increase if licenses remain after all Colorado resident first choices have been drawn for that hunt code.
- **4.** License allocations do not apply to private-land-only and Ranching for Wildlife licenses.
- **5.** In a group of applications made up of both residents and nonresidents, all nonresidents in the group will count against the nonresident allocation; if all nonresident allocation is gone, the group will not draw.

LICENSE FEES & REQUIREMENTS

APPLICATION DEADLINES — Primary draw: April 5 (8 p.m. MT) = Secondary draw: July 5 (8 p.m. MT)

APPLICATION PROCESSING	FEE
Per species, per draw & nonrefundable	
Resident	. \$7.13
 Nonresident 	. \$9.17

HABITAT STAMP	FEE
= 2022 Habitat Stamp	\$10.59
Required & nonrefundable	
Only one is required per person, ages 18—64, per year buying or applying for a license, unless you	
hold a lifetime Habitat Stamp or disabled lifetime licer	ise.
Lifetime Habitat Stamp	\$318.08

QUALIFYING LICENSES

All applicants, including youth, must purchase a qualifying hunting license to apply for the big game draw(s).

RESIDENT	FEE
= Spring turkey(youth: \$16.58)	\$31.41
= Fall turkey(youth: \$16.58)	\$26.12
(valid for the secondary draw ONLY)	
Annual small game(youth: \$1.31)	\$31.41
 Small game/fishing combo 	\$52.60
Senior small game/ fishing combo (age 65+)	\$31.03
 Annual small-game license for senior lifetime fishing license holders	lders only)
(60% disabled or Purple Heart recipient)	
First responder lifetime combo (permanent occupational disability)	free
NONRESIDENT	

- Spring turkey\$160.67
 Fall turkey\$160.67
 (valid for the secondary draw ONLY)
- Annual small game......\$86.50

All license fees include a **25-cent** search-and-rescue fee and a **\$1.50** fee for the Wildlife Education Fund, if applicable.

PREFERENCE & WEIGHTED POINT FEE

Moose, Rocky Mountain bighorn sheep and mountain goat **only**. *See page 9*.

ACCEPTED FORMS OF PAYMENT

Online and by phone: Visa, Mastercard, Discover credit/debit cards and CPW gift certificates.
 NOTE: If you're applying for the big game draw(s), you must provide a credit card number, CPW gift certificate, or a Visa or Mastercard gift card number to keep on file in your online account to be charged for your license. To use your gift certificate as payment for a license if you draw, you must enter the gift certificate information as the payment on file for your license, not just as the payment for your application, when submitting your application(s).
 CPW offices/parks: In addition to the above: check, money order, traveler's checks and cash.

Sales agents: Any form of payment the agent accepts. CPW gift certificates are *not* valid.

LICENSE TYPE (DRAW, LEFTOVER, OVER-THE-COUNTER)

FEE This is the fee you will be charged if you are successful in drawing your license.

DEER

Resident adult	\$42.01
Resident youth	\$16.32
Nonresident adult/fishing combo*	\$420.23
Nonresident youth/fishing combo*	\$107.43

= ELK

Resident adult	\$57.90
Resident youth	\$16.32
Nonresident bull/fishing combo*	\$700.98
Nonresident either-sex/fishing combo*	\$700.98
Nonresident cow/fishing combo*	\$526.17
Nonresident youth/fishing combo*	\$107.43

PRONGHORN

Resident adult	\$42.01
Resident youth	\$16.32
Nonresident adult/fishing combo*	\$420.23
Nonresident youth/fishing combo*	\$107.43

= MOOSE

Resident	\$319.58
Nonresident/fishing combo*	\$2,343.10

BEAR

Resident	\$40.45
Resident youth	\$15.76
Nonresident adult/fishing combo*	\$103.60
Nonresident youth/ fishing combo*	\$52.43

All license fees include a **25-cent** search-and-rescue fee and a **\$1.50** fee for the Wildlife Education Fund, if applicable.

Resident and nonresident youth: ages 12-17

*Fishing portion of nonresident big game/fishing combo licenses is good through March 31, 2023.

> If you're successful in the draw but don't receive your license in the mail by Aug. 1, please contact us: **303-297-1192**

WHAT YOU NEED TO BUY A LICENSE

PROPER IDENTIFICATION AND:

All hunting license applications for the draws are only available **ONLINE** (go to

cpw.state.co.us and click "Buy and Apply") or BY PHONE at 1-800-244-5613.

- ► **PROOF** of residency for Colorado residents (*page 6*).
- **2 PROOF** of hunter education (*page 6*).
- **3 HABITAT STAMP:** A 2022 or lifetime Habitat Stamp is required prior to buying a license or purchasing a qualifying license to apply for the draw(s) for anyone ages 18–64. One will be automatically added to your purchase, if applicable (*page 6*).
- **4 QUALIFYING LICENSE:** Required **ONLY** for participation in the big-game draws (*page 6*).

NOTE: A Social Security number is required for hunters age 12 and older, per federal law.

LICENSE REQUIREMENTS

- ► You must have a license to hunt. Carry the physical license with you while hunting.
- ➤ You must carry proof of hunter education while in the field, unless it is verified and your license is marked with a "V." To get your hunter education card verified, take your hunter education card to a CPW office or state park.
- ➤ You may hunt only the animal, sex, season, unit(s) and method of take authorized by the license, and you must follow the specific land-use rules. Complete season dates may not be printed on the license because of space constraints. Check the details in this brochure for your specific license.
- ► It is illegal to give false information to obtain a license. It also is illegal to alter a license, or to loan, transfer, sell or give your license to someone else.
- ► If you lose or destroy your license, a duplicate is available for half the price of the original license, not to exceed \$25. You can get a duplicate before the season opens from any sales agent. After the season begins, duplicate licenses are available only at CPW locations.
- ► Licenses expire on the expiration date printed on the license.
- Nonresidents can continue to use their combo fishing license after harvesting a big-game animal, as long as the carcass tag is the only part of the license that has been detached. The rest of the license must remain intact. The fishing license is good through March 31, 2023.

RESIDENCY REQUIREMENTS

- ► The physical residence address you give to buy or apply for a license must be the same as the address given for Colorado state income tax purposes.
- ➤ You terminate your Colorado residency if you apply for, buy or accept a resident hunting, fishing or trapping license issued by another state or foreign country, register to vote outside Colorado or accept a driver's license that shows an address other than in Colorado.
- ► Go online for more information: cpw.state.co.us/proofofresidency

RESIDENCY TYPES

1. STANDARD COLORADO RESIDENT

- **a. Requirements:** You must live in Colorado for at least 6 consecutive months immediately prior to buying or applying for any resident CPW product, have your primary residence in Colorado and have not applied for or purchased a resident license or pass outside of Colorado in the last 6 months.
- **b. Proof:** Current and valid Colorado driver's license/ID with a Colorado address issued 6 or more months prior. If the Colorado driver's license/ID is not 6 months old, you must provide at least two forms of additional residency proof, as outlined in "Additional Residency Proofs" below.

2. STUDENT: ATTENDING SCHOOL FULL-TIME IN COLORADO

- **a. Requirements:** You must be attending school full time at an accredited Colorado school starting at least 6 months prior to buying or applying for any resident CPW product.
- **b. Proof:** Student ID, name of institution, date you became a full-time student, school transcript showing full-time status.

3. STUDENT: ATTENDING SCHOOL FULL-TIME OUTSIDE OF COLORADO

- **a. Requirements:** You must meet Colorado residency requirements and be attending an accredited school outside of Colorado, paying nonresident tuition.
- **b. Proof:** Student ID, name of institution, date you became a full-time student, proof of out-of-state tuition payment.

4. MILITARY: STATIONED IN COLORADO

- **a. Requirements:** You must be active-duty military stationed in Colorado (including your spouse/dependents). Residency begins the date the orders begin.
- b. Proof: Military ID and orders.

5. MILITARY: COLORADO HOME OF RECORD

a. Requirements: You must be active-duty military stationed outside of Colorado, but with Colorado as your home of record, paying income tax as a Colorado resident (including your spouse/dependents).

b. Proof: Military ID and orders.

6. YOUTH

Children under the age of 18 have the same residency status as their parent, legal guardian or person with whom they live the majority of the time per court order.

OTHER RESIDENCY INFORMATION

1. ADDITIONAL RESIDENCY PROOFS

If you otherwise meet residency requirements but your Colorado driver's license or ID was issued or renewed less than 6 months ago, or you have a CPW-approved religious exemption to photo identification on your record, you must provide at least two additional proofs of residency showing 6 consecutive months of Colorado residency immediately prior to buying or applying for a license.

Those proofs include: income sources (pay stubs), utility bills, state income tax documents (as a full-time resident), lease agreements/rent receipts, motor vehicle registration, voter registration.

2. MULTIPLE HOMES

6

If you have a home in Colorado and another location, call 303-297-1192 to make sure you comply with Colorado residency requirements before obtaining a CPW license or state park pass.

2 HUNTER EDUCATION

HUNTER EDUCATION (SAFETY) REQUIREMENTS

- **1.** Anyone born on or after January 1, 1949, is required to have a hunter education card to hunt in Colorado.
- **2.** A hunter education card is required to apply for or buy a hunting license.
- 3. Your hunter education card must be carried while hunting, unless it is verified and your license is marked with a "V." To get your hunter education card verified, take your hunter education card to a CPW office or state park.



4. CPW honors hunter education cards from other states, provinces and countries.

HUNTER EDUCATION EXEMPTIONS

- Individuals over age 50 or active duty U.S. military and veterans can obtain a hunter education certificate by testing out of hunter education: cpw.state.co.us/HunterEdTestOut
- An apprentice certificate can be obtained for hunters who are at least 10 years old (age 12 for big game) and who must be accompanied by a mentor in the field. This hunter education waiver can be obtained twice in a lifetime: cpw.state.co.us/ apprenticecertificate
- ► For more information, go to: cpw.state.co.us/HunterEd

3 HABITAT STAMPS

A Habitat Stamp is **REQUIRED** for hunters and costs \$10.59; only one is required per person, per year for anyone ages 18–64. Habitat Stamps are now valid March 1–March 31 of the following year (13 months).



- ► A lifetime stamp is also available for \$318.08.
- One 2022 Habitat Stamp will automatically be added to your first hunting or fishing license purchase of each license year, if applicable, including qualifying licenses. Habitat Stamps are nonrefundable, even if you are unsuccessful in the draw.
- Anyone who is approved in the Columbine, Blue Spruce, Independence and/or Big Game Mobility programs is exempt from the Habitat Stamp requirement. See cpw.state.co.us/ accessibility
- ► For more information, go to: cpw.state.co.us/habitatstamp

4 QUALIFYING LICENSES

A current-year qualifying license is required in order to apply for the big-game draw(s). Hunters who wish to purchase a leftover limited or over-the-counter license do not need to have a qualifying license.

Qualifying licenses:

- annual resident and nonresident small game
- annual resident combo small game/fishing
- annual resident senior combo small game/fishing
- resident and nonresident spring turkey
- resident and nonresident fall turkey (valid for the secondary draw ONLY)
- resident veteran lifetime combo small game/fishing
- resident first responder lifetime combo small game/fishing
- annual small-game license for resident senior lifetime fishing license holders

OTHER LICENSE OPTIONS

LANDOWNER PREFERENCE PROGRAM (LPP)

FOR LANDOWNERS:

- **1.** Deer, elk and pronghorn licenses (*in units that are totally limited for all rifle licenses*) are allocated to deeded landowners who own at least 160 contiguous acres of private agricultural land. Further qualifications apply: **cpw.state.co.us/bg/landowner**
- **2.** Landowner preference quotas are:
 - ► **GMUs WEST OF I-25:** 10 percent of the quota of public licenses may be issued as a voucher valid for a specific hunt code. An additional 10 percent of the public quota may be issued as a private-land-only voucher.
 - ► **GMUs EAST OF I-25:** 15 percent of the quota of public licenses may be issued as a voucher valid for a specific hunt code. An additional 10 percent of the public quota may be issued as a private-land-only voucher and may only be transferred to a youth or an immediate family member.
- **3.** LPP applications are drawn just before CPW's public limited drawing. Successful landowners receive a voucher for each winning hunt code. Landowners will be notified at the same time as public applicants.
- **4.** The deadline to register for 2022 has passed. Registrations for 2023 may be submitted through Dec. 1, 2022, at the web address listed above. Registrations are valid for up to five years.

FOR HUNTERS:

- The landowner or designated land manager must transfer the voucher directly to the hunter. A voucher that has been transferred by any person who is not the landowner or designated land manager is void. A voucher that is brokered for another person is void. A hunting license obtained for use with a void voucher is also void. No person shall broker a voucher on behalf of any landowner or person, or use or possess any brokered voucher.
- **2.** Landowner vouchers may be transferred one time only. The transfer of the voucher occurs when the hunter's name is written on the voucher, or the landowner or designated land manager hands (or mails) the voucher to the hunter.
- **3.** If a hunter cannot use a voucher, the voucher becomes **VOID**. The voucher **CANNOT** be reprinted or transferred to another hunter, even if the voucher has not been redeemed for a license.
- **4.** Annual bag limits still apply. Be sure you can legally have the license before acquiring a landowner voucher. List A, B or C is printed on the voucher. *See pages 20, 36 and 53 for details.*
- 5. The transfer of a voucher by a landowner or designated land manager must include permission to access and hunt all of the registered land for which the voucher was awarded, and for the entire season for which the voucher was awarded, without discrimination among hunters entering the land. Restrictions are not allowed, except for manner of access (*i.e. foot, horseback, vehicle*) reasonably necessary to prevent damage to land.
- **6.** The hunter must take the voucher in person to a sales agent or CPW location to be redeemed for a proper and valid license **PRIOR** to hunting. The appropriate license fees are paid at that time.
- 7. A list of landowners is NOT available from Colorado Parks and Wildlife.

HUNTERS WITH DISABILITIES

CPW offers several programs for hunters and anglers with disabilities. Go to cpw.state. co.us/accessibility for more information on each program and how to apply. These programs require advance legal paperwork submissions: Please apply AT LEAST 30 DAYS prior to when you wish to use the permit or license. Due to volume, applications cannot be expedited.

HUNTERS WITH DISABILITIES

Accommodation permits are available to hunters with disabilities. Hunters must have a temporary or permanent disability that significantly impairs **major daily life functions** and the ability to hunt.

HUNTERS WITH MOBILITY IMPAIRMENTS

Some doe deer, cow elk and doe pronghorn licenses are offered to hunters with mobility impairments. Hunters must have a mobility impairment result-

AUCTION & RAFFLE LICENSES: WIN THE HUNT OF A LIFETIME!

Special auction and raffle licenses are available for deer, elk, pronghorn, moose, Rocky Mountain bighorn sheep and mountain goat. A total of 18 auction and raffle licenses allows one to hunt during extended seasons in any unit open to hunting a certain species. These licenses are offered by participating wildlife conservation organizations that return at least 75 percent of the proceeds to CPW for research, management and education. For information on purchasing raffle tickets for licenses or participating in auctions, visit any of the following websites or go here: cpw.state.co.us/bg/auction

ROCKY MOUNTAIN BIGHORN SHEEP

► Rocky Mountain Bighorn Society: **bighornsheep.org** — Auction and Raffle

MOUNTAIN GOAT

- ► Rocky Mountain Goat Alliance: **gotalliance.org** Auction
- ► Rocky Mountain Bighorn Society: **bighornsheep.org** Raffle

DEER

- ► The Mule Deer Foundation: **muledeer.org** Auction
- ► Colorado Mule Deer Association: **coloradomuledeer.org** Auction
- ► Muley Fanatic Foundation: muleyfanatic.com Raffle
- ► Safari Club International, Colorado Chapter: scicolorado.org Raffle

ELK

- ► Rocky Mountain Elk Foundation: **rmef.org** Auction
- ► The Mule Deer Foundation: **muledeer.org** Auction
- ► Colorado Wildlife Federation: **coloradowildlife.org** *Raffle*
- ► Safari Club International, Colorado Chapter: **scicolorado.org** *Raffle*
- PRONGHORN
- ► Muley Fanatic Foundation: muleyfanatic.com Auction
- ► The Mule Deer Foundation: **muledeer.org** Auction
- ► Rocky Mountain Bighorn Society: **bighornsheep.org** *Raffle*
- ► Safari Club International, Colorado Chapter: **scicolorado.org** *Raffle*

MOOSE

- ► Ducks Unlimited, Inc. Colorado: **ducks.org/colorado** Auction
- ► Safari Club International, Colorado Chapter: scicolorado.org Raffle



Raffle winner Loren Dellinger with his bull moose. "Hunt of a lifetime. Thank you, CPW!" © Loren Dellinger

ing from permanent medical conditions, making it physically impossible to hunt without someone else's help.

RESIDENT FIRST RESPONDER LIFETIME COMBO LICENSE

Colorado resident first responders who have proof of a permanent occupational disability can qualify for the First Responder program to obtain a lifetime combo small game/fishing license.

RESIDENT DISABLED VETERAN LIFETIME COMBO LICENSE

Military veterans who have a service-connected disability (with an overall combined rating of 60% or more by the Dept. of Veteran's Affairs) and are residents of Colorado can obtain a lifetime combo small game/fishing license.

APPLICATIONS & PREFERENCE POINTS For any account issues, please contact us at: 303-297-1192 (M-F, 8 a.m. - 5 p.m. MT) or 1-800-244-5613 (24/7)

APPLICATION DEADLINES

PRIMARY DRAW: April 5 (8 p.m. MT)

SECONDARY DRAW: July 5 (8 p.m. MT)

Application corrections must also be made by this date.

NOTE: You can check the status of your application(s) in your online CPW account throughout the application, draw and payment process: **cpwshop.com**

DRAW RESULTS: POSTED TO YOUR CPW ACCOUNT

PRIMARY DRAW: May 31–June 3

SECONDARY DRAW: July 7

Make sure your credit card and contact information is current both before and after the draws. CPW charges awarded license payments automatically and sends courtesy email confirmations that you do not want to miss.

NEW Once the primary draw is complete, CPW will send emails to customers who are successful in the draw and provide them with a short period when they can decide to surrender their license if they no longer want it, receiving preference point restoration to a pre-draw level, a refund of the license fee and removal of the license from the customer's account. The deadline for this surrender period is Mon., June 6, at 11:59 p.m. MT.

PAYMENT DEADLINES

PRIMARY DRAW: June 17 (midnight MT)

SECONDARY DRAW: July 21 (midnight MT)

THE PAYMENT DEADLINES ARE FINAL. If we're unable to charge the credit card on file in your account by the payment deadline, your license will be forfeited, and you will lose both the license and any preference points you used to draw it.

It is the customer's responsibility to know the payment deadlines and verify that their awarded licenses have been paid for prior to the payment deadlines.

All big-game license applications for the draw(s) are only available **ONLINE** (go to **cpw.state.co.us** and click "Buy & Apply") or **BY PHONE** (1-800-244-5613). Go online to find everything you need for detailed account, application and payment infor-

mation: cpw.state.co.us/bg/planyourhunt

- ► How to set up an online account: Be sure to LOOK UP your account first!
- How to access your existing online account
- How to apply for the big game draw(s)
- How to apply for group hunts
- How to clear a failed payment
- And more!



REFUNDS

- **1.** Application fees, the \$10.59 Habitat Stamp fee, qualifying licenses and preference point fees are nonrefundable.
- **2.** If you drew a license you would like to return, payment for the license is still required first. You can then return it for a refund **OR** preference point restoration. You must relinquish your license **AND** carcass tag at least 30 days before opening day of the season for which the license is valid.
 - ► License must be accompanied by a completed request form obtained at a CPW location or our website. Most refunds are subject to a \$15 processing fee. Preference points are reinstated to a pre-draw level. You do **NOT** receive an additional preference point for 2022.
 - ▶ Refund requests must be postmarked at least **30 DAYS** before opening day of the season for which the license is valid and mailed to CPW, attn: Refund Office, 6060 Broadway, Denver, CO 80216. A license cannot be recovered once it has been returned along with a refund or preference point restoration request form to CPW.
- **3.** Once there are fewer than 30 days until the season starts, refunds or preference point restorations are limited to extreme medical circumstances involving the license holder or a license holder's immediate family member, death of the license holder or death of the license holder's immediate family member, members of the U.S. military whose service prevented them from requesting a refund or reinstatement on time, or jury duty which overlaps with the season dates on the license.
 - ► These requests must be accompanied by evidence that precluded the license holder from being able to make their request 30 days or more from season start.
 - Customers with an extreme medical circumstance will need to fill out the new Extreme Medical Exception request form. Find instructions online: cpw.state.co.us/refunds

REISSUES

The Reissue Preview List will be posted online every Tues. at 11 a.m. MT, and those hunt codes will be available for purchase every Wed. starting at 11 a.m. MT.

- ► Beginning AUG. 9, the Reissue Preview List will be published on the website every TUES. at 11 A.M. MT. Find the Reissue Preview List here: cpw.state.co.us/refunds#reissue
- ► Hunt codes that were on the Reissue Preview List become available for purchase each **WED. starting at 11 A.M. MT.**
- ► All hunt codes will be released 11 a.m.-1 p.m. MT on Wed. of every week, starting the week after leftover licenses go on sale. *No new hunt codes will be added to the list after 1 p.m. MT each Wed.*
- ► The Reissue Preview List will be cleared after sales begin on Wed. through the Leftover List and will repopulate the following Tues.
- ► Go online for more details: **cpw.state.co.us/refunds#reissue**

EXCHANGES

- 1. All license exchanges will be charged a fee of NEW \$5.
- **2.** No refunds or preference point restorations are available on exchanged licenses.
- **3.** Exchanges can be completed at a CPW office or park up until the day before the season starts on the original license. Once a season starts, an exchange is no longer available.
- **4.** Licenses may only be exchanged for a hunt code for the same species as the current license.
- **5.** Exchanges cannot be completed until leftover limited licenses and OTC licenses go on sale, Aug. 2 at 9 a.m. MT.

PREFERENCE POINTS

1. ONE PREFERENCE POINT IS AWARDED PER SPECIES APPLIED FOR to hunters who apply properly and are unsuccessful in drawing a license for a first-choice hunt code in the primary draw for biggame species in this brochure. You may apply for a preference point as your first-choice hunt code (*see below*).

Preference points are only used during the primary draw, they do not apply for the secondary draw.

- **2. YOUTH AGES 12–17** can apply for a point. Youth age 11 can also apply for a point, provided they turn 12 in 2022.
- **3. PREFERENCE POINT HUNT CODE:** You can gain a preference point as a first choice on your application to use another year; specific preference-point hunt codes are listed at the beginning of each species section in this brochure. You can also choose other hunt codes as your second, third or fourth choices. Do not submit a separate application for preference points, or both applications will be disqualified.
- **4. IF YOU ARE ISSUED A FIRST-CHOICE LICENSE,** all accumulated preference points for that species become void and return to zero.
- **5. POINTS ACCUMULATE** until you draw a first-choice license. If an applicant fails to apply for a species or has not purchased a license for that same species during any given 10-year period, all accumulated preference points for that species become void.
- **6. PRIORITY** goes to those with the most points, except when the license quota or nonresident cap would be exceeded, and except for the hybrid draw. *See page 19 for hybrid draw information and hunt codes.*
- 7. GROUP APPLICATION priority is based on the member with the fewest points. See "Apply as a Group for Hunts" at: cpw.state.co.us/ applyforgrouphunts
- **8. SECOND-, THIRD-, FOURTH-CHOICE,** over-the-counter, leftover limited licenses and the secondary draw don't use or generate points.
- **9. PREFERENCE POINT FEE:** The preference point fee does not apply to deer, elk, pronghorn or bear. See right for details on the preference point fee for moose, Rocky Mtn. bighorn sheep and mountain goat.
- **10. CURRENT PREFERENCE POINT LEVELS** will be listed in your CPW account: Go to **cpw.state.co.us** and click "Buy and Apply."
- **11. PREFERENCE POINTS ARE NOT TRANSFERABLE BETWEEN HUNTERS.** Points are awarded for specific species, not for hunt codes, sex, unit(s), season(s) or method of take.
- **12. ACTIVE DUTY U.S. MILITARY** stationed in Colorado or who claim Colorado as their home of residence and are deployed outside the U.S. are eligible, when they return home, to apply for preference points for any primary draws they missed while deployed. Applications will be available at the end of July.

See the draw application and preference point flowchart online: cpw.state.co.us/qualifyinglicenses

PREFERENCE POINT FEE

- Moose, Rocky Mountain bighorn sheep and mountain goat have a preference and weighted preference point fee. If you apply for a preference point hunt code as your first choice or are unsuccessful in drawing your first choice hunt, you'll be charged a \$50 resident or \$100 nonresident preference point fee. The fee is waived for youth and resident lifetime license holders. Residents who are in the military on active duty outside of Colorado can request a preference point fee refund.
- ► You'll have the option to **OPT OUT** of paying the preference point fee while filling out your draw application(s), and therefore will not be charged the fee and will **NOT** acquire a preference or weighted point for 2022. This includes if you apply for a preference point hunt code as your first choice.
- ► If you apply for a point only, your credit card on file will be charged after the draw. The application fee, \$10.59 Habitat Stamp and qualifying license are nonrefundable. If your card can't be charged, we will email you. If you don't pay by the payment deadline (JUNE 17), you will forfeit your preference point for 2022.

WEIGHTED PREFERENCE POINTS

- 1. There are three species of big-game animals that use the weighted preference point system to award licenses in Colorado: moose, Rocky Mountain bighorn sheep and mountain goat.
- **2.** Weighted preference increases your probability of drawing and applies to both male and female licenses.
- **3.** Hunters can only accumulate up to three points for moose, Rocky Mountain bighorn sheep and mountain goat. If you have three preference points and you fail to draw a first-choice license, you will receive weighted preference.
- **4.** Weighted preference is calculated by converting your application number into a different, random application number, then dividing that new application number by the number of weighted points you have, plus one. Individuals with three preference points and no weighted preference will have their application number divided by one.
- **5.** This generates a new application number. Applications are sorted by this new number from lowest to highest, and low numbers for each hunt code are awarded licenses.

NOTE: The preference point fee for moose, Rocky Mountain bighorn sheep and mountain goat applies to preference points **AND** weighted preference points. Go to **cpw.state.co.us/weightedpreference** for more details.

GET THE LEAD OUT



Go to CDPHE.COLORADO.GOV/LEAD-HEALTH and click "For the public" to see the Lead in Harvested Wild Game factsheet.

From the field to the table, ensuring your next harvest is safe for your family is important. Switching from lead bullets may be an option that's right for you. Science tells us that ingesting lead can cause potential health problems over time. Risks are low for most people; however, you can also:

- 1. Use lead-free shot or bullets.
- Choose a firearm with lower-velocity bullets, so the bullet fragments don't scatter as far into the wound. Liberally trim and discard meat damaged by the bullet when you process an animal.
- 3. Clean your meat grinder between each animal. Lead is soft and can go through your grinder, contaminating an entire batch of ground meat. If you don't grind the meat yourself, speak with your commercial processor about their equipment cleaning process between animals.
- 4. Avoid eating game meat from animals harvested with lead bullets if you are pregnant. Children younger than 6 should also avoid it.

Colorado Department of Public Health & Environment and Colorado Parks and Wildlife

HOW TO READ HUNT CODES

HUNT CODES CONTAIN A LOT OF INFORMATION

Learning how to read hunt codes can ensure that you apply for the right hunt in the limited license draw(s) each year. **Hunt codes are an 8-character code used to designate species, sex, GMU, season and method of take:**

RIFLE — LIMITED L	ICENSES	
UNIT VALID GMUs DATES 14, 16, 161 Mt. Zirkel Wildemess Dept. 10–18 Early D-M-014-E1-R	For example, th D-M-014-E1-F D = deer M = male 014 = unit numb E1 = early seaso R = rifle A deer hunt, for	per 14
1 FIRST CHARACTER de	signates the species:	D = deer E = elk A = pronghorn M = moose B = bear
2 SECOND CHARACTER de	signates the sex of the animal:	M = male F = female E = either sex
me If n	signate the game manage- ent unit (GMU): nore than one unit is valid, only lowest unit number will appear.	001 = unit 1 201 = unit 201 etc.
4 FOURTH CHARACTERS inc NOTE: Be aware that the z the hunt units and the lette the season section look sim	er "O" in	O1 = first season O2 = second season etc. P = private-land-only hunts (followed by the season number: P1, P2, P3, P4, P5) E1 = early season L1 = late season K2, K3 = youth-only W or J = Ranching for Wildlife
5 FIFTH CHARACTER det "Associated methods" are shotgu muzzleloaders that are a minum caliber (.50 caliber for elk and me held bows and crossbows.	um of .40	 A = archery M = muzzleloader R = rifle and associated methods X = season choice

OTHER HUNT CODE TABLE SYMBOLS

10

- **1. A SQUARE BULLET ()** in the **UNIT** column indicates there is a special note about that unit, displayed below the hunt code information.
- **2.** A PLUS (+) in the SEX column indicates hunt codes for which an average of at least six preference points are needed for a resident to draw that license. This is only an average and does not guarantee a license will be drawn.
 These calculations are based on a 3-year period ending with the 2009 drawing.

HOW TO READ HUNT CODE TABLES

HUNT TABLES SHOW THE LIMITED LICENSES AVAILABLE

These are available through the primary or secondary draws. *Hunt tables for bear on pages 66–67 contain hunt codes for over-thecounter licenses. These are not available through the draw.*

RIF	RIFLE — LIMITED LICENSES						
2	3	4	5	6	7		
UNIT	GMUs	DATES	SEX	HUNT CODE	LIST		
	14, 16, 161 Mt. Zirkel Wilderness	Sept. 10–18 <i>Early</i>	Buck	D-M-014-E1-R	A		
	4, 14, 214, 441	Oct. 29–Nov. 6	Buck	D-M-004-O2-R	A		
			Doe	D-F-004-O2-R	A		
		Nov. 12–18	Buck	D-M-004-O3-R	A		
14			Doe	D-F-004-O3-R	Α		
		Nov. 23–27	Buck	D-M-004-O4-R	Α		
	3, 4, 5, 14, 214, 301,	Oct. 29-Nov. 6	Either	D-E-003-P2-R	A		

Sample rifle deer table, page 27

- **1. THE TITLE** above each table indicates the method of take for the hunt codes within that table. Start here to find the method of take you wish to use.
- 2. THE UNIT COLUMN is where you'll look next to locate the game management unit (GMU) you wish to hunt. Please read the unit tables carefully. Some licenses are valid in one unit only, while others are valid in multiple units. This column also indicates which hunts offer add-on bear licenses in the over-the-counter deer and elk archery and muzzleloader tables: Look for the bear paw symbol!
- **3. THE VALID GMUS COLUMN** will display information for each hunt and whether it is private land or has other restrictions. *If a hunt is labeled as private land, you must get permission from a landowner in that unit before you hunt.*
 - ► If the hunt code for a certain unit is also valid in additional units, the **VALID GMUs** column will list all the game management units (GMUs) where you can hunt with that same license.
 - ► If a unit has the same hunt details and hunt codes as another unit, the chart will read "SEE UNIT ____." Look up the unit referred to for the correct hunt codes for your hunt.
- 4. THE DATES COLUMN lists the applicable season/hunt dates when the license is valid. Each unit may have multiple hunt dates, so please read carefully.
- **5. THE SEX COLUMN** indicates which sex of animal can be hunted for that specific hunt code. Read the information carefully because the sex of an animal that is huntable in a unit may have changed from previous years.
- **6. THE HUNT CODE COLUMN** displays the code you will use to apply for the license you want. There are many possible hunt codes associated with each unit, and they may have changed since the last time you hunted, so please read carefully. *See section at left on how to read hunt codes.*
- **7. THE LIST COLUMN** displays what type of license you are buying. There are opportunities to purchase more than one license during the year, as long as the licenses meet the requirements of being List A, B or C.

For details, see the "List A, B & C: Get More Than One License" charts under the big-game species you'd like to hunt in the following brochure pages. When applying in the draw, **D0 N0T** include the list letter on the application.

NOTE: You may submit one application for each species, per draw, per year. For each application, you may fill in up to 4 hunt code choices.

GENERAL INFORMATION BIG-GAME SPECIES IDENTIFICATION

ID FIRST, TRIGGER FINGER SECOND.

Take as much time as necessary to identify an animal before you shoot. Use your binoculars, not your rifle scope, to make a positive ID on an animal. Then put your finger on the trigger.



STUDY THE BODY.

There are telltale ways to tell different animals apart. Don't just look at an animal's antlers, study the entire head and body of an animal before you shoot. This will help distinguish elk from moose and mule deer from whitetails.

WATCH FOR BABIES.

When hunting elk or moose, be careful not to mistake a moose calf for a cow elk. Young moose have a reddish coat, similar to an elk. Also, it is illegal to kill a bear that has cubs with it. Bear cubs younger than a year old cannot be harvested.

FIELD INFORMATION & REFERENCE: TOOLS, TIPS & RESOURCES FOR HUNTING COLORADO

MAKE A MISTAKE?

Accidents happen. If you've shot the wrong species of animal in the field, don't panic. Field dress the animal, then call the local district wildlife manager or the CPW office nearest to you, listed at the front of this brochure. Admitting a mistake is a hunter's most responsible plan of action.

Check out the "Colorado's Big-Game Species" video! See how to identify our 10 big-game species: vimeo.com/478718115

ATTENTION! Moose can be found in the same habitat as elk in Colorado. Elk hunters must know the difference between the two species to avoid accidentally killing a moose.

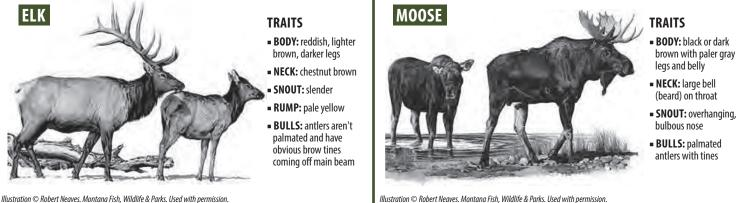



Illustration © Robert Neaves. Montana Fish, Wildlife & Parks. Used with permission

ATTENTION! It is quite common to find both mule deer and white-tailed deer in the same areas, especially on the Eastern Plains. Since both types of deer have the same general body shape and size, hunters can look for a few key differences to make a positive identification. The primary telltale characteristic a hunter should look for is the tail.



TRAITS

- TAIL: rope-like tail with black tip
- ANTLERS: fork and then fork again, usually very evenly, on older males
- EARS: large in proportion to head on both bucks and does
- GAIT: stiff-legged bounce, tail held down
- RANGE: statewide: in mountain shrubs, foothills, communities

WHITE-TAILED DEER



Illustration © Robert Neaves. Montana Fish, Wildlife & Parks. Used with permission.

- BULLS: palmated antlers with tines

- TAIL: broad and brown with white fringe; all white when tail is up
- ANTLERS: consist of one main beam with three to five tines pointing upward

TRAITS

- EARS: smaller in proportion to head
- GAIT: move with a graceful lope, flag-like tail often held up
- RANGE: common on Eastern Plains: in streamside woodland areas; cropland along rivers



PRONGHORN

© Wayne D. Lewis, CPW

- **BUCK TRAITS**
- HORNS: Prominent, with prong or point between the base and tip
- FACE: Black cheek patch

DOE TRAITS

- HORNS: May have horns less than 5 inches
- FACE: No black cheek patch
- FAWNS of either sex are considered does

BEAR © Wayne D. Lewis, CPW

TRAITS

- COAT: Adults have long, thick hair; yearlings may have thin, bleached-looking hair
- EARS: Small ears and a large head usually indicates a large bear
- FACE: Narrow face and long noses are a trait of young bears that are not yet adults

ADDITIONAL OPPORTUNITIES

HUNTING RESERVATION SYSTEM (HRS) FOR BIG GAME

Hunters must make big-game hunting reservations for all properties that require them, either online or through the reservation phone number: 1-800-244-5613. Reservations are available starting at 9 a.m. Go online to learn more and find properties that require reservations: **cpw.state.co.us/bghuntingreservations**

BIG GAME WALK-IN ACCESS PROGRAM

The Big Game Walk-In Access Program offers big-game hunting on many properties across eastern Colorado. There will be overlap in small-game and big-game seasons, and properties will be signed with WIA boundary signs.

In 2022 these properties are open for big-game hunting to properly licensed hunters during established big-game seasons from Sept. 1–Dec. 31 and to small-game hunting from Sept. 1–Feb. 28, 2023. Big-game hunters must possess a valid pronghorn, deer or elk license valid for the unit in which the Walk-In Access property lies. All normal WIA regulations apply. All big-game hunting regulations apply. Go to: **cpw.state.co.us/wia**

FISHERS PEAK STATE PARK HUNTING OPPORTUNITIES

Up to 7 hunters will have the opportunity to hunt deer, elk or bear, and one hunter for mountain lion, on Fishers Peak, near Trinidad, in 2022. Access is by permit only, issued by drawing. Information about how to apply for these opportunities will be posted online by mid-June. For more details, go to: cpw.state.co.us/fisherspeak

SHED ANTLER COLLECTION CLOSURE

- ► WEST OF I-25, PUBLIC LANDS: Collection and possession of antlers or horns on public lands west I-25 from Jan 1-April 30, is prohibited. The public lands west of I-25 are open to collection and possession of shed antlers or horns May 1-Dec. 31 ONLY, except in GMUs 54, 55, 66, 67 and 551, where collecting antlers or horns is further restricted May 1-May 15 between legal sunset and 10 a.m.
- ▶ WEST OF I-25, PRIVATE LANDS: On private lands west of I-25, any person may, with lawful access, collect shed antlers or horns at any time.
- ► EAST OF I-25, PUBLIC AND PRIVATE LANDS: On any lands east of I-25, any person may, with lawful access, collect shed antlers or horns at any time.

NOTE: Public land management agencies may have additional restrictions on use of public lands and removal of shed antlers. Refer to land manager restrictions prior to shed hunting.

RANCHING FOR WILDLIFE (RFW)

Public Ranching for Wildlife licenses are available only to Colorado residents by draw. Licenses are valid only for the season and ranch specified. RFW landowners must provide free access to hunters who draw a public license for their ranch. By applying for a RFW license, hunters allow CPW to provide applicant information to the ranch. Hunting rules differ for each ranch. Read ranch rules before applying: **cpw.state.co.us/rfw**

OUTREACH LICENSES: YOUTH & NOVICE ADULTS

Outreach licenses for youth ages 12–17 are offered to qualified organizations that teach youth participants about hunting techniques, hunting ethics and wildlife management. Outreach licenses for novice adults are offered to qualified organizations sponsoring educational, novice adult or youth hunting activities.

Outreach licenses for youth are offered on a first-come, first-served basis on private land for youth hunters ages 12–17. Organizations and youth hunters can learn more at **cpw.state.co.us/hunteroutreach**.

Outreach licenses for novice adults are offered on a first-come, first-served basis on private land for novice adult hunters who are 18 and older, and who have never purchased a big-game license, have not purchased a big-game license in the last 5 years, or who have only purchased a big-game license in the previous year. Organizations and novice adult hunters can learn more at: cpw.state.co.us/hunteroutreach

DREAM HUNT LICENSES

Deer, elk, pronghorn, mountain lion and bear licenses are available to hunters ages 12–21 with a terminal illness or life-threatening disease or injury.

Requested dates for hunting events must occur between Aug. 15 and Jan. 31 each year. Licenses are now offered in those units with at least one hunt code that requires 10 or more resident preference points to draw (excluding Ranching for Wildlife).

Before a license is issued, hunters must obtain written permission from the landowner to hunt on private land. Sponsoring organizations must request licenses in writing and document the life-threatening or terminal condition, hunting experience, logistical considerations, hunt location and dates. Submit requests to CPW, Hunter Outreach Coordinator, 6060 Broadway, Denver, CO 80216.

to CF

LEGAL BIG-GAME HUNTING HOURS

Legal hunting hours for big game are one-half hour before sunrise to one-half hour after sunset, unless specifically restricted. Go to **cpw.state.co.us/hunting resources** for a link to current sunrise/sunset tables and more information.

GUIDES & OUTFITTERS

Guides and outfitters must be registered, bonded and insured in Colorado. They also need permits to operate on public land and must register with the Office of Outfitter Registration, 1560 Broadway, Suite 1340, Denver, CO 80202; 303-894-7778; or **dpo.colorado.gov/outfitters**.

Legal, legitimate outfitters operate around the state and can provide invaluable resources for your hunting trip. Verify an outfitter's registration by contacting the above office or the Colorado Outfitters Association online: **coloradooutfitters.org**

KNOW BEFORE YOU GO!

► HUNTER ORANGE & PINK

Hunters must wear at least 500 square inches of solid fluorescent orange or pink material and a fluorescent orange or pink hat, visible from all angles, while hunting deer, elk, pronghorn, moose or bear with any firearm license. Archery deer, elk, moose and bear hunters are encouraged, though not required, to wear hunter orange or pink during the overlapping archery and muzzleloader seasons to help address safety concerns. See page 15 for more details.

► CARCASS TAGS

Be sure to sign and detach your carcass tag from your hunting license directly **AFTER** you harvest your animal, and make sure you attach it to your take properly. *See page 16 for all the information you need on carcass tags.*

► OFF-HIGHWAY VEHICLES (OHVs)

All off-highway vehicles operated in Colorado on public lands or traveling on an OHV-designated route must have a valid Colorado OHV registration or a Colorado OHV permit (except on private property).



Registrations/permits are \$25.25, valid April 1–March 31. OHV permits (*applicable for nonresidents and street-legal/plated vehicles*) are available online at **cpw.state.co.us/bg/ohvpermit**, at CPW locations and sales agents. Questions, call 303-297-1192. Renewal registrations are available online and at CPW locations. New registrations and transfers must be done in person or by mail. Visit **cpw.state.co.us** for details.

Contact each public land management agency for their current motor vehicle-use rules, regulations, agency maps and game retrieval specifications and hours. Most areas do not allow off-trail game retrieval with any motorized vehicle. If you witness or observe a violation of OHV misuse on public lands, please report it to any law enforcement officer in that area.

► MARK YOUR HARVEST SITE WITH YOUR GPS



Hunters who have GPS units are encouraged to mark the location of their harvest in the field. **This is especially important for hunters who harvest a moose or bear, as these species require mandatory inspections**. *See pages 58 (moose), 63 (bear) and page 13.* During mandatory inspections, hunters will be asked to give a location of their harvest. Having GPS coordinates makes reporting simple and precise. Use your GPS to set a waypoint where you harvest an animal, and save the UTM or longitude and latitude coordinates. Bring that information to record on the check report form during harvest inspections.

► HUNTERS USING HORSES

If you are bringing a horse into Colorado from out of state, you must contact a veterinarian to get a Certificate of Health Inspection no more than 30 days before. Horses need a Coggins blood test for equine infectious anemia within a year before coming to Colorado. Call the Colorado State Veterinarian's office, 303-869-9130. Residents: Horses may require brand inspection before transportation. Call the brand inspector: 303-869-9160

► EAR TAGS, RADIO COLLARS

If you shoot a big-game animal with a collar or ear tag, report the number, color, harvest location and date to CPW, and return the radio collars.

HOW TO HELP OUT CPW

HUNTER SURVEYS HELP ASSESS HARVEST

CPW conducts big-game harvest surveys each year to estimate harvest, hunter numbers and recreation days. Deer, elk and pronghorn hunters may receive a phone call or email, asking to take part in a survey. This includes questions such as: where you hunted, if you harvested an animal and if you saw overcrowding from other hunters.

Only randomly selected hunters can participate. Participation is not required, but responding (even if you didn't hunt or harvest) is an important part of setting future seasons and license numbers. If contacted, you can take the survey online at **colobgharvest.com**, or call the toll-free phone number 1-855-924-4278. The survey runs 24 hours daily, Oct. through mid-Feb. See the CPW website for details: **cpw.state.co.us**

HERD MANAGEMENT: YOUR INPUT IS WANTED!

Approximately every 10 years, each big-game population undergoes a herd management plan review process during which CPW updates management objectives for that herd. These plans set objectives for population size and the ratio of males to females. Management objectives influence decisions about how many licenses of each type can be made available in any given year.

Every plan update allows for public comment and review. CPW appreciates hearing from all interests to help guide decisions about how big-game populations are managed. Please do not miss these important opportunities to have your voice heard.

Information about current plans and opportunities to inform plan updates are available on our webpage. You can also receive notices by signing up for CPW's Insider email list from our webpage. Find herd management plan info: **cpw.state.co.us/hmp**

TURN IN POACHERS (TIPs) PROGRAM

The TIPs program awards licenses and preference points to eligible persons that report the illegal take, possession or willful destruction of big

CHRONIC WASTING DISEASE (CWD)

WHAT IS IT?

Chronic wasting disease (CWD) is a fatal neurological disease that attacks the brains of deer, elk and moose. It causes animals to become emaciated, display abnormal behavior and eventually die. Infected animals often show no signs of illness.

WHERE IS IT?

The map in the back of this brochure highlights game management units in red and yellow where CWD has been detected (*inside back cover*). CWD has been found in several regions in Colorado, as well as other states and provinces. For deer, infection rates tend to be highest in prime-aged mature bucks. *See the CWD prevalence maps for deer and elk on pages 21 and 37.*

MANDATORY TESTING 2022

In 2022, CPW will require mandatory submission of CWD test samples (heads) from all deer harvested during rifle seasons from specific hunt codes to better evaluate the prevalence of CWD in herds. There will be no charge for mandatory testing. Not all hunt codes in a unit were selected for mandatory CWD testing. *Find the hunt codes selected for mandatory testing on pages 22–31*.

VOLUNTARY CWD TESTING

If a hunter is not selected for mandatory testing but wants to know whether their harvested deer or elk has CWD, they can submit their animal's head and pay a testing fee of \$25. In 2022, testing fees for voluntary submissions will be waived for all moose statewide and all deer from hunt codes that were not selected for mandatory testing but are within the same GMUs that were selected for mandatory testing (*see list of GMUs on page 22*). Voluntary submissions are accepted annually statewide. game or turkey that results in a person being charged for the illegal take, possession or willful destruction of big game or turkey. Advise the charging officer of your interest in a TIPs award. Go to **cpw.state.co.us/bg/tips** for the criteria to qualify for a preference point or license, or contact CPW for details at 303-297-1192.

MANDATORY INSPECTIONS & REPORTS FOR MOOSE & BEAR

MOOSE: Hunters must **personally present** their moose to a CPW office (*listed on inside front cover*) during normal business hours within 5 working days of harvest for a mandatory inspection. The inspection will include a mandatory report and lower incisor extraction. Heads must be unfrozen. Hunters must submit the head and lower jaw of antlered moose with antlers attached, or the head and lower jaw **OR** an incisor of antlerless moose.

Additionally, all moose license holders must complete and return a mandatory report provided by CPW within 30 days after their hunting season ends. Anyone who does not complete and return it, including those who were unsuccessful or did not hunt, will not be eligible for a future moose license or point. *See "Mandatory Moose Inspections," page 58.*

BEAR: Hunters must **personally present** their bear to any CPW office (*listed* on *inside front cover*) during normal business hours within 5 working days of harvest for a mandatory inspection. The inspection will include a mandatory report, sealing and premolar tooth extraction. Heads and hides must be unfrozen. See "Mandatory Bear Inspections & Seals," page 63, for more.

CERTIFIED HAY MUST BE MARKED

Hay, straw and mulch are illegal on federal land and CPW property unless certified free of noxious weeds. Hay must be clearly marked by certifying agency. People who transport these materials on public roads crossing CPW property are exempt. For a list of weed-free forage, contact Colorado Dept. of Agriculture, 303-869-9031; Forest Service or BLM; or go to: colorado.gov/pacific/agconservation/weedfreeforage

IMPORTANT PUBLIC HEALTH MESSAGE

Disease in humans resulting from CWD exposure has not been reported to date. However, public health officials cannot determine there is no risk from eating meat from infected animals. Consequently, officials recommend



that people avoid exposure to CWD-infected animals. Please see the Colorado Department of Public Health and Environment website (cdphe.colorado.gov/animal-related-diseases/ prion-diseases) for the most current recommendations on carcass testing and other preventive measures.

To minimize exposure to CWD and other diseases of potential concern, Colorado Parks and Wildlife (CPW) and state public health officials advise hunters not to shoot, handle or consume any deer, elk or moose that is acting abnormally or appears to be sick. When field-dressing game, wear rubber gloves and minimize the use of a bone saw to cut through the brain or spinal cord (backbone). Minimize contact with brain or spinal cord tissues, eyes, spleen or lymph nodes. Always wash hands and utensils thoroughly after dressing and processing game meat.

CWD RESOURCES ONLINE: cpw.state.co.us/cwd

HUNTING LAWS LEGAL METHODS OF TAKE

REMEMBER: Hunters can hunt with archery equipment during any rifle season for the 6 species listed in this brochure (see chart below). They **must** wear fluorescent orange or pink during all rifle seasons except for the limited Sept. rifle bear season.

1. CENTERFIRE RIFLES

- **a.** Must be a minimum of .24 caliber (6 mm).
- **b.** Must have a minimum 16-inch barrel and be at least 26 inches long.
- **c.** If semiautomatic, a maximum of six rounds are allowed in the magazine and chamber combined.
- **d.** Must use expanding bullets that weigh a minimum of 70 grains for deer, pronghorn and bear, 85 grains for elk and moose, and have an impact energy (at 100 yards) of 1,000 ft.-pounds as rated by manufacturer.
- e. It is illegal to hunt game birds, small-game mammals or furbearers with a centerfire rifle larger than .23 caliber during regular rifle deer and elk seasons west of I-25, without an unfilled deer or elk license for the season. A small-game, furbearer or unfilled big-game license is required.
- **NOTE: SMART RIFLES** are prohibited, including any firearm equipped with a target tracking system, electronically controlled, assisted or computer-linked trigger or a ballistics computer. Any firearm equipped with a scope containing a computer processor is considered to be a smart rifle.

NOTE: FULLY AUTOMATIC RIFLES are prohibited.

2. MUZZLELOADING RIFLES & SMOOTHBORE MUSKETS

- a. Only legal muzzleloaders allowed in muzzleloading seasons.
- **b.** In-line muzzleloaders are legal.
- c. Must be a single barrel that fires a single round ball or conical projectile.
- **d.** To hunt deer, pronghorn or bear, conical bullets must be a minimum of .40 caliber, and round-ball bullets must be a minimum of .50 caliber.
- **e.** To hunt elk or moose, conical bullets must be a minimum of .50 caliber, and round-ball bullets must be a minimum of .54 caliber.
- f. From .40 caliber to .50 caliber, bullets must weigh a minimum of 170 grains.
- g. If greater than .50 caliber, bullets must weigh a minimum of 210 grains.
- h. Shotshell primers and B.O.R. Lock MZ System bullets are legal.
- i. Pelletized powder systems are prohibited during muzzleloading seasons.
- j. Cannot be loaded from the breech during muzzleloading seasons.
- **k.** Only open or iron sights allowed in muzzleloading seasons. Fiber optics and fluorescent paint incorporated into or on open or iron sights are legal. Scopes or any sighting device using artificial light, batteries and electronic gear are prohibited during muzzleloading seasons.
- I. Sabots are prohibited during muzzleloading seasons. Cloth patches are not sabots.m. Smokeless powder is prohibited in muzzleloading seasons. Black powder
- and black-powder substitutes are legal.n. Electronic or battery-powered devices cannot be incorporated into or attached to muzzleloader during muzzleloading seasons.

3. SHOTGUNS

- **a.** Must be minimum 20 gauge and fire a single slug. Use of buckshot is illegal for hunting big game.
- **b.** Barrel must be a minimum of 18 inches long. Minimum overall length must be 26 inches.

4. HAND-HELD BOWS

A long bow, recurve bow or compound bow on which the string is not drawn mechanically or held mechanically under tension. String or mechanical releases are legal if they are hand-drawn or hand-held with no other attachments or connections to bow (except bowstring).

- **a.** Hand-held bows, including compound bows, must use arrows with a broadhead having a minimum of 7/8-inch outside diameter (width) and a minimum of two steel cutting edges. Each cutting edge must be in same plane for entire length of cutting surface.
- b. Only legal, hand-held bows are allowed during archery seasons.
- c. Minimum draw weight of 35 pounds. NEW No let-off maximum required.
- **d.** No part of a bow's riser (handle) or track, trough, channel, arrow rest or other device (excluding cables and bowstring) that attaches to riser can contact, support and/or guide the arrow from a point rearward of the bow's brace height behind the undrawn string.
- e. Bows can propel only a single arrow at a time. No mechanisms for automatically loading arrows allowed.
- **f.** Scopes and electronic or battery-powered devices cannot be incorporated into or attached to bow or arrow, with the exception of lighted nocks on arrows. Recording devices such as cameras or video recorders attached to bows may be used as long as they do not cast light toward the target or aid in range finding, sighting or shooting the bow.
- g. Hydraulic or pneumatic technology cannot be used to derive or store
- energy to propel arrows. Explosive arrows are prohibited.

LEGAL FIREARMS & BOWS

Different weapons can be used for big-game hunts during different seasons. The chart below shows which method of take may be used in each season. Note that for the rifle and associated methods seasons, "associated methods" are shotguns, handguns, muzzleloaders that are a minimum of .40 caliber (.50 caliber for elk and moose), hand-held bows and crossbows.

		METHOD OF TAKE				
		CENTERFIRE RIFLE SHOTGUN, HANDGUN	MUZ7LELOADERS -4070-49CALBERS	MUZIELOADERS -SOCALBERORLARGER -SOCALBERORLARGER	HAND-HELD BOWS	ChOSBOW
	DEER					
	ARCHERY	NO	NO	NO	YES	NO
	MUZZLE- LOADING	NO	YES	YES	NO	NO
	RIFLE	YES	YES	YES	YES	YES
	ELK					
	ARCHERY	NO	NO	NO	YES	NO
	MUZZLE- LOADING	NO	NO	YES	NO	NO
	RIFLE	YES	NO	YES	YES	YES
	PRONGH	ORN				
S 0N	ARCHERY	NO	NO	NO	YES	NO
SEASON	MUZZLE- LOADING	NO	YES	YES	NO	NO
	RIFLE	YES	YES	YES	YES	YES
	MOOSE					
	ARCHERY	NO	NO	NO	YES	NO
	MUZZLE- LOADING	NO	NO	YES	NO	NO
	RIFLE	YES	NO	YES	YES	YES
	BEAR					
	ARCHERY	NO	NO	NO	YES	NO
	MUZZLE- LOADING	NO	YES	YES	NO	NO
	RIFLE	YES	YES	YES	YES	YES

5. CROSSBOWS

- a. Draw weight must be a minimum of 125 pounds.
- **b.** Draw length must be a minimum of 14 inches from front of bow to nocking point of drawstring.
- **c.** Positive mechanical safety device required.
- d. Bolt must be a minimum of 16 inches long, have a broadhead that is a minimum of 7/8-inch wide and with a minimum of two steel cutting edges. Each cutting edge must be in the same plane for entire length of cutting surface.
 e. Illegal during archery seasons.

6. HANDGUNS

- **a.** Barrel must be a minimum of 4 inches long.
- **b.** Must use a minimum .24-caliber (6 mm) in diameter expanding bullet.
- c. Shoulder stocks or attachments prohibited.
- **d.** Must use a cartridge or load that produces minimum energy of 550-ft.pounds at 50 yards as rated by manufacturer.

7. CALLS

- a. Mechanical calls are legal, including mouth calls.
- **b.** Electronic calls, such as amplified audio players or smartphone apps, are prohibited for big-game hunting, except for mountain lions during open seasons in specific units. *See the Mountain Lion brochure online in March.*

ILLEGAL ACTIVITIES

Find complete regulations online: cpw.state.co.us/regulations

THE TOP 10 MOST COMMON HUNTING VIOLATIONS IN COLORADO:

1. TRESPASSING. Going onto private lands without getting permission first while hunting, fishing or performing any related activity is illegal. Private lands do not need to be posted or fenced, so it can be difficult to see boundaries. **Violators may be suspended for up to 5 years for trespass-***ing.* This includes State Land Board properties not leased and signed by CPW, unless permission is given by the lessee.

You must have permission from the landowner to enter private land to retrieve a harvested animal. First, you should try to contact the landowner on your own. If that effort fails, call the local CPW office (*inside front cover*).

- 2. Failing to make a reasonable attempt to track and kill animals you wound or may have wounded. Remember that it's against the law to pursue wounded wildlife that goes on private property without first obtaining permission from the landowner or person in charge. You must still attempt to gain permission to enter and locate the animal.
- **3.** Failing to reasonably dress, care for, prepare and provide edible wildlife meat for human consumption. At a minimum, the four quarters, tenderloins and backstraps are edible meat. Internal organs are not considered edible meat.
- **4. Hunting without a proper license.** Anyone who hunts wildlife must have in their possession the appropriate and valid Colorado resident or nonresident license that includes their Customer Identification (CID) number, and must only harvest wildlife of the species and type indicated on the license.
- **5. Mistakenly killing wildlife.** You must report big-game animals unintentionally killed, not due to carelessness or negligence, to a CPW office *(inside front cover)* (or the local Sheriff's office after CPW regular hours) before continuing to hunt and as soon as practical. Before contacting CPW, field dress the animal. CPW evaluates the circumstances, including shots fired, species and number of animals present, firearms, ammunition, etc. Big game accidentally killed does not count toward annual bag limits.
- **6. Not showing evidence of sex.** Be sure to leave evidence of sex naturally attached to the carcass. Evidence includes the head, the vulva or the scrotum. *See "Evidence of Sex" on page 16 for more details.*
- 7. Carrying loaded firearms while in or on any motor vehicle. Firearms must be unloaded in the chamber. Muzzleloading rifles are considered unloaded if the percussion cap or shotshell primer is removed, or if the powder is removed from flashpan. It is illegal for anyone to have a loaded electronicignition muzzleloader in or on a motor vehicle; the chamber must be unloaded or the battery must be disconnected and removed from its compartment. Most accidents involving firearms occur in or near vehicles.
- 8. Carrying loaded firearms (except handguns) on an OHV during deer, elk, pronghorn and bear seasons. Firearms (except handguns) must be unloaded in the chamber and magazine. Firearms (except handguns) and bows must be fully enclosed in a hard or soft case. Scabbards or cases with open ends or sides are prohibited. *This does not apply to landowners or their agents who carry a firearm on an OHV to take depredating wildlife on property they own or lease.*
- **9. Improperly voiding and/or attaching a carcass tag.** You must sign and detach the carcass tag from your hunting license immediately following taking your animal. It is illegal to sign or tear the carcass tag before harvest. The tag must also be attached to the animal properly. *See "Carcass Tags," page 16.*
- **10. Shooting from or across a public road with a firearm, bow or crossbow.** People firing a bow, rifle, handgun or shotgun with a single slug must be at least 50 feet from the centerline of the road.

FELONY OFFENSES:

If convicted of a felony violation, you can face a lifetime license suspension:

- ► To kill and abandon big game. It is illegal to remove only the hide, antlers or other trophy parts and leave the carcass in the field.
- ► To sell, buy or offer to sell or buy big game.
- ► To solicit someone to illegally kill big game for commercial gain or provide outfitting services without required registration.

HUNTER ORANGE & PINK

HUNTERS MUST WEAR FLUORESCENT ORANGE OR PINK DURING CERTAIN HUNTING SEASONS. The law requires hunters to wear at least 500 square inches of solid daylight fluorescent orange or fluorescent pink material on an outer garment above the waist while hunting deer, elk, pronghorn, moose or bear with any firearm license. A fluorescent orange or pink hat or head covering, visible from all directions, is also required. *Camouflage orange or pink does not qualify*. Mesh garments are legal but not recommended. This includes all muzzleloader hunters. It also includes archery hunters who hunt during rifle seasons.

Archers hunting during the limited Sept. rifle bear season, archers with an archery bear, deer, elk, pronghorn or moose license, and archers licensed for private land hunting through the Ranching for Wildlife program do not have to wear fluorescent orange or pink, but should consider wearing it to increase safety while in the field. Auction- and raffle-license holders do not have to wear orange or pink when hunting with archery equipment when no rifle seasons are open. If using a ground blind or pop-up blind, hunters should display orange or pink that is visible from all directions on the outside of the blind.

CPW RECOMMENDS WEARING FLUORESCENT ORANGE OR PINK CLOTHES IN THE FIELD, EVEN IF NOT HUNTING. Archery deer, elk, moose and bear hunters are encouraged to wear hunter orange or pink during the overlapping archery and muzzleloader seasons to help address safety concerns. Wearing orange or pink is for hunter safety, as big-game animals don't see these colors like we do: Movement, sound and smell are what give hunters away.

IT IS ALSO AGAINST THE LAW TO:

- Hunt carelessly or discharge a firearm or release an arrow disregarding human life or property.
- ► Hunt outside of legal hunting hours (one-half hour before sunrise to one-half hour after sunset).
- Interfere with hunters. This includes distracting or frightening prey; causing prey to flee by using light or noise; chasing prey on foot or by vehicle; throwing objects; making movements; harassing hunters by using threats or actions; erecting barriers to deny access to hunting areas; intentionally injecting yourself into the line of fire. Violators face prosecution and may have to pay victims damages and court costs.
- ► Hunt under the influence of alcohol or controlled substances.
- Operate or ride a snowmobile with a firearm unless it's completely unloaded and cased, or with a bow unless it's unstrung or cased. Compound bows must be cased, not unstrung.
- Shoot from or use a motor vehicle, motorcycle, off-highway vehicle, snowmobile or aircraft to hunt, intercept, chase, harass or drive wildlife.
- ► Use aircraft to hunt, to direct hunters on the ground or to hunt the same day or day after a flight was made to find wildlife.
- For two or more people on the ground, in a vehicle or vessel to use electronic devices to communicate information that violates any wildlife law or regulation.
- Use computer-assisted remote technology (any device, equipment or software used to remotely control a weapon, including the Internet) to hunt or fish. Hunters and anglers must be physically present in the immediate vicinity while hunting/ fishing.
- ► Use unmanned or remote-control drones to look for, scout or detect wildlife.
- Use live-action game cameras to locate, surveil, or aid/assist in locating/surveiling game wildlife in order to take/try to take wildlife during the same or following day. "Live-action game camera" is any device capable of recording and transmitting photographic/video data *wirelessly* to a remote device (such as a computer or smart phone). This doesn't include game cameras that record photographic/video data and store such data for later use, *as long as the device cannot transmit data wirelessly*.
- ► Use artificial light as an aid in hunting.
- ► Use poison, drugs or explosives to hunt or harass wildlife.
- ► Fail to extinguish a campfire completely.
- ► Party hunt (i.e. harvest someone else's game or let someone harvest yours).
- Use dogs. A leashed dog may be used as an aid in locating/recovering wounded biggame animals, except for black bears, with purchase of annual tracking permit.
- ► Hunt big game over bait, whether or not the person hunting personally placed the bait. Bait means to put, expose, distribute or scatter salt, minerals, grain, animal parts or other food as an attraction for big game. Salt or mineral blocks used for normal agricultural purposes are not considered bait. Scent sticks that smell like food are illegal for bears.
- ► Post, sign or indicate that public lands, not under an exclusive-control lease, are private.
- Establish a permanent structure or plant vegetation on CPW-owned land or waters. Only portable blinds and tree stands for big-game hunting can be erected on CPW land, and no more than 30 days prior to the season during which they will be used. No nails can be driven into trees. Man-made materials for blinds or stands must be removed within 10 days after the season they are used in ends. The owner's CID number and dates of use must be visible on outside of portable blinds or underside of tree stands. Placement of blinds or stands does not reserve them for personal use: They may be used on first-come, first-served basis.

LICENSE RESTRICTIONS

FELONY OFFENSES & WEAPONS

Colorado and federal laws prohibit people convicted of certain crimes, including felony offenses and domestic violence-related offenses, from possessing weapons even for hunting. If you've been convicted of a crime, check with the appropriate Colorado and federal law enforcement authority to find out how these laws apply to you.

CHILD SUPPORT DELINQUENCY

State and Federal law require a Social Security number to buy a license. It is not displayed on the license but is provided, if requested, to Child Support Enforcement authorities. Hunting and fishing licenses are not issued to those suspended for noncompliance with child support. Any current licenses become invalid if held by an individual who is deemed noncompliant by Child Support Enforcement.

BAG LIMITS

- **1. BAG LIMITS, LICENSE PURCHASES:** The bag and possession limit is the total number of animals you can legally take of each species. Big game taken in Jan. and Feb. seasons set as part of the previous license year's seasons fall under the previous year's bag and possession limit. When a license allows hunting in more than one unit, the unit in the hunt code determines the maximum number of licenses a hunter can obtain per year for that species.
- **2. MOOSE:** The lifetime bag limit for bull moose is one, except for auction, raffle or special management licenses.
- **3. COYOTES:** You can hunt coyotes without a small-game license during big-game seasons if you have an unfilled big-game license. You can hunt coyotes only in the same unit, season and manner of take as on your big-game license. Once you fill your big-game license, you must buy a small-game or furbearer license to hunt coyotes. Harvesting a coyote does not void your big-game license.

CARCASS TAGS

- You must attach a carcass tag to animals you harvest per instructions on tag. Tags must be signed, dated and detached from the license immediately upon harvest. See image at right for where to sign.
- The carcass tag should be attached to the carcass (not to detached hides, horns or antlers carried separately) immediately prior to and during transportation in any vehicle, or while in camp or at a residence or other place of storage. Tags must stay on until meat is processed and remain with meat until consumed.
- ► The carcass tag, when dated, signed and attached to the species lawfully taken or killed and lawfully in possession, authorizes the possession, use, storage, and transportation of the carcass, or any part thereof.
- ► It is illegal to sign the tag before harvesting an animal.
- ► Do not remove any parts of a license except the carcass tag **only after harvest**. Doing so voids the license and you must buy a duplicate. **The upper part of the license must be kept by whoever harvested the animal.**
- If you lose, accidentally destroy or detach the tag, you must buy a duplicate from a CPW office before hunting and prove the loss, detachment or destruction was accidental.
- ► If you have a nonresident big game/fishing combo license, the fishing license is valid after the carcass tag is detached, as long as the rest of the license is intact.

16

sample 2022 hunting license



Carcass tag portion of license

Detach and sign the carcass tag only **AFTER** harvesting your animal. You must then attach the tag to the carcass (not to the head or antlers).

EVIDENCE OF SEX

1. It is illegal to have or transport a big-game carcass without evidence of sex naturally attached. It is illegal to have only detached evidence of sex accompany the carcass. If you submit a deer or elk head for CWD testing, leave evidence of sex on the carcass.

2. EVIDENCE OF SEX IS:

- **A. BUCK/BULL:** Head with antlers or horns attached to carcass; or testicle, scrotum or penis attached to carcass.
- **B. DOE/COW:** Head, udder (mammary) or vulva attached to carcass.
- **C. BLACK BEAR:** Male: testicles or penis. Female: vulva.
- 3. Heads detached from carcass are not adequate evidence of sex.
- **4.** If a carcass is cut in pieces or deboned, evidence of sex needs to be attached to a quarter or another major part of carcass. All portions must be transported together.
- **5.** Evidence of sex is not required if a donation certificate accompanies less than 20 pounds of meat or after the carcass is cut into processed meat, wrapped and frozen, or stored at licensee's home.
- **TIP:** If you shoot a young buck or bull with antlers less than 5 inches long, it can be considered "antlerless." But what do you do about evidence of sex?
- ► Leave the head and antlers naturally attached to a portion of the carcass to prove it meets the requirement.
- ► Leave the testicles attached to a portion of the carcass, and then you can detach the head or skull plate and carry it out with the antlers intact.

TRANSPORTING GAME

- **1.** You can be cited for illegally transporting game animals even if someone else made an error. When you transport carcasses or processed meat:
 - **a.** Carcasses must be properly tagged. You must meet evidence of sex and antler-point requirements. Hunters must keep their own license.
 - **b.** Carcass tags or donation certificates (*for 20 pounds of meat or less*) must accompany processed game meat.
- 2. Carcass tags must be securely attached to carcass, not antlers or horns, or must accompany processed meat.
- **3.** To ship by commercial carrier, the license, photocopy of license, carcass tag or donation certificate must accompany carcass or processed meat.
- **4.** Hunters transporting game through national parks or monuments must follow federal regulations. Contact the National Park Service.
- **5.** Nonresident hunters should follow their home state regulations in place for transporting harvested deer, elk or moose back from a state known to have CWD.
- 6. See page 36 of the "Elk" section for antler-point restrictions.

DONATING GAME MEAT

Donation certificates are required for all game-meat donations. Certificates must show names, addresses and telephone numbers of donor and recipient; donor's hunting license number; species and amounts donated; date of kill; donor's signature. The certificate can be a simple note; no special form required. It must stay with the meat until completely consumed. Donor and recipient are subject to bag and possession limits. **NOTE:** A "like license" is a license for exactly the same species, sex, season and method of take as a donor's license.

- **1.** You can donate to someone **WITH** or **WITHOUT** a like license:
- a. any amount of processed and packaged game meat, anywhere.2. You can donate to someone WITHOUT a like license:
- a. up to 20 pounds of unprocessed meat, anywhere.b. more than 20 pounds of unprocessed meat, only at recipient's home.
- 3. You can donate to someone **WITH** a like license:
 - **a.** up to 20 pounds of unprocessed meat, anywhere.
 - b. more than 20 pounds of unprocessed meat, anywhere, only if:1) recipient's license is unfilled, and
 - **2)** recipient's carcass tag is on the meat. This establishes recipient's claim to his/her portion of meat and voids his/her license. Donor's tag must remain with his/her portion.
 - c. the entire carcass, if:
 - 1) recipient's license is unfilled, and
 - 2) donor's carcass tag and recipient's like-license carcass tag is on the meat, voiding both licenses.

YOUTH HUNTING BIG-GAME HUNTING RULES FOR YOUTH

Youth **AGES 12–17** who meet hunter education requirements (*see page 6*) have the opportunity to hunt big game in several ways: through the draw(s) or over the counter for regular seasons for deer, elk, pronghorn and bear; during the youth extended season for female deer, elk or pronghorn; and through youth outreach licenses.

AGE REQUIREMENTS:

- ► Youth ages 12–17 are offered reduced-cost licenses for deer, elk, pronghorn and bear.
- At age 11, youth may buy or apply for a license if they will turn 12 before the end of season on the license. Youth cannot hunt with the license until they turn 12.
- ► Youth who get their original license when they are 17 and later turn 18 may participate in the extended season hunt. Youth hunting rules still apply, even though the hunter is 18 while hunting.
- ► Youth must be 12–17 at time of purchase to buy a youth unlimited or leftover license.
- ► In order to receive a reduced-cost license and/or youth preference in the draw, youth must be 17 or younger at the time of application.

THE DRAW(S): YOUTH DRAW PREFERENCE

A minimum of 15 percent of limited licenses for doe pronghorn, antlerless and either-sex deer, and antlerless elk for each GMU shall be available for youth ages 12–17 who meet hunter education requirements (see page 6).

These licenses are available by draw for all seasons and methods of take, including early and late rifle seasons. Licenses not drawn by youth are available to the public. *The Air Force Academy unit and Ranching for Wildlife hunts are excluded from this.*

► Group applications are not accepted.

- ► GMUs 54, 55, 66, 67 and 551 have youth preference set at 50 percent for all antlerless deer licenses in those GMUs, if applicable.
- If youth enter more than one hunt code on their application, ALL HUNT CODES must be youthpreference-eligible hunt codes (doe pronghorn, antlerless or either-sex deer, and antlerless elk) and/or youth-only hunt codes (such as D-F-043-K2-R or E-E-851-K2-R).
- ➤ Youth receive preference on ALL HUNT CODES available in the secondary draw.

YOUTH EXTENDED SEASON

Youth may pursue antlerless deer or elk during any rifle season open to antlerless hunts in valid GMUs (*see page 18*), as well as hunt pronghorn does during Dec. and the season that runs until Jan. 31, 2023 in GMUs 9 and 191 (*see page 19*).

HOW TO PARTICIPATE:

Youth must have an unfilled limited antlerless deer, antlerless elk or either-sex elk license after their original season ends. Then they may participate in any open rifle antlerless deer or elk hunt that begins after the last day of the season listed on their original license. (*Does not include Ranching for Wildlife.*) See pronghorn rules on page 19.

Youth may hunt in the areas specified on the maps (*pages 18–19*), and must hunt the same species listed on their original license.

➤ Youth can now easily convert their unfilled limited either-sex elk or either-sex pronghorn license (where the season has ended) to a female (antlerless) license through the new online Youth Extended Hunt License Conversion Request form. Find the form here: cpw.state. co.us/youthhunting. Youth can also take their original license to a CPW location to have it converted to an antlerless license before hunting any extended seasons.

- Youth hunters 12–15 years old *must be* accompanied by a mentor who is 18 or older and also meets hunter education requirements. Youth and mentors must be able to see and hear each other while hunting. Mentors can hunt only if they have a current license valid for the same units and dates the youth will be hunting.
- ► Youth must follow all applicable regulations for any hunts and units they select during the extended season, including season dates and geographic restrictions.
- Antlered licenses, over-the-counter licenses and either-sex plains rifle elk licenses may not be converted for extended youth hunting.

YOUTH OUTREACH LICENSES

Deer, elk, pronghorn and bear opportunities for hunters ages 12–17

Youth outreach licenses are offered for deer, elk and pronghorn to qualified organizations sponsoring youth hunting activities. Organizations and youth hunters can learn more at **cpw.state.co.us/** hunteroutreach.



Irelyn Pehrson with her first harvest.

© Russell Pehrson

YOUTH EXTENDED SEASON: DEER & ELK HUNTS

1

CHOOSE YOUR SPECIES

Youth may hunt antlerless deer or elk in extended seasons. Youth may hunt only the species that is on their original license. "Antlerless" means female deer (does) and elk (cows), as well as young males of both species with antlers less than 5 inches long.

CHOOSE WHEN TO HUNT

If a youth does not fill their original limited antlerless deer, antlerless elk or either-sex elk license (see "Purchasing and Converting Licenses" to the right) — whether it's for archery, muzzleloader or rifle hunting — they may continue to hunt during any of the rifle seasons listed in this brochure, except for Ranching for Wildlife. They must hunt within areas specified on the maps on page 18, and there must be an antlerless hunt going on in the unit and season they wish to hunt.

PLAN AHEAD

To hunt deer or elk in the extended season, youth must buy a limited antlerless deer, antlerless elk or either-sex elk license. If they don't fill their tag during the original season, they will be able to continue hunting in certain areas of the state. Look at the maps on page 18 to make sure you purchase the original deer or elk license within the area you intend to hunt during the extended season.

FOLLOW THE RULES

When participating in the extended season, youth **MUST** follow all the rules of hunting during the rifle season, including wearing blaze orange or pink and using a method of take allowed in rifle season. Youth must also follow all unit restrictions where they choose to hunt in the extended season, including any private-land-only designations and any unit boundary restrictions.

cpw.state.co.us/youthhunting YOUTH EXTENDED SEASON EXPLAINED ONLINE

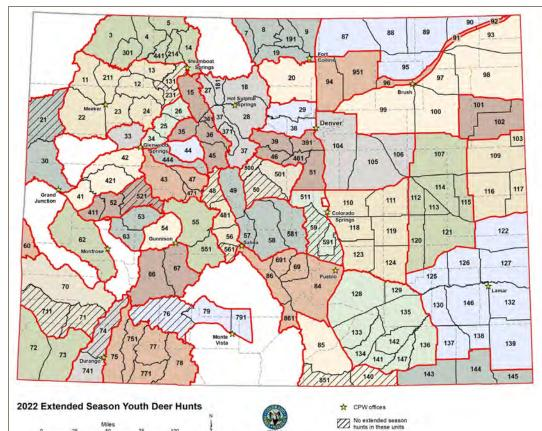
A complete list of available hunts for the youth extended season and the valid units you can hunt in.

PURCHASING & CONVERTING LICENSES

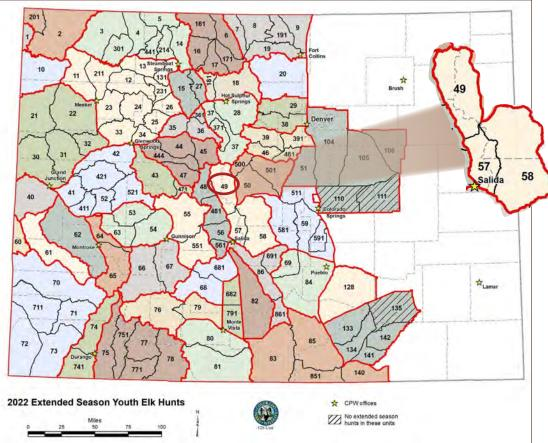
- ► Youth must purchase their original license through the draw or from the leftover license list.
- Unfilled either-sex elk licenses must be converted to an antlerless license if the youth wishes to continue hunting an antlerless animal, either through the online Youth Extended Hunt License Conversion Request form (cpw.state.co.us/youthhunting) or at a CPW office.
- Over-the-counter (OTC) archery licenses, OTC whitetail licenses, antlered licenses and either-sex plains rifle elk licenses may NOT be converted to participate in the extended season.

YOUTH HUNTS

DEER EXTENDED SEASON: YOUTH



ELK EXTENDED SEASON: YOUTH



WHERE TO HUNT DEER & ELK

- ► Youth may hunt in any area on the map within the red boundary that also contains the unit for which they purchased their original license. (Units with lines through them and blank, white areas are not open to extended-season hunting.)
- Youth may only hunt the extended season when an open antlerless rifle hunt is going on in the unit they choose to hunt.
- Unfilled antlered elk and deer licenses may not be used to participate in the program. Limited either-sex elk licenses must be converted to antlerless licenses, either through the online Youth Extended Hunt License Conversion Request form (cpw.state.co.us/youthhunting) or at a CPW office, and are only valid to hunt and take antlerless elk after doing so.

FOR EXAMPLE: (see elk map at bottom left)

- An original license is purchased in the draw for a youth to hunt either-sex elk in unit 49 during archery season.
- The youth does not harvest during archery season and converts their unfilled license (*see options above*).
- The youth, accompanied by a mentor, may continue to hunt during any of the rifle seasons listed in this brochure for units 49, 57 or 58, as long as there is an antlerless season in progress in the unit the youth wants to hunt.

Look at the rifle elk tables in this brochure to find these hunts, or look at the list of acceptable hunts online at cpw.state.co.us/youthhunting.

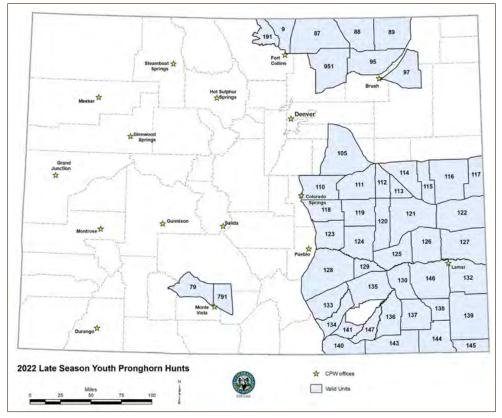




- rifle elk table, page 49
- If the youth wishes to continue hunting in unit 49, they may hunt Oct. 29–Nov. 6, Nov. 12–18 or Nov. 23–27. They may also hunt in units 57 or 58 from Oct. 15–19, Oct. 29–Nov. 6, Nov. 12–18 or Nov. 23–27, or on private land only during the late season, Oct. 1–Jan. 31, 2023. Why Oct. 1? The original archery season (Sept. 2–30) must be over before the youth can begin hunting the late rifle season.
- During the extended season, the youth may use any method of take allowed during rifle season. See page 14.

2022 COLORADO BIG GAME HUNTING: YOUTH HUNTING & HYBRID DRAW

PRONGHORN LATE SEASON: YOUTH



HYBRID DRAW DEER, ELK, PRONGHORN

To expand quality opportunities to biggame hunters, the Colorado Parks and Wildlife Commission offers a "hybrid" drawing for select elk, deer, pronghorn and bear licenses.

The purpose of the draw is to give hunters additional opportunity to draw a license for some of the state's premier deer, elk, pronghorn and bear hunting areas.

Hunters who normally would not have enough preference points to draw these licenses now have a slight chance to draw a small number of the most coveted licenses through this process. Nonresident caps apply.

HUNTER QUALIFICATIONS

Qualified hunters wishing to participate in the hybrid draw must meet the following criteria and choose from the hunt codes listed at right as their first choice on their application.

- **1.** Hunters must have a minimum of five preference points for the species they wish to hunt to participate in the hybrid drawing.
- **2.** Hunters must apply individually; group applications are not accepted.
- **3.** Hunt codes that contain a W are Ranching for Wildlife properties. These hunts are for Colorado residents only.

WHERE TO HUNT PRONGHORN

- ► Youth must be ages 12–17.
- Youth must have an unfilled pronghorn doe or either-sex license for a season anywhere in the state that has ended. If so, then they may participate in any Dec. pronghorn doe season in the state. For 2022, those units are: 79, 87, 88, 89, 95, 97, 105, 110, 111, 112, 113, 114, 115, 116, 117, 118, 119, 120, 121, 122, 123, 124, 125, 126, 127, 128, 129, 130, 132, 133, 134, 135, 136, 137, 138, 139, 140, 141, 143, 144, 145, 146, 147, 791 and 951.

Youth may also hunt through Jan. 31, 2023 in units 9 and 191.

➤ Youth with an unfilled either-sex pronghorn license can either convert it to a doe license through the online Youth Extended Hunt License Conversion Request form (cpw. state.co.us/youthhunting) or at a CPW office before hunting in a Dec. season or the late Jan. season.

Youth with doe licenses do not need to convert those licenses, the original license is valid for an extended hunt.

- Unfilled pronghorn buck licenses may not be used to participate in this program.
- ► Youth must comply with all regulations that apply to the Dec. season or the late Jan. season they hunt.

NOTE: There are no qualifying hybrid draw hunts for bear in 2022.

DEER — HYBRID DRAW HUNT CODES					
D-E-025-W1-R	*D-M-005-W1-R	*D-M-085-W1-R	D-M-142-L1-R		
*D-E-104-W1-R	*D-M-010-W1-R	D-M-103-L1-R	*D-M-851-W1-R		
*D-E-211-W1-R	D-M-066-O4-R	D-M-136-W2-R			

ELK — HYBRID DRAW HUNT CODES						
E-E-001-E1-R	*E-E-010-W1-R	E-E-201-E1-R	E-M-010-O1-M			
E-E-002-E1-R	*E-E-084-W1-R	E-E-201-O1-A	E-M-061-O1-M			
E-E-002-O1-A	*E-E-084-W2-R	*E-E-851-W1-R	E-M-201-O1-M			
E-E-005-W1-R	*E-E-085-W1-R	*E-M-001-O1-M	E-M-851-O1-R			
E-E-010-E1-R	*E-E-104-W1-R	E-M-002-O1-M	E-M-851-O3-R			
E-E-010-O1-A		-	-			

PRONGHORN — HYBRID DRAW HUNT CODES						
*A-E-006-W1-R	*A-M-005-W1-R	A-M-067-O1-R	A-M-201-O1-A			
*A-E-104-W1-R	A-M-010-O1-R	A-M-079-O1-R	A-M-201-O1-R			
A-M-003-O1-R	*A-M-066-O1-M	A-M-080-O1-R	*A-M-441-W1-R			
*A-M-003-W1-R	*A-M-066-O1-R	*A-M-136-W2-R	*A-M-551-O1-R			
*A-M-004-W1-R						

HOW IT WORKS

Hunt codes that require 10 or more resident preference points to draw (*based on a 3-year average ending with the 2009 drawing*), up to 20 percent of the available licenses may be issued through a random drawing.

Qualified resident and nonresident hunters who select applicable hunt codes (*listed at right*) and have at least five preference points for that species will automatically enter the hybrid draw.

- ► These hunt codes must be entered as your first choice on your application.
- ► Winning applicants in the hybrid draw will be selected randomly.
- ► Hunters who successfully draw a license in the hybrid draw lose all of their preference points for that species. Unsuccessful applicants will be awarded one point.

Please be aware that hunt codes with an asterisk (*) had a low number of available licenses in previous years and may not have licenses available for the hybrid draw in 2022.

DEER

ATTENTION HUNTERS: MOST LAND IS PRIVATE IN UNITS EAST OF I-25. Landowner permission is advisable before applying for hunts in these units.

Such units include: 107, 114, 115 and 121.



NOTE: Most deer licenses are limited and available only through the draw(s). Over-the-counter licenses for white-tailed deer are available in certain units with lower populations. See the map and details, pages 33–34.

DEER SEASON DATES

► ARCHERY	SEPT. 2–30*
MUZZLELOADER	SEPT. 10-18*
SECOND RIFLE	OCT. 29–NOV. 6
► THIRD RIFLE	NOV. 12–18
► FOURTH RIFLE	NOV. 23–27
► PLAINS RIFLE	OCT. 29–NOV. 8
*unlac	c athorwise poted in the brachure tables

*unless otherwise noted in the brochure tables

NEED TO KNOW

- ▶ NEW NEW GMU GROUPINGS INVOLVING GMUs 122, 125, 126, 127, 129, 130, 132, 137, 138, 139, 143, 144, 145 & 146 FOR ARCHERY, MUZZLELOADER & RIFLE **SEASONS, INCLUDING FOR WHITETAIL:** Look for the "NEW" tag in the hunt code tables through page 34.
- NEW NEW 2nd & 3rd SEASON RIFLE DOE HUNTS FOR GMU 54: See page 29.
- ▶ NEW NEW PRIVATE-LAND-ONLY (PLO) DOE HUNTS FOR GMU 72: See page 29.
- ▶ NEW SEVERAL HUNT CODES STILL NEED COMMISSION **APPROVAL:** Note that several hunt codes in the following tables have dates that will be subject to approval at the March Commission meeting. These hunt codes are marked with a red asterisk. Check the updated version of the brochure online for the finalized dates: cpw.state.co.us/bg/brochure
- MANDATORY CHRONIC WASTING DISEASE (CWD) TESTING IN SELECT GMUs: In 2022, CPW will require mandatory submission of CWD test samples (heads) from all deer harvested during rifle seasons from specific hunt codes. Not all hunt codes in a unit were selected for mandatory CWD testing. See pages 1, 13 and 22 for more details. There will be no charge for mandatory testing. Get more information about where and how to submit a CWD sample at cpw.state.co.us/cwd. Hunt codes selected for mandatory deer testing are highlighted on pages 22-31 of this section.

▶ LOOK FOR THE BEAR PAW SYMBOL TO GET AN ADD-ON **OVER-THE-COUNTER ARCHERY OR MUZZLELOADER BEAR LICENSE!** Some archery and muzzleloader bear



20

licenses are available in unlimited numbers as "add-on" licenses only: You can add on one of these bear licenses if you have a deer or elk license for the same method of take and at least one unit overlaps.

Check the archery and muzzleloader hunt code tables for deer (pages 23-26) and elk (pages 42-44), and the OTC archery maps for elk (pages 38-39) for the available add-on OTC bear license hunts. Note that for some unit groupings, not every unit is valid for adding on an OTC bear license. Check the unit information in the tables carefully! Also see page 66 of the "Bear" section.

Go to cpw.state.co.us/bearhunts and check out the full list of every available bear hunt broken out by unit and hunt code to help find your ideal hunt.

LIST A, B & C: GET MORE THAN ONE DEER LICENSE

All big-game hunting licenses are either List A, B or C, as indicated in the last column of the hunt code tables (see table example below). The List types exist so that you know if you can get more than one license for the same species. See below for your options of getting more than one deer license!

AR	CHERY	- LIMI	TED LI	CENSES		
dir.		ES: SEPT. 2- over-the-cou		licenses are avai	lable f	
UNIT		DATES	SEX	HUNT COD	LIST	
1	1	Sept. 2–30	Buck	D-M-001-O1-A	A	
2	2	Sept. 2–30	Buck	D-M-002-O1-A	A	
3	3, 4, 5, 14, 214, 301,	Sept. 2–30	Either	D-E-003-O1-A	A	Sample archery deer table, page 2.

ATTENTION: You may submit ONLY ONE application for EACH SPECIES, PER DRAW, PER YEAR. Additional licenses for the same species must be obtained as leftovers, over the counter or special licenses issued by CPW.

GET 1 LICENSE LIST A	A	► Check the hunt tables for List A licenses.
GET UP TO 2 LIST B	A+B or B+B	 Private-land-only antlerless licenses Private-land-only antlered tags in units 29, 38, 51, 391, 461 Over-the-counter licenses for either-sex whitetail only Whitetail-only antlerless licenses — except on RFW properties Check the hunt tables for more List B licenses.
GET ANY NUMBER LIST C IN ADDITION TO ANY LIST A OR B LICENSES	A+B+C+C/ B+B+C+C	 CPW auction or raffle licenses Game-damage, special-population-management or disease-management licenses Youth outreach licenses Ranching for Wildlife licenses held for youth or hunters with mobility impairments One TIPs reward program license per year Check the hunt tables for more List C licenses.

HOW TO GET THEM:

- ► LIST A & B: You may purchase ONE List A and ONE List B license per year, OR TWO List B licenses per year.
- These licenses are available through the primary draw, secondary draw, as leftover licenses and over-the-counter as available. LIST C: You may purchase as many List C licenses per year that you'd like, in addition to any other licenses you hold.
- These are available through the primary draw, secondary draw, as leftover licenses and over-the-counter as available.
- ► EXAMPLE: If you get a List B license in the primary draw, you can get either a List A or List B license in the secondary draw, and multiple List C licenses as leftover or over-the-counter licenses.

PREFERENCE POINTS

To apply for a point, enter D-P-999-99-P as your first-choice hunt code on your application.

You can gain a preference point as a first choice on your primary draw application to use another year. You can use your second through fourth choices on the same application to apply for a license. You may only submit one application per species, per draw, per year. Note that the secondary draw does not gain or use preference points.

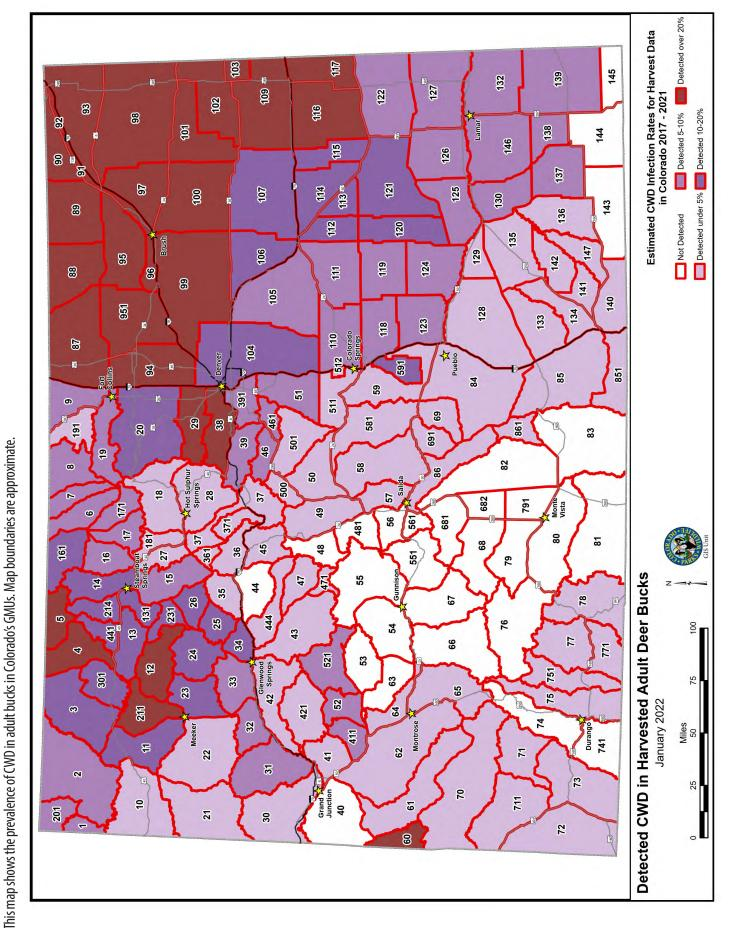
All big game species, except for moose, Rocky Mountain bighorn sheep and mountain goat, do not have a preference point fee. The application fee, \$10.59 Habitat Stamp and qualifying license are nonrefundable. See page 9.

DEFINITIONS

- ► SPECIES IDENTIFICATION PAGE. Whitetails and mule deer. See pages 11 and 33.
- ► BUCK (ANTLERED): A male animal with antlers at least 5 inches long. There are no antler-point restrictions for deer.
- ► DOE (ANTLERLESS): A female animal with no antlers. Antlerless can also mean a young male with antlers less than 5 inches.
- ► EITHER SEX: A legal buck or doe.

TABLE SYMBOLS

► A PLUS (+) in the SEX column is for hunt codes for which an average of a least six preference points are needed for a Colorado resident to draw that license. This is only an average and does not guarantee a license will be drawn. Calculated on a 3-year period ending with the 2009 drawing.



LIMITED LICENSES

CHRONIC WASTING DISEASE (CWD): MANDATORY TESTING FOR CERTAIN HUNT CODES IN 2022

CHECK YOUR HUNT CODE CLOSELY to see if your hunt falls within one of these units. For more information visit: cpw.state.co.us/cwd

HUNT CODES SHADED IN GREEN:

All licenses from the hunt codes highlighted in green in the table below and in the rifle tables on pages 27–31 have been selected for mandatory CWD testing. All hunters who harvest a deer with these licenses are required to submit their deer head to a CPW submission site for testing. There will be no charge for mandatory testing. Learn where and how to submit a CWD sample at **cpw.state.co.us/cwd**.

The selected hunt codes are found in the GMUs listed at right. ► Not all hunt codes in a unit were selected for mandatory CWD testing.

RANCHING FOR WILDLIFE — LIMITED LICENSES

COLORADO RESIDENTS ONLY. Hunting rules differ for every ranch. All legal methods of take are permitted, except when specifically restricted. Read ranch rules at **cpw.state.co.us/rfw** before applying.

RANCH/ UNITS	DATES	SEX	HUNT CODES	LIST
AGNER MOUNTAIN	Nov. 19–28	Either	D-E-441-W1-R	A
RANCH 4, 214, 301, 441	Nov. 26–30	Doe	D-F-441-W1-R	A
	Nov. 19–30	Either	D-E-214-W2-R	Α
BLUE SAGE RANCH	Dec. 17–21	citiler	D-E-214-W2-K	А
3, 4, 214, 301, 441	Nov. 19–23	Doe	D-F-214-W2-R	A
	Nov. 26–30	Doe	D-F-214-W4-R	A
BUCK MOUNTAIN	Dec. 14–23	Buck	D-M-003-W1-R	A
RANCH 3, 4, 301	0ct. 8–12	Doe	D-F-003-W1-R	A
BUFFALO Horn Ranch	0ct. 20–29	Either	D-E-011-W1-R	A
11, 211	0ct. 20–24	Doe	D-F-011-W1-R	A
BURNS HOLE	Nov. 26–Dec. 5	Either	D-E-025-W1-R	A
RANCH 25, 26, 35	Nov. 30–Dec. 4	Doe	D-F-025-W1-R	A
CROSS MOUNTAIN	6 . 1 3 . 14	Either	D-E-012-W1-R	A
RANCH 12, 13, 231	Sept. 2–11	Doe	D-F-012-W1-R	A
	0ct. 22–26	D., -l-	D M 201 W1 D	
DEAKINS	Nov. 12—16	Buck	D-M-301-W1-R	A
RANCH 301	0ct. 22–26	Doe	D-F-301-W1-R	A
	Nov. 12—16	Doe	D-F-301-W3-R	A
ELK SPRINGS RANCH	0ct. 5–14	Either	D-E-011-W2-R	A
11	νιι J-14	Doe	D-F-011-W2-R	A

RANCH/ UNITS	DATES	SEX	HUNT CODES	LIST
	0ct. 8–12	Either	D-E-004-W2-R	A
FOUR MILE RANCH 3, 4	Jan. 14—18	LIUIEI	D-E-004-WZ-N	A
	Dec. 17-21	Doe	D-F-004-W2-R	A
	Jan. 14—18	DOC	D 1 004 W2 N	л
HILL RANCH 851	Nov. 28–Dec. 7	Buck	D-M-851-W1-R	A
KIOWA CREEK RANCH	Dec. 1–10	Either	D-E-104-W1-R	A
104, 105, 110 <i>Plains</i>		Doe	D-F-104-W1-R	A
	Oct. 14–23	Buck	D-M-301-W2-R	A
LAY CREEK RANCH 3, 301	Sept. 3–7	Doe	D-F-301-W2-R	A
	Oct. 14–18	Doe	D-F-301-W4-R	A
M/R WHITE	0ct. 14–18	Either	D-E-023-W1-R	A
RIVER RANCH	Nov. 25–29			л
23	Nov. 26–Dec. 5	Doe	D-F-023-W1-R	A
	Nov. 11–15	Either	D-E-211-W1-R	A
MORGAN CREEK	Dec. 1–5			'n
RANCH 12, 211	Nov. 12–16	Doe	D-F-211-W1-R	A
	Dec. 1–5	DOC	0 1 211 WT N	'n
PINON MESA Ranch 40	0ct. 7–16	Buck	D-M-040-W1-R	A
PURGATOIRE RANCH	Nov. 5–14	Buck	D-M-136-W2-R	A
136, 143, 147 Plains	0ct. 8–17	Doe	D-F-136-W2-R	A

DATES	SEX	HUNT CODES	LIST
0	Buck	D-M-140-W1-R	A
Uct. 22–31	Doe	D-F-140-W1-R	A
Sept. 24–28	Duali	D M 00C W1 D	٨
Nov. 19–23	BUCK	D-M-006-W I-K	A
Oct. 22–26	Eithar		A
Oct. 28–Nov. 1	Ellner	D-E-002-W2-K	A
Oct. 22–26	Doe	D-F-005-W2-R	A
Oct. 28–Nov. 1	Doe	D-F-005-W4-R	A
Dec. 7–11	Doe	D-F-005-W6-R	A
Oct. 12–16	Duali	D-M-851-W2-R	٨
Oct. 19–23	BUCK		A
Oct. 24–Nov. 14	Buck	D-M-005-W1-R	A
Oct. 24–Nov. 6	Doe	D-F-005-W1-R	A
0ct. 1–5			A
0ct. 22–26	Buck	D-M-010-W1-R	
Nov. 2–11	Buck	D-M-085-W1-R	A
0ct. 1–10	Either	D-E-004-W1-R	A
0ct. 5–9	Doe	D-F-004-W1-R	A
Dec. 17–21	Fithor		Α
Dec. 28–Jan. 1	Elther	D-E-004-W3-K	A
Dec. 17–21	Doe	D-F-004-W3-R	A
	Oct. 22–31 Sept. 24–28 Nov. 19–23 Oct. 22–26 Oct. 22–26 Oct. 22–76 Oct. 22–26 Oct. 24–Nov. 1 Oct. 12–16 Oct. 24–Nov. 14 Oct. 24–Nov. 14 Oct. 24–Nov. 6 Oct. 22–26 Oct. 22–26 Oct. 24–Nov. 6 Oct. 22–26 Oct. 22–26 Oct. 22–26 Oct. 22–26 Dec. 7–11 Oct. 22–26 Dec. 7–11 Oct. 22–26 Dec. 7–11 Oct. 22–26 Dec. 7–11 Dec. 22–26 Dec. 7–11 Dec. 7–21 Dec. 7–21 Dec. 28–Jan. 1	Autor 22-31Buck DoeSept. 24-28Autor 24Sept. 24-28Autor 24Nov. 19-23BuckOct. 22-26OeOct. 22-26OeOct. 22-26OeOct. 22-26OeOct. 22-26OeOct. 22-26OeOct. 24-Nov. 10BuckOct. 24-Nov. 14BuckOct. 24-Nov. 15OeOct. 24-Nov. 16BuckOct. 22-26OeOct. 24-Nov. 16BuckOct. 22-26SecOct. 22-26DeOct. 22-26DeOct. 22-26DeOct. 24-Nov. 6BuckOct. 24-Nov. 6DeOct. 24-Nov. 6DeOct. 24-Nov. 6DeOct. 1-5BuckOct. 24-Nov. 6EitherOct. 24-Nov. 6DeOct. 24-Nov. 7DeOct. 24-Nov. 7DeOct. 24-Nov. 7DeOct. 24-Nov. 7De<	Note Note Note Image: Section of the section of

7, 8, 9, 11, 12, 13, 15, 18, 19, 20, 22, 23, 24, 25, 26, 27, 28, 29, 33, 34, 35, 36, 37, 38, 39, 45, 46, 51, 61, 62, 64, 65, 131, 181, 191, 211, 231, 361, 371, 391 & 461

ARCHERY — LIMITED LICENSES

SEASON DATES: SEPT. 2-30

Add-on over-the-counter bear licenses are available for units with this symbol!

See page 66 of the "Bear" section for the available hunts and their hunt codes, and go to cpw.state.co.us/bearhunts for the full list of bear hunts broken out by unit and hunt code.

		e 66 of the "Bea	ir sectio	n for the availab	ple nur	
UNIT	VALID GMUs	DATES	SEX	HUNT CODE	LIST	
1 2	1	Sept. 2–30 Sept. 2–30	Buck Buck	D-M-001-O1-A D-M-002-O1-A	A	
3	441	Sept. 2–30 , 14 , 214 and 44 1	Either	D-E-003-O1-A	A	
•		nits 3 and 301 a				
	441	Sept. 2–30	Either	D-E-003-O1-A	A	
	■4, ■13, ■301	Aua. 15—	Buck	D-M-004-P5-A	Α	
4	private land only ■4, 13, 30	Sept. 30 1 Only huntable in ships, ranges and s			В	
	Craig city li 1—3; T7N R 34, 36.	mits: T6N R90W Se 90W Sect. 29—32; , 14, 214 and 44 1	ect. 5—6; Te T7N R91N	6N R91W Sect. V Sect. 25—27,		
	licenses. U	nits 3 and 301 a	r e not. Se	e page 66.		
5	see unit 3					
*	101, 171	Sept. 2—30	Buck	D-M-006-O1-A	A	
7	7, 8, 9, 19, 191	Sept. 2–30	Either	D-E-007-O1-A	A	
8 9	see unit 7 see unit 7	-				
10	10	Sept. 2–30	Buck+	D-M-010-O1-A	A	
11	11, 13, 22, 131, 211, 231 and private land in 12, 23, 24	Sept. 2—30	Either	D-E-011-O1-A	A	
	 Units 12, on hear lice 	13, 22, 23, 24, 13	1 and 23	1 are valid for add- e not. See page 66.		
12	11, 13, 22, 131, 211, 231 and private land in 12, 23, 24	Sept. 2–30	Either	, ,	A	
-		13, 22, 23, 24, 13	1 and 23	1 are valid for add- e not. See page 66.		
	on bear lice 12, = 23,					
	= 24	Sept. 2–30	Either	D-E-012-O1-A	A	
	23 N of W 4, 1 3,	'hite River; 24 N of		D-M-004-P5-A	A	
	land only	Aug. 15– Sept. 30	Doe	D-F-004-P5-A	В	
	•4, 13, 301 Only huntable in the following portions of these townships, ranges and sections that are NOT within					
13	Craig city lii	mits: T6N R90W Se Sect. 29—32; T7N R	ct. 5–6; T6	N R91W Sect. 1–3;		
-	11, 13, 22, 131, 211, 231 and private		Either		A	
	land in 12, 23, 24	13, 22, 23, 24, 13	1 and 23	1 are valid for add-		
	on bear lice	enses. Únits 11 ar	d 211 ar	e not. See page 66.		
14	see unit 3					
15	15	Sept. 2–30	Either	D-E-015-O1-A	A	
16	see unit 6					
17	see unit 6		-			

d their	hunt code	es, and go to cp	ow.stat	e.co.us/bear	hunt	
UNIT	VALID GMUs	DATES	SEX	HUNT CODE	LIST	
18	18, 27, 28, 37, 181, 371	Sept. 2–30	Either	D-E-018-O1-A	A	
19 20	see unit 7 20	Sept. 2–30	Either	D-E-020-O1-A	A	
21	21, 30	Sept. 2–30	Buck	D-M-021-O1-A	A	
22	see unit 11	•	•••••••	-		
23	private land in 12, 23, 24	Sept. 2–30	Either	D-E-011-O1-A 1 are valid for add-	A	
-	on bear lice 12, =23, =24	Sept. 2–30 <i>Vite River</i> : 24 N of	id 211 ar Either	e not. See page 66. D-E-012-O1-A	A	
	■23, ■24	Sept. 2–30	Either	D-E-023-O1-A	A	
24	•23 3 07 VV see unit 23	<u>'hite River; 24 S of I</u> S	<u>north tork</u>	ot white River.		
25	25, 26	Sept. 2–30	Either	D-E-025-O1-A	A	
26	see unit 25	5				
27	see unit 18					
28	see unit 18		Fisher	D C 020 O1 A		
29	29 21, 30	Sept. 2–30 Sept. 2–30	Either Buck	D-E-029-O1-A D-M-021-O1-A	A	
30	■30 private land only	Sept. 1– Oct. 30	Either Doe	D-E-030-P5-A D-F-030-P5-A	A B	
	-30 S of Hi	ghline Canal, E of V	Vest Salt C	reek.		
31	31, 32	Sept. 2—30	Either	D-E-031-O1-A	A	
32	see unit 31	-				
33	33	Sept. 2–30	Either	D-E-033-O1-A	A	
34	34	Sept. 2—30	Either	D-E-034-O1-A	A	
35	35, 36, 45, 361	Sept. 2–30	Either	D-E-035-O1-A	А	
36 37	see unit 35 see unit 18					
38	38	Sept. 2–30	Either	D-E-038-O1-A	A	
39 :	=39, 46 Se	Sept. 2—30 <i>e "Land Closures</i> &		tions," page 68.	A	
40	÷	wner permission is		D-M-040-O1-A before applying.	A	
	421	Sept. 2–30	Either	D-E-041-O1-A	A	
41	■41 private land only	Sept. 1– Dec. 30	Either Doe	D-E-041-P5-A D-F-041-P5-A	A B	
	Orchard Me	ng area bounded oi esa Canal and 38 Re V by 28 Rd. alignme	d., on S by	orado River, on E by #2 Orchard Mesa		

UNIT VALID GMUS DATES SEX 42 see unit 41 43, 47, 471 Sept. 2–30 Eithe eras in the Maroon Bells-Snowmass information: fs.usda.gov/whit 44 43 44 Sept. 2–30 Eithe	mit required for some Wilderness. More teriver	LIST A A
see unit 41 43, 47, 471 Sept. 2–30 Eithe -43 -43 Advance reservation camping per areas in the Maroon Bells-Snowmass information; fs.usda.gov/whit Eithe 44 Sept. 2–30 Eithe	mit required for some Wilderness. More teriver	A
 471 Sept. 2–30 Ethe 473 Advance reservation camping per areas in the Maroon Bells-Snowmass information: fs.usda.gov/whit 44 44 Sept. 2–30 Eithe 	mit required for some Wilderness. More teriver	A
44 44 Sept. 2–30 Eithe	r D-E-044-O1-A	A
46 see unit 39		
47 see unit 43		
48 48, 56, 481, 561 Sept. 2–30 Buck	D-M-048-O1-A	A
49 49, 57, 58, Sept. 2–30 Eithe	r D-E-049-O1-A	A
50 50, - 500, Sept. 2–30 Eithe	r D-E-050-O1-A	A
500, 501 See "Land Closures & Use R	estrictions," page 68.	
51 Sept. 2–30 Eithe	r D-E-051-O1-A	A
52, 411, Sept. 2–30 Buck	CD-M-052-O1-A	A
53 Sept. 2–30 Buck		A
54 54 Sept. 2–30 Buck 55 55 Sept. 2–30 Buck		A
56 see unit 48		
58 see unit 49		
59 59, 511, Sept. 2–30 Buck	D-M-059-O1-A	A
60 Sept. 2–30 Buck	a D-M-060-O1-A	A
61 61 Sept. 2–30 Buck	D-M-061-O1-A	A
62 Sept. 2–30 Buck	D-M-062-O1-A	A
63 Sept. 2–30 Buck	CD-M-063-O1-A	A
64, 65 Sept. 2–30 Buck	D-M-064-O1-A	A
65 see unit 64		
66 66 Sept. 2–30 Buck 67 67 Sept. 2–30 Buck		A A
68, 681, Sept. 2–30 Buck		
69 69, 84, 86, 691, 861 Sept. 2–30 Eithe		A
70	C D-M-070-O1-A	A
71 71, 711 Sept. 2–30 Buck	C D-M-071-O1-A	A
72, 73 Sept. 2–30 Buck	C D-M-072-O1-A	A
73 see unit 72		
74 Sept. 2–30 Buck	C D-M-074-O1-A	A
75, 751 Sept. 2–30 Eithe		A
76 76 Sept. 2–30 Buck		A
77, 78, 771 Sept. 2–30 Eithe	r D-E-077-O1-A	A

DEER

ARCHERY — LIMITED LICENSES

SEASON DATES: SEPT. 2-30

-Add-on over-the-counter bear licenses are available for units with this symbol!

See page 66 of the "Bear" section for the available hunts and their hunt codes, and go to **cpw.state.co.us/bearhunts** for the full list of bear hunts broken out by unit and hunt code.

_		e 66 of the "Bea	ar" sectio	n for the availat	
UNIT	VALID GMUs	DATES	SEX	HUNT CODE	LIS
78	see unit 77	,			
		-	Buck		٨
79 80	79, 791 80, 81	Sept. 2–30 Sept. 2–30	Buck Buck	D-M-079-O1-A D-M-080-O1-A	A A
81 82	see unit 80 82	Sept. 2–30	Buck	D-M-082-O1-A	A
	83				
83	private land only	Sept. 2—30	Buck	D-M-083-P1-A	A
84	see unit 69				
85 86	85, 851 Except Bosque del Oso SWA see unit 69	Sept. 2–30	Buck	D-M-085-O1-A	A
87 Plains	87, 88, 89, 90, 95	0-1 1 20	Either	D-E-087-O1-A	A
88 Plains	see unit 87				
89	see unit 87	••••••	••••••		
Plains 90	SCC unit 07				
Plains	see unit 87				
91	91	Oct. 1–28 Nov. 9–30	Either	D-E-091-O1-A	A
Plains		Dec. 15-31			
92 Plains	92	Nov. 9–30 Dec. 15–31 Oct. 1–28 Nov. 9–30 Dec. 15–31 Oct. 1–28	Either	D-E-092-O1-A	A
93 Plains	93, 97, 98, 100	NOV. 9-30	Either	D-E-093-O1-A	A
94 Plains	94, 951	Dec. 15–31 Oct. 1–28 Nov. 9–30	Either	D-E-094-O1-A	A
95		Dec. 15–31			
Plains	see unit 87				
96 Plains	96	Oct. 1–28 Nov. 9–30 Dec. 15–31	Either	D-E-096-O1-A	A
97 Plains	see unit 93	1			
98	see unit 93		•••••••		
Plains	See unit 7.	0ct 1–28			
99 Plains	99	Nov. 9–30 Dec. 15–31	Either	D-E-099-O1-A	ŀ
100	see unit 93				
Plains	see unit 95	0ct. 1–28			
101 Plains	101, 102	Nov. 9–30 Dec. 15–31	Either	D-E-101-O1-A	ŀ
102					
Plains	see unit 10				
103 Plains	103	Oct. 1–28 Nov. 9–30 Dec. 15–31 Oct. 1–28	Either	D-E-103-O1-A	A
104	■104, 105,106	Oct. 1–28 Nov. 9–30	Either	D-E-104-O1-A	A
Plains	,	Dec. 15–31	is advisab	le before applying.	-
	Most land i	s private.		e octore apprynny.	
105 Plains	see unit 10				
106	see unit 10	4			
Plains	see unit it	Oct 1-28			
107 Plains	107	Nov. 9–30 Dec. 15–31	Either	D-E-107-O1-A	ŀ
109 Plains		Dec. 15-31	Either	D-E-109-O1-A	A
110 Plains	118, 119, 123, 124	Oct. 1–28 Nov. 9–Dec. 31	Either	D-E-110-O2-A	A
	see unit 11				
111 Plains					
Plains	112, 113,	0ct. 1–28			
	114, 115,		Either	D-E-112-O2-A	A
Plains 112	114, 115, 120, 121 see unit 11	Nov. 9–Dec. 31	Either	D-E-112-O2-A	A

UNIT	VALID GMUs	DATES	SEX	HUNT CODE	LIST
114 Plains	see unit 1	12			
115 Plains	see unit 1'	12		-	
116 Plains	116, 117	Oct. 1–28 Nov. 9–30 Dec. 15–31	Either	D-E-116-O1-A	A
117	see unit 1				
Plains 118	see unit 1	10			
Plains	see unit 1				
Plains 120	see unit 1				
Plains	see unit 1				
Plains	122, 125,				
	126, 127, NEW	0ct. 1–28			
122 Plains	•129 , 130, 132,	Nov. 9–30	Either	D-E-122-O1-A	A
FIUIIIS	139, NEW 145, 146	Dec. 15—31			
	=129 Land	lowner permission is private.		le before applying.	
123 Plains	see unit 1				
124 Plains	see unit 1	10			
125 Plains	see unit 12	22			
126 Plains	see unit 12	22			
127 Plains	see unit 12	22			
PIUIIIS	■128,	0ct. 1–28	Etab	D E 120 O2 A	
128 Plains	133, 134, 135	Nov. 9–Dec. 31	Littlei		A
	=128 Lana Most land	lowner permission is private.	is advisabl	le before applying.	
129 Plains	see unit 12	22			
130 Plains	see unit 12	22			
131	see unit 1	1			
132 Plains	see unit 12	22			
133 Plains	see unit 12	28			
134 Plains	see unit 12	28			
135 Plains	see unit 12				
136 Plains	136, 141,	Oct. 1–28 Nov. 9–30 Dec. 15–31	Either	D-E-136-O1-A	A
137	NEW	0ct. 1–28			
Plains	137, 138, 143, 144	Nov. 9–30 Dec. 15–31	Either	D-E-137- O 1-A	A
138 Plains	see unit 1	37			
139	see unit 12	2			
140 141	140	sept. 2-50	Buck	D-M-140-O1-A	A
Plains					
Plains		Oct. 1–Nov. 30 Dec. 15–31	Either	D-F-145-O5-A	A
Plains 144	see unit 1				
Plains 145					
Plains					
146 Plains 147	see unit 12	-			
Plains	see unit 13	36			

the full		r hunts broker	l out by u	init and hunt co	de.
UNIT	VALID GMUs	DATES	SEX	HUNT CODE	LIST
161	see unit 6				
171	see unit 6				
181	see unit 18				
191 201	see unit 7 201	Sept. 2–30	Buck	D-M-201-O1-A	Δ
211	see unit 11				
-	see unit 3				
231	see unit 11		-		
	see unit 4 see unit 35	5		-	
371	see unit 18				
391 :	■391, ■461 ■ 391, 461	Sept. 2–30 Landowner perm Nost land is privat	Either ission is ad e.		A
411	see unit 52	2			
421	see unit 41				
441	see unit 3				
444 461	444	Sept. 2–30	Either	D-E-444-O1-A	A
1	see unit 39		-		
471 481	see unit 43 see unit 48	3		•	
500	see unit 50				
501	see unit 50		-		
511 521	see unit 59	!		•	
551	see unit 52 551	2 Sept. 2–30	Buck	D-M-551-O1-A	Α
561	see unit 48	3	. Dack		
581	see unit 49)			
591 681	see unit 59 see unit 68	}			
682	see unit 68	<u>}</u>			
691 711	see unit 69 see unit 71				
741	741	Sept. 2–30	Either	D-E-741-O1-A	A
751	see unit 75	5			
771	see unit 77				
791	see unit 79)			
851	del Oso SWA	Sept. 2—30	Buck	D-M-085-O1-A	A
	851 Bosque del Oso SWA only	Sept. 2–30	Buck	D-M-851-O1-A	A
				•	
861 951	see unit 69	1			

2022 COLORADO BIG GAME HUNTING: DEER

MUZZLELOADER — LIMITED LICENSES

SEASON DATES: SEPT. 10-18

Add-on over-the-counter bear licenses are available for units with this symbol!

See page 66 of the "Bear" section for the available hunts and their hunt codes, and go to cpw.state.co.us/bearhunts for the full list of bear hunts broken out by unit and hunt code.

		e 66 of the "B	sear sect	tion for the availar	bie nu
UNIT	VALID GMUs	DATES	SEX	HUNT CODE	LIST
1 2	1 2	Sept. 10–18 Sept. 10–18	Buck Buck +	D-M-001-O1-M D-M-002-O1-M	A A
3	3, 4, 5, 14,		Buck	D-M-003-O1-M	A
	214, 301, 441	Sept. 10–18	Doe	D-F-003-O1-M	A
•		, 14, 214 and 44 hits 3 and 301 a		I for add-on bear ee page 66.	
4	see unit 3				
5	SCC unit S				
5	see unit 3				
6 	6, 16, 17, 161, 171	Sept. 10—18	Buck	D-M-006-O1-M	A
7	7, 8, 9, 19,	Sept. 10–18	Buck	D-M-007-O1-M	A
8	191 see unit 7		Doe	D-F-007-O1-M	A
9	see unit 7				
10	10	Sept. 10–18	Buck	D-M-010-O1-M	A
11	11, 13, 22, 131, 211, 231 and	Sept. 10–18	Buck	D-M-011-O1-M	A
.	private land in 12, 23, 24	5cpt. 10 10	Doe	D-F-011-O1-M	A
	Units 12, on bear lice	13, 22, 23, 24, anses Il nits 11	131 and 2 and 211	231 are valid for add- are not. See page 66.	
	11, 13, 22,	inses. Onics i i		are not. See page oo.	
	131, 211, 231	Sept. 10—18	Buck	D-M-011-O1-M	A
12	and private				
	<i>land in</i> 12, 23, 24		Doe	D-F-011-O1-M	A
÷.,	 Units 12, on bear lice 	13, 22, 23, 24, enses. Units 11	131 and 2 and 211	231 are valid for add- are not. See page 66.	
	12, = 23,	Sept. 10–18	Buck	D-M-012-O1-M	A
	■24 ■ 23 N of W		Doe Dof north fo	D-F-012-O1-M ork of White River.	A
13	see unit 11			-	
14	see unit 3	-		-	
15			Buck	D-M-015-O1-M	A
	15	Sept. 10–18	Doe	D-F-015-O1-M	В
16	see unit 6	1	•		
17 ***	see unit 6				
18	18, 27, 28,	Comt 10 10	Buck	D-M-018-O1-M	А
**	371	Sept. 10–18	Doe	D-F-018-O1-M	В
19 20	see unit 7 20	Sept. 10–18	Buck	D-M-020-O1-M	A
20	20	Jept. 10-10	Doe	D-F-020-O1-M	В
*	21, 30	Sept. 10—18	Buck	D-M-021-O1-M	A
22	see unit 11				

d their	hunt code	s, and go to	cpw.sta	ate.co.us/bear	hunt
UNIT	VALID GMUs	DATES	SEX	HUNT CODE	LIST
	11, 13, 22, 131, 211, 231		Buck	D-M-011-O1-M	A
23	and private land in 12, 23, 24	Sept. 10–18	Doe	D-F-011-O1-M	A
	 Units 12, on bear lice 	13, 22, 23, 24, nses. Units 11		231 are valid for add- are not. See page 66.	
	12, ∎23, ∎24	Sept. 10–18	Buck Doe	D-M-012-O1-M D-F-012-O1-M	A
		hite River; 24 N	of north f	ork of White River.	
	■23, ■24	Sept. 10–18	Buck Doe	D-M-023-O1-M D-F-023-O1-M	A
24	=23 S of W	hite River; 24 S	of north fo	rk of White River.	
24	see unit 23				
25	25, 26	Sept. 10–18	Buck	D-M-025-O1-M	Α
	23, 20	Sept. 10–16	Doe	D-F-025-O1-M	В
26	see unit 25				
27	see unit 18			-	
28	see unit 18				
29	29	Sept. 10–18	Buck Doe	D-M-029-O1-M D-F-029-O1-M	A B
30	see unit 21		Doc	<u> </u>	
31	31, 32	Sept. 10–18	Buck	D-M-031-O1-M	A
32	see unit 31				
33	33	Sept. 10—18	Buck	D-M-033-O1-M	A
*		Sept. 10-10	Doe	D-F-033-O1-M	В
34 (1)	34	Sept. 10—18	Buck	D-M-034-O1-M	A
*			Doe	D-F-034-O1-M	В
35	35, 36, 45, 361	Sept. 10—18	Buck Doe	D-M-035-O1-M D-F-035-O1-M	A B
36	see unit 35				
37	see unit 18				
38	38	Sept. 10—18	Buck Doe	D-M-038-O1-M D-F-038-O1-M	A B
39	■39, ■46	Sept. 10—18	Buck	D-M-039-O1-M	Α
			Doe & Use Rest	D-F-039-O1-M rictions," page 68.	A
40	= 40	Sept. 10–18 wner permissio	Buck	D-M-040-O1-M ble before applying.	A
41	41, 42, 421	Sept. 10–18	Buck	D-M-041-O1-M	A
42	see unit 41		Doe	D-F-041-O1-M	В
	43, 47,				
	471 youth only	Sept. 10—18	Doe	D-F-043-K1-M	В
= 43	43, 47, 471	Sept. 10–18	Buck Doe	D-M-043-O1-M D-F-043-O1-M	A B
	areas in the	Maroon Bells-S Si fs.usda.g	nowmass	mit required for some Wilderness. More teriver	

NIT	VALID		nourby				
	GMUs	DATES	SEX	HUNT CODE	LIST		
44	44	Sont 10 10	Buck	D-M-044-O1-M	A		
	44	Sept. 10–18	Doe	D-F-044-O1-M	В		
45	see unit 35	<u>j</u>			ļ		
46							
	see unit 39						
47							
47		see unit 43					
48	48, 56,	Sept. 10—18	Buck	D-M-048-O1-M	A		
	481, 561		Doe	D-F-048-O1-M	A		
49	49, 57, 58,	Sept. 10—18	Buck	D-M-049-O1-M	A		
50			Doe	D-F-049-O1-M	A		
50	50, = 500, = 501	Sept. 10-18	Buck	D-M-050-O1-M	Α		
		Soo "Land Clocu	rac & Uca D	estrictions," page 68.			
51	= 300, 301	See Lunu Closul					
111	51	Sept. 10—18	Buck	D-M-051-O1-M	A		
	71	5ept. 10-10	Doe	D-F-051-O1-M	Α		
52					-		
	52, 411,	Sept. 10—18	Buck	D-M-052-O1-M	Α		
	521	Jept. 10-10	DUCK	D IN 052-01-IVI	Λ		
53					-		
	53	Sept. 10—18	Buck	D-M-053-O1-M	Α		
	55	Sept. 10-10	DUCK		A		
54	54	Sept. 10–18	Buck	D-M-054-O1-M	٨		
54 55		Sept. 10–18 Sept. 10–18	Buck	D-M-055-O1-M	A		
	55	-	DUCK		A		
56 57	see unit 48						
57 58	see unit 49				-		
	59, 511,		Buck	D-M-059-01-M	٨		
59		Sept. 10-18		D-M-059-O1-M	A		
60	591		Doe	D-F-059-O1-M	A		
60	60	Cont 10 10	Duck	D M 060 01 M	٨		
	60	Sept. 10—18	Buck	D-M-060-O1-M	A		
(1	61	Cont 10 10	Duele	D M 0(1 01 M	٨		
61	61	Sept. 10–18	Buck	D-M-061-O1-M	A		
62	63	Cont 10 10	Duale	D M 062 01 M	٨		
	62	Sept. 10—18	Buck	D-M-062-O1-M	A		
~					<u> -</u>		
63	()	C	D. I	D M ACO OA H			
	63	Sept. 10–18	Buck	D-M-063-O1-M	A		
64	(1. (5	C	D. I	D M ACL OL V			
	64, 65	Sept. 10–18	Buck	D-M-064-O1-M	A		
~					-		
65							
	see unit 64	ł					
	66	Cont 10 10	Duele	D M OCC O1 M	٨		
66	66	Sept. 10-18	Buck	D-M-066-O1-M	A		
67	67	Sept. 10–18	Buck	D-M-067-O1-M	A		
68	68,681,	Sept. 10—18	Buck	D-M-068-O1-M	Α		
	682				<u>_</u>		
69	69, 84, 86,	Sept. 10–18	Buck	D-M-069-O1-M	A		
	691, 861		Doe	D-F-069-O1-M	A		
70	70	C	D 1	D 11 070 C 1 1			
1	70	Sept. 10–18	Buck	D-M-070-O1-M	A		
74					1		
	:				1		
	71 744	C	D. 1	D M 071 01 11			
	71, 711	Sept. 10—18	Buck	D-M-071-O1-M	Α		
	71, 711	Sept. 10–18	Buck	D-M-071-O1-M	A		
		Sept. 10–18 Sept. 10–18		D-M-071-O1-M D-M-072-O1-M	A A		
72							
72	72,73	Sept. 10–18					
72		Sept. 10–18					
72	72,73	Sept. 10–18					
72	72, 73 see unit 72	Sept. 10–18	Buck	D-M-072-O1-M	A		
72	72,73	Sept. 10–18	Buck				
72	72, 73 see unit 72	Sept. 10–18	Buck	D-M-072-O1-M	A		
72	72, 73 see unit 72 74	Sept. 10–18 Sept. 10–18	Buck	D-M-072-O1-M	A		
72 73	72, 73 see unit 72 74	Sept. 10–18	Buck Buck Buck	D-M-072-O1-M D-M-074-O1-M D-M-075-O1-M	A A A		
72 73 74 75	72, 73 see unit 72 74 75, 751	Sept. 10–18 Sept. 10–18 Sept. 10–18	Buck Buck Buck Doe	D-M-072-O1-M D-M-074-O1-M	A		
72 73 74 75	72, 73 see unit 72 74 75, 751	Sept. 10–18 Sept. 10–18	Buck Buck Buck	D-M-072-O1-M D-M-074-O1-M D-M-075-O1-M	A A A		
	72, 73 see unit 72 74 75, 751 76	Sept. 10–18 Sept. 10–18 Sept. 10–18 Sept. 10–18 Sept. 10–18	Buck Buck Buck Buck Doe Buck	D-M-072-O1-M D-M-074-O1-M D-M-075-O1-M D-F-075-O1-M D-M-076-O1-M	A A A A A		
72 73 74 75 76	72, 73 see unit 72 74 75, 751 76 77, 78,	Sept. 10–18 Sept. 10–18 Sept. 10–18 Sept. 10–18 Sept. 10–18	Buck Buck Buck Doe Buck Buck	D-M-072-O1-M D-M-074-O1-M D-M-075-O1-M D-F-075-O1-M D-M-076-O1-M D-M-077-O1-M	A A A A A A		
72 73 74 75 76	72, 73 see unit 72 74 75, 751 76	Sept. 10–18 Sept. 10–18 Sept. 10–18	Buck Buck Buck Buck Doe Buck	D-M-072-O1-M D-M-074-O1-M D-M-075-O1-M D-F-075-O1-M D-M-076-O1-M	A A A A A		
72 73 74 75 76	72, 73 see unit 72 74 75, 751 76 77, 78,	Sept. 10–18 Sept. 10–18 Sept. 10–18 Sept. 10–18 Sept. 10–18	Buck Buck Buck Doe Buck Buck	D-M-072-O1-M D-M-074-O1-M D-M-075-O1-M D-F-075-O1-M D-M-076-O1-M D-M-077-O1-M	A A A A A A		
72 73 74 75 76 77 78	72, 73 see unit 72 74 75, 751 76 77, 78, 771	Sept. 10–18 Sept. 10–18 Sept. 10–18 Sept. 10–18 Sept. 10–18 Sept. 10–18	Buck Buck Buck Doe Buck Buck	D-M-072-O1-M D-M-074-O1-M D-M-075-O1-M D-F-075-O1-M D-M-076-O1-M D-M-077-O1-M	A A A A A A		
72 73 74 74 75 76 77	72, 73 see unit 72 74 75, 751 76 77, 78,	Sept. 10–18 Sept. 10–18 Sept. 10–18 Sept. 10–18 Sept. 10–18 Sept. 10–18	Buck Buck Buck Doe Buck Buck	D-M-072-O1-M D-M-074-O1-M D-M-075-O1-M D-F-075-O1-M D-M-076-O1-M D-M-077-O1-M	A A A A A A		
	72, 73 see unit 72 74 75, 751 76 77, 78, 771 see unit 77	Sept. 10–18 Sept. 10–18 Sept. 10–18 Sept. 10–18 Sept. 10–18	Buck Buck Buck Doe Buck Buck Doe	D-M-072-O1-M D-M-074-O1-M D-M-075-O1-M D-F-075-O1-M D-M-076-O1-M D-M-077-O1-M	A A A A A A A		

MUZZLELOADER — LIMITED LICENSES

SEASON DATES: SEPT. 10-18

Add-on over-the-counter bear licenses are available for units with this symbol!

See page 66 of the "Bear" section for the available hunts and their hunt codes, and go to cpw.state.co.us/bearhunts for the full list of bear hunts broken out by unit and hunt code.

	VALID		cui sec			
UNIT	GMUs	DATES	SEX	HUNT CODE	LIST	
80	80, 81	Sept. 10—18	Buck	D-M-080-O1-M	А	
81	see unit 80					
82	82	Sept. 10–18	Buck	D-M-082-O1-M	A	
83	83 private land only	Sept. 10—18	Buck	D-M-083-P1-M	A	
84	see unit 69					
85	85, 851 Except Bosque del Oso SWA	Sept. 10–18	Buck	D-M-085-O1-M	A	
86	see unit 69					
87	87, 88, 89,	0ct. 8–16	Buck	D-M-087-O2-M	A	
Plains 88	90, 95		Doe	D-F-087-O2-M	A	
Plains	see unit 87					
89	see unit 87			-		
Plains 90	See unit of					
Plains	see unit 87					
91	91	0ct. 8–16	Buck	D-M-091-O2-M	Α	
Plains	21	000.0-10	Doe	D-F-091-O2-M	A	
92 Plains	92	0ct. 8–16	Buck Doe	D-M-092-O2-M D-F-092-O2-M	A	
93	93, 97, 98,		Buck	D-M-093-O2-M	A	
Plains	100	0ct. 8–16	Doe	D-F-093-O2-M	A	
94	94	0ct. 8–16	Buck	D-M-094-O2-M	A	
Plains			Doe	D-F-094-O2-M	A	
95 Plains	see unit 87					
96	06	0 + 0 10	Buck	D-M-096-O2-M	А	
Plains	96	0ct. 8–16	Doe	D-F-096-O2-M	A	
97	see unit 93					
Plains 98						
Plains	see unit 93					
99	99	0ct. 8–16	Buck	D-M-099-O2-M	Α	
Plains	,,	000.0-10	Doe	D-F-099-O2-M	A	
100 Plains	see unit 93					
101	101 100	0.0.1/	Buck	D-M-101-O2-M	Α	
Plains	101, 102	0ct. 8–16	Doe	D-F-101-O2-M	A	
102	see unit 10	1				
Plains 103	See ante ro		Buck	D-M-103-O2-M	٨	
Plains	103	0ct. 8–16	Doe	D-F-103-O2-M	A	
	= 104,	0ct. 8–16	Buck	D-M-104-O2-M	A	
104	105, 106 UCL 8-16 Doe D-F-104-O2-M					
Plains	•104 Landowner permission is advisable before applying. Most land is private.					
105		•••••••••••••••••••••••••••••••••••••••				
Plains	see unit 10	4				
106	see unit 10	4				
Plains						
107	107, 112, 113, 114,		Buck	D-M-107-O2-M	А	
Plains	115, 120,	0ct. 8–16	D	D E 107 OD M		
	121		Doe	D-F-107-O2-M	A	
109	109	0ct. 8–16	Buck	D-M-109-O2-M	A	
Plains			Doe	D-F-109-O2-M	A	
110	110, 111, 118, 119,	0ct. 8–16	Buck	D-M-110-O2-M	A	
Plains	123, 124	000.0 10	Doe	D-F-110-O2-M	А	
111		<u>.</u> ۵		•		
Plains	see unit 110					
112 Plains	see unit 10	17				
Plains 113		-				
Plains	see unit 10	/				
114	see unit 10	17				
Plains 115	SCC unit IV/					
Plains	see unit 107					
116	116 117	0ct. 8–16	Buck	D-M-116-O2-M	Α	
Plains	116, 117	000.0-10	Doe	D-F-116-O2-M	Α	
117 Plains	see unit 116					
118	coo u=:+ 11	0				
Plains	see unit 11	v				

UNIT	VALID GMUs	DATES	SEX	HUNT CODE	LIST	
119 Plains	see unit 110					
120 Plains	see unit 107					
121	see unit 10	17	-			
Plains	122, 125,					
	126, 127, NEW					
122 Plains	•129 , 130, 132,	0ct. 8–16	Buck	D-M-122-O2-M	А	
	139,					
	NEW 145, 146					
	•129 Landowner permission is advisable before applying. Most land is private.					
123 Plains	see unit 11	0		.		
124 Plains	see unit 11	0				
125 Plains	see unit 12	2				
126 Plains	see unit 12	2	•			
127	see unit 12	2	•			
Plains	1 28.		Buck	D-M-128-O2-M	A	
128	133, 134, 135, 136,	0ct. 8–16				
Plains	141, 147		Doe	D-F-128-O2-M	A	
	128 Land Most land i	owner permissi s private.	on is advis	able before applying.		
129 Plains	see unit 12	-				
130	see unit 122					
Plains 131				•		
*	see unit 11					
132 Plains	see unit 12	2				
133 Plains	see unit 12					
134 Plains	see unit 12	.8	•	-		
135 Plains	see unit 12					
136	see unit 12	8	•	-		
Plains 137	NEW		Buck	D-M-137-O2-M	A	
Plains	137, 138, 143, 144	0ct. 8–16	Doe	D-F-137-O2-M	A	
138 Plains	see unit 13	7				
	see unit 122					
140	140 Sept. 10–18 Buck D-M-140-O1-M					
Plains	see unit 12			-		
142 Plains	142	0ct. 8–16	Buck Doe	D-M-142-O2-M D-F-142-O2-M	A A	
143 Plains	see unit 13					
144 Plains	see unit 137					
145 Plains	see unit 12	2				
146	see unit 12	2				
Plains 147						
Plains 161	see unit 128					
	see unit 6			_		
171	see unit 6	•		•		
	SEE UIIILO					

ne tuli		THUILS DIOKE	nourby	unit and nunt co	ue.
UNIT	VALID GMUs	DATES	SEX	HUNT CODE	LIST
181	see unit 18				
191 201 211		Sept. 10–18	Buck	D-M-201-O1-M	A
214	see unit 11 see unit 3				
231	see unit 11				
361 371	see unit 18				
			Buck	D-M-391-O1-M	A
391	■461 ■ 391, 461	Landowner peri	Doe nission is a		A
411	<i>applying. N</i> see unit 52	lost land is priva	ite.		
421	see unit 41				
441	see unit 3				
444	444	Sept. 10–18	Buck Doe	D-M-444-O1-M D-F-444-O1-M	A B
461	see unit 39				
471 481	see unit 43				-
500	see unit 48 see unit 50				
501		Sept. 10–18		D-M-050-O1-M	A
	= 501	Sept. 10–18 See "Land Closur	Doe res & Use R	D-F-501-O1-M estrictions," page 68.	A
511 521					
551			Buck	D-M-551-O1-M	A
561 581	see unit 48 see unit 49				-
591	see unit 59				
681 682	see unit 68	•••••••••••••••••••••••••••••••••••••••			
691	see unit 68 see unit 69				
	see unit 71				
741		Sept. 10–18	Buck Doe	D-M-741-O1-M D-F-741-O1-M	A A
751	see unit 75				
771	see unit 77				
791	see unit 79 85, 851				
851		Sept. 10–18	Buck	D-M-085-O1-M	A
	Bosque del Oso SWA only	Sept. 10–18	Buck	D-M-851-O1-M	A
	see unit 69		Ruck	D.M.051 O2 M	Δ
951 Plains	951	0ct. 8–16	Doe	D-M-951-O2-M D-F-951-O2-M	A
			200	2. 201 02 //	

REMEMBER: Hunters can hunt with archery equipment during any rifle season. They must wear fluorescent orange or pink during first, second, third or fourth rifle seasons

REM	EMBER: H	unters can hur	nt with	archery equipn	nent du	
UNIT	VALID GMUs	DATES	SEX	HUNT CODE	LIST	
1	1	Oct. 29–Nov. 6	Buck	D-M-001-O2-R	A	
		Nov. 12–18 Oct. 29–Nov. 6	Buck + Buck +		AA	
2	2	Nov. 12–18	Buck +		A	
		Oct. 29–Nov. 6	Buck	D-M-003-O2-R	A	
		UCL. 29-NUV. 0	Doe	D-F-003-O2-R	Α	
	3, 301	Nov. 12–18	Buck		A	
			Doe	D-F-003-O3-R	A	
	3, 4, 5, 14,	Nov. 23–27	Buck	D-M-003-O4-R	A	
3	5, 4, 5, 14, 214, 301, 441	Oct. 29–Nov. 6	Either	D-E-003-P2-R	A	
	private land only	Nov. 12–18	Either	D-E-003-P3-R	A	
	3, 301 private land only	Nov. 23–27	Either	D-E-003-P4-R	A	
		Oct. 29–Nov. 6	Buck Doe	D-M-004-O2-R D-F-004-O2-R	A	
	4, 14, 214,		Buck	D-M-004-O2-R	AA	
	441	Nov. 12–18	Doe		A	
		Nov. 23–27	Buck	D-M-004-O4-R	A	
	∎4	Nov. 23–27	Doe		A	
				on E by Moffat CR		
4		ffat CR 38; on W b	y Colo. 1	3//89.		
7	3, 4, 5, 14, 214, 301, 441	Oct. 29–Nov. 6	Either	D-E-003-P2-R	A	
	private land only	Nov. 12–18	Either	D-E-003-P3-R	A	
	4, 441 private land only	Nov. 23–27	Either	D-E-004-P4-R	A	
		Oct. 29–Nov. 6	Buck		A	
	-		Doe		A	
	5	Nov. 12–18	Buck		A	
		Nov. 23–27	Doe Buck	D-F-005-O3-R D-M-005-O4-R	AA	
	3, 4, 5, 14,	Oct. 29–27	Either		A	
5	214, 301, 441 <i>private land</i>					
	only 5	Nov. 12–18	Either	D-E-003-P3-R	A	
	private land only	Nov. 23–27	Either	D-E-005-P4-R	A	
	■6, ■7 Rawah Wilderness	Sept. 10—18 <i>Early</i>	Buck	D-M-006-E1-R	A	
	=6 above 10,0	000 ft.; 7 within Ra	wah Wild	derness only.		
6		Sept. 29–Oct. 7	Buck	D-M-006-E2-R	A	
	6	<i>Early</i> Oct. 29–Nov. 6	Buck	D-M-006-O2-R	A	
		Nov. 12–18	Buck	D-M-006-O2-R	A	
	6, 16, 17, 161, 171	Nov. 23–27	Buck	D-M-006-O4-R	A	
	■6, ■7 Rawah Wildernes	Sept. 10—18 <i>Early</i>	Buck	D-M-006-E1-R	А	
		200 ft.; 7 within Ra	wah Wild	derness only.		
7		Oct. 29–Nov. 6	Buck	D-M-007-O2-R	Α	
	7.0	SCL 27 NOV. 0	Doe	D-F-007-O2-R	A	
	7,8	Nov. 12–18	Buck	D-M-007-O3-R	A	
		Nov. 23–27	Doe Buck	D-F-007-O3-R D-M-007-O4-R	A A	
8	see unit 7	1101.23-21	DUCK	9 m 007-04-K		
	see unit /	Oct. 29–Nov. 6	Doe	D-F-009-O2-R	A	
	■ 9, 19, 191	Nov. 12–18	Doe	D-F-009-O3-R	A	
		Dec. 3–17 <i>Late</i>	Doe	D-F-009-L1-R	А	
9	= 9	Oct. 29-Nov. 30*	Buck	D-M-009-L1-R	В	
,	= 9	Late				
	private land only	Sept. 1–Nov. 30	Doe	D-F-009-P5-R	В	
	I Landowne Most land is p	er permission is ad private.	visable b	etore applying.		

UNIT	VALID GMUs	DATES	SEX	HUNT CODE	LIST
		Oct. 29–Nov. 6	Buck	D-M-010-O2-R	A
10	10	Nov. 12–18	Buck	D-M-010-O3-R	Α
	11 211	Oct. 29–Nov. 6	Buck	D-M-011-O2-R	A
			Doe	D-F-011-O2-R D-M-011-O3-R	A A
	11, 211	Nov. 12–18	Buck Doe	D-F-011-O3-R	A
		Nov. 23–27	Buck	D-M-011-O4-R	A
	■ 11	Nov. 23–27	Doe	D-F-011-S4-R	Α
		e area bounded or			
		by Deception Cree 7); on S by Moffat			
11		e Gulch Rd., Moffa			
	Little Snake H	liver.			
	11, 12, 13,	Oct. 29–Nov. 6	Either	D-E-011-P2-R	Α
	22, 23, 24, 211				
	private land	Nov. 12–18	Either	D-E-011-P3-R	Α
	only	1101.12-10	LIUIEI	D-E-011-L2-V	А
	11, 211				
	private land	Nov. 23–27	Either	D-E-011-P4-R	A
	only 12, 24, 25,				
	26, 231	Sept. 3–11	D		
	Flattops	Early	Buck	D-M-012-E1-R	A
	Wilderness		Duck	D-M-012-O2-R	^
		Oct. 29–Nov. 6	Buck Doe	D-F-012-O2-R	A A
	12, 13, 23, 24	Nov 12 10	Buck	D-M-012-O3-R	A
	23, 24	Nov. 12–18	Doe	D-F-012-O3-R	A
12	11 17 17	Nov. 23–27	Buck	<u>D-M-012-O4-R</u>	A
	11, 12, 13, 22, 23, 24,	Oct. 29–Nov. 6	Either	D-E-011-P2-R	А
	211				
	private land	Nov. 12–18	Either	D-E-011-P3-R	Α
	<i>only</i> 12, 13,				
	23, 24		E.J.		
	private land	Nov. 23–27	Either	D-E-012-P4-R	A
	only		Duali		٨
	12, 13, 23, 24	Oct. 29–Nov. 6	Buck Doe	D-M-012-O2-R D-F-012-O2-R	A A
		Nau 12 10	Buck	D-M-012-O3-R	A
		Nov. 12–18	Doe	D-F-012-O3-R	A
		Nov. 23–27	Buck	<u>D-M-012-O4-R</u>	A
	11, 12, 13, 22, 23, 24,	Oct. 29–Nov. 6	Either	D-E-011-P2-R	А
13	211				
	private land	Nov. 12–18	Either	D-E-011-P3-R	А
	only				
	12, 13, 23, 24				
	private land	Nov. 23–27	Either	D-E-012-P4-R	A
	only				
	14, 16, 161 <i>Mt. Zirkel</i>	Sept. 10–18	Buck	D-M-014-E1-R	A
	Wilderness	Early	DUCK	U-INI-014-E1-K	А
		Oct. 29–Nov. 6	Buck	D-M-004-O2-R	А
	4, 14, 214,	000.27 -1100.0	Doe	D-F-004-O2-R	A
	441	Nov. 12–18	Buck Doe	D-M-004-O3-R D-F-004-O3-R	A A
14		Nov. 23–27	Buck	D-M-004-O4-R	A
	3, 4, 5, 14,				
	214, 301,	Oct. 29–Nov. 6	Either	D-E-003-P2-R	A
	441 privato land				
	private land only	Nov. 12–18	Either	D-E-003-P3-R	A
		a	Buck	D-M-015-O2-R	А
		Oct. 29–Nov. 6	Doe	D-F-015-O2-R	B
	15	Nov. 12–18	Buck	D-M-015-O3-R	Α
15			Doe Buck	D-F-015-O3-R D-M-015-O4-R	B
	15	Nov. 23–27			A
	private land	Oct. 29–Nov. 6	Either	D-E-015-P2-R	A
	only	Nov. 12–18	Either	D-E-015-P3-R	А

ing firs	st, second, t	hird or fourth	rifle se	asons.	
UNIT	VALID GMUs	DATES	SEX	HUNT CODE	LIST
	14, 16, 161 Mt. Zirkel Wilderness	Sept. 10—18 <i>Early</i>	Buck	D-M-014-E1-R	A
16	16	Sept. 29–Oct. 7 <i>Early</i> Oct. 29–Nov. 6	Buck Buck	D-M-016-E1-R D-M-016-O2-R	A A
	6, 16, 17,	Nov. 12–18 Nov. 23–27	Buck Buck	D-M-016-O3-R D-M-006-O4-R	A
	161, 171	Sept. 29–Oct. 7 Early	Buck	D-M-017-E1-R	A
17	17	Oct. 29–Nov. 6 Nov. 12–18	Buck Buck	D-M-017-O2-R D-M-017-O3-R	A A
	6, 16, 17, 161, 171	Nov. 23–27	Buck Buck	D-M-006-O4-R D-M-018-O2-R	A A
•	18, 28, 37, 371	Oct. 29–Nov. 6 Nov. 12–18	Doe Buck	D-F-018-O2-R D-M-018-O3-R	B A
10	571	Nov. 23–27	Doe Buck	D-F-018-O3-R D-M-018-O4-R	B A
18	18, 27, 28, 37, 181, 371	Oct. 29–Nov. 6	Either	D-E-018-P2-R	A
	private land only	Nov. 12–18	Either	D-E-018-P3-R	A
	0 10 101	Oct. 29–Nov. 6 Nov. 12–18	Doe Doe	D-F-009-O2-R D-F-009-O3-R	A A
10	■ 9, 19, 191	Dec. 3–17 Late	Doe	D-F-009-L1-R	A
19	10 101	Oct. 29–Nov. 6 Nov. 12–18	Buck Buck	<u>D-M-019-O2-R</u> D-M-019-O3-R	A A
	19, 191 •9 Landown Most land is j	Nov. 23–27 er permission is ad		D-M-019-O4-R efore applying.	A
	iniost and is j	Oct. 29–Nov. 6	Buck		A
	20	Nov. 12–18	Doe Buck Doe	D-F-020-O2-R D-M-020-O3-R D-F-020-O3-R	B A B
20		Nov. 23–27	Buck Doe	D-M-020-O4-R D-F-020-O4-R	A B
	20 private land only	Oct. 29–Nov. 30* Sept. 1–Nov. 30	Buck Doe	D-M-020-P5-R D-F-020-P5-R	A B
21	21	Oct. 29–Nov. 6	Buck	D-M-021-O2-R	A
		Nov. 12—18 Oct. 29—Nov. 6	Buck + Buck Doe	D-M-021-O3-R D-M-022-O2-R D-F-022-O2-R	A A A
	22	Nov. 12–18	Buck Doe	D-M-022-O3-R D-F-022-O3-R	A A
22	11, 12, 13, 22, 23, 24, 211	Nov. 23–27 Oct. 29–Nov. 6	<u>Buck</u> Either	<u>D-M-022-O4-R</u> D-E-011-P2-R	A A
	private land only	Nov. 12–18	Either	D-E-011-P3-R	A
	12.15	Oct. 29–Nov. 6	Buck Doe	D-M-012-O2-R D-F-012-O2-R	A A
	12, 13, 23, 24	Nov. 12–18	Buck Doe	D-M-012-O3-R	A
		Nov. 23–27	Buck	D-F-012-O3-R D-M-012-O4-R	A A
23	11, 12, 13, 22, 23, 24, 211	Oct. 29–Nov. 6	Either	D-E-011-P2-R	A
	private land only	Nov. 12–18	Either	D-E-011-P3-R	A
	12, 13, 23, 24 private land only	Nov. 23–27	Either	D-E-012-P4-R	A

UNIT	VALID	DATES	SEX	HUNT CODE	LIST
	GMUs 12, 24, 25,				
	26, 231 Flattops Wilderness	Sept. 3–11 <i>Early</i>	Buck	D-M-012-E1-R	A
	12, 13,	Oct. 29–Nov. 6	Buck Doe	D-M-012-O2-R D-F-012-O2-R	A A
	23, 24	Nov. 12–18	Buck	D-M-012-O3-R	A
		Nov. 23–27	Doe Buck	D-F-012-O3-R D-M-012-O4-R	A A
24	11, 12, 13, 22, 23, 24, 211	Oct. 29–Nov. 6	Either	D-E-011-P2-R	A
	private land only	Nov. 12—18	Either	D-E-011-P3-R	A
	12, 13, 23, 24 private land only	Nov. 23–27	Either	D-E-012-P4-R	A
	12, 24, 25, 26, 231 Flattops Wilderness	Sept. 3—11 <i>Early</i>	Buck	D-M-012-E1-R	A
		Oct. 29–Nov. 6	Buck	D-M-025-O2-R	Α
25	25, 26		Doe Buck	D-F-025-O2-R D-M-025-O3-R	B A
	23, 20	Nov. 12–18	Doe	D-M-025-O3-R D-F-025-O3-R	B
		Nov. 23–27	Buck	D-M-025-O4-R	Ā
	25, 26	Oct. 29–Nov. 6	Either	D-E-025-P2-R	A
	private land	Nov. 12–18	Either	D-E-025-P3-R	Α
76	only	1100.12-10	LIUIEI	D-E-023-F3-N	A
26	see unit 25		Buck	D-M-027-O2-R	A
		Oct. 29–Nov. 6	Doe	D-F-027-O2-R	В
	27, 181	Nov. 12–18	Buck	D-M-027-O3-R	Α
		Nov. 23–27	Doe Buck	D-F-027-O3-R D-M-027-O4-R	B A
27	18, 27, 28, 37, 181, 371	Oct. 29–Nov. 6	Either	D-E-018-P2-R	A
- 20	private land only	Nov. 12–18	Either	D-E-018-P3-R	A
28	see unit 18		Buck	D-M-029-O2-R	A
		Oct. 29–Nov. 6	Doe	D-F-029-O2-R	B
	29	Nov. 12–18	Buck	D-M-029-O3-R	Α
	27	100.12-10	Doe	D-F-029-O3-R	В
29		Nov. 23–27	Buck Doe	D-M-029-O4-R D-F-029-O4-R	A B
	29	Oct. 29–Nov. 30*	Buck	D-M-029-P5-R	B
	private land		DUCK		-
	only	Sept. 1–Nov. 30	Doe Buck	D-F-029-P5-R D-M-030-O2-R	C A
30	30	Oct. 29–Nov. 6	Doe	D-F-030-O2-R	В
50	50	Nov. 12–18	Buck	D-M-030-O3-R	A
		Oct. 29–Nov. 6	Doe Buck	D-F-030-O3-R D-M-031-O2-R	B A
	31, 32	Nov. 12–18	Buck	D-M-031-O2-R D-M-031-O3-R	A
31	31, 32	Oct. 29–Nov. 6	Buck	D-M-031-P2-R	A
	private land			D-M-031-P3-R	A
22	only	Nov. 12–18	Buck	א-ניי-וערט	м
32	see unit 31	Oct. 29–Nov. 6	Buck	D-M-033-O2-R	A
	33	Nov. 12–18	Buck	D-M-033-O3-R	A
		Nov. 23–27	Buck	D-M-033-O4-R	Α
	33	Oct. 29-Nov. 6	Buck	D-M-033-P2-R	A
		Nov. 12–18 Dec. 1–	Buck	D-M-033-P3-R	A
33	only	Jan. 31, 2023 <i>Late</i>	Doe	D-F-033-P5-R	В
	only	Aug. 15— Jan. 31, 2023 <i>Late</i>	Doe	D-F-033-P6-R	В
		only in area bound by Elk Creek; on S b Colo, 325			
					l

UNIT	VALID	DATES	SEX	HUNT CODE	LIST		
		Oct. 29–Nov. 6		D-M-034-O2-R	A		
	34		Doe Buck	D-F-034-O2-R D-M-034-O3-R	B A		
	Ъ	Nov. 12–18	Doe	D-F-034-O3-R	B		
34		Nov. 23–27	Buck	D-M-034-O4-R	Ā		
	34	Oct. 29–Nov. 6	Either	D-E-034-P2-R	А		
	private land	Nov. 12–18	Either	D-E-034-P3-R	A		
	only	1100.12-10					
		Oct. 29–Nov. 6	Buck Doe	D-M-035-O2-R D-F-035-O2-R	A B		
	35, 36, 45,	12 10	Buck	D-M-035-O3-R	A		
35	361	Nov. 12–18	Doe	D-F-035-O3-R	В		
		Nov. 23–27	Buck	<u>D-M-035-O4-R</u>	A		
	35, 36, 45,	Oct. 29-Nov. 6	Either	D-E-035-P2-R	А		
	361 private land						
	only	Nov. 12–18	Either	D-E-035-P3-R	А		
	36	Ct. 10, 10					
	Eagles Nest Wilderness	Sept. 10—18 <i>Early</i>	Buck	D-M-036-E1-R	A		
		Oct. 29–Nov. 6	Buck	D-M-035-O2-R	Α		
	35, 36, 45,	000.27 1000.0	Doe	D-F-035-O2-R	B		
36	361	Nov. 12–18	Buck Doe	D-M-035-O3-R D-F-035-O3-R	A B		
		Nov. 23–27	Buck	D-M-035-O4-R	A		
	35, 36, 45,	Oct. 29–Nov. 6	Either	D-E-035-P2-R	A		
	361	000.29-1000.0	LILLIEI	D-E-033-FZ-N	A		
	private land	Nov. 12–18	Either	D-E-035-P3-R	А		
37	<i>only</i> see unit 18						
	SEE UIIIL TO	0 1 20 N C	Buck	D-M-038-O2-R	A		
		Oct. 29–Nov. 6	Doe	D-F-038-O2-R	В		
	38	Nov. 12–18	Buck	D-M-038-O3-R	Α		
			Doe	D-F-038-O3-R D-M-038-O4-R	B		
		Nov. 23–27	Buck Doe	D-W-038-04-R	A B		
	= 38	Oct. 29-Nov. 30*	Buck	D-M-038-P5-R	B		
	private land				-		
38	only	Sept. 1–Nov. 30		D-F-038-P5-R	C		
	-38 Private-land-only buck and doe licenses valid in por- tion of GMU 38 bounded on N by Colo. Hwys 72, 93 & 128;						
	on E by I-25:	on S by I-70; on W	' bv U.S.	6 & Colo. 119.			
	= 38	Dec. 1–	Either	D-E-038-L1-R	A		
		Jan. 31, 2023	Little	DEOSCETR			
	portion only	Late	Doe	D-F-038-L1-R	C		
		ner permission is a	dvisable	before applying.			
	Most land is p	private.	Ruck	D-M-039-O2-R	A		
		Oct. 29–Nov. 6	Doe	D-M-039-02-R D-F-039-02-R	A		
	■39, ■46	Nov. 12–18	Buck	D-M-039-O3-R	A		
	■J9, ■40	1100.12-10	Doe	D-F-039-O3-R	A		
39		Nov. 23–27	Buck Doe	D-M-039-O4-R D-F-039-O4-R	A A		
	=39, 46 See	"Land Closures & Us			Λ		
	39, 46						
	P .	Sept. 1–Nov. 30	Doe	D-F-039-P5-R	В		
	only	Oct. 29–Nov. 6	Buck	D-M-040-O2-R	A		
	= 40	Nov. 12–18	Buck	D-M-040-O2-R	A		
		Nov. 23–27	Buck	D-M-040-04-R	Α		
40	40	Oct. 29–Nov. 6	Buck	D-M-040-P2-R	А		
	private land only	Nov. 12–18	Buck	D-M-040-P3-R	A		
		ner permission is a					
	Most land is			······ •••••••••••••••••••••••••••••••			
		Oct. 29–Nov. 6	Buck	D-M-041-O2-R	A		
	41, 42, 421	0.0.27 100.0	Doe	D-F-041-O2-R	B		
41	+1,42,421	Nov. 12–18	Buck Doe	D-M-041-O3-R D-F-041-O3-R	A B		
41	41, 42, 421	Oct. 29–Nov. 6	Buck	D-H-041-P2-R	A		
	private land						
	only	Nov. 12–18	Buck	D-M-041-P3-R	A		
42	see unit 41						

UNIT	VALID	DATES	SEX	HUNT CODE	LIST
	GMUs 43		JEA		
	■43 Maroon Bells- Snowmass Wilderness	Sept. 10—18 <i>Early</i>	Buck	D-M-043-E1-R	A
	■43, 47, 471	Oct. 29–Nov. 6	Doe	D-F-043-K2-R	В
	youth only	Nov. 12–18	Doe	D-F-043-K3-R	В
	[Oct. 29–Nov. 6	Buck	D-M-043-O2-R	A
43	• 43, 47,	000.27 1100.0	Doe Buck	D-F-043-O2-R D-M-043-O3-R	B A
	471	Nov. 12–18	Doe	D-F-043-O3-R	B
	42 47 471	Nov. 23–27	Buck	D-M-043-O4-R	A
	43, 47, 471 private land	Oct. 29–Nov. 6	Either	D-E-043-P2-R	A
	only	Nov. 12–18	Either		A
	43 Advance areas in the N	reservation campi Aaroon Bells–Snow	ng permi mass Wil	it required for some Iderness. More	
	information:	fs.usda.gov/			
	44, 45, 444 Holy Cross Wilderness	Sept. 10—18 <i>Early</i>	Buck	D-M-044-E1-R	A
		Oct. 29–Nov. 6	Buck Doe	D-M-044-O2-R	A
44	44	Nov 12 10	Buck	D-F-044-O2-R D-M-044-O3-R	B A
	l	Nov. 12–18	Doe	D-F-044-O3-R	В
		Nov. 23–27	Buck +	D-M-044-O4-R	A
	44 private land	Oct. 29–Nov. 6	Either	D-E-044-P2-R	A
	only	Nov. 12–18	Either	D-E-044-P3-R	A
	44, 45, 444 Holy Cross Wilderness	Sept. 10—18 <i>Early</i>	Buck	D-M-044-E1-R	A
	35, 36, 45, 361	Oct. 29–Nov. 6	Buck Doe	D-M-035-O2-R D-F-035-O2-R	A B
		N 42 40	Buck	D-M-035-O2-R	A
45		Nov. 12–18	Doe	D-F-035-O3-R	В
		Nov. 23–27	Buck	<u>D-M-035-O4-R</u>	A
	35, 36, 45, 361 <i>private land</i>	Oct. 29–Nov. 6	Either	D-E-035-P2-R	A
	only	Nov. 12–18	Either	D-E-035-P3-R	A
46	see unit 39 47				
	Hunter- Fryingpan Wilderness	Sept. 10—18 <i>Early</i>	Buck	D-M-047-E1-R	A
	• 43, 47,	Oct. 29–Nov. 6	Doe	D-F-043-K2-R	В
	471 youth only	Nov. 12–18	Doe	D-F-043-K3-R	В
		Oct. 29–Nov. 6	Buck	D-M-043-O2-R	A
47	• 43, 47,	UCL. 29-140V. 0	Doe	D-F-043-O2-R	В
	471	Nov. 12–18	Buck Doe	D-M-043-O3-R D-F-043-O3-R	A B
		Nov. 23–27	Buck	D-M-043-O4-R	A
	43, 47, 471	Oct. 29–Nov. 6	Either	D-E-043-P2-R	A
	private land only	Nov. 12–18	Either	D-E-043-P3-R	A
	43 Advance	reservation campi		t required for some	
		laroon Bells-Snow fs.usda.gov /			
48	48, 56, 481, 561 <i>above</i>	Sept. 10—18 <i>Early</i>	Buck	D-M-048-E1-R	A
.0	<i>timberline</i> 48, 56, 481,	Oct. 29–Nov. 6	Buck	D-M-048-O2-R	A
	561	Nov. 12–18	Buck	D-M-048-O3-R	A
	49, 57, 58,	Oct. 29-Nov. 6	Buck	D-M-049-O2-R	A
	581	Nov. 12–18 Oct. 29–Nov. 6	Buck Doe	D-M-049-O3-R	A A
49	49, 57	Nov. 12–18	Doe	D-F-049-O2-R D-F-049-O3-R	A
	49, 57	Oct. 29–Nov. 6	Doe	D-F-049-P2-R	В
	private land	Nov. 12–18	Doe	D-F-049-P3-R	B
	only 50, = 500,	Oct. 29–Nov. 6	Buck	D-M-050-O2-R	A
50	= 501	Nov. 12–18	Buck	D-M-050-O3-R	A
l	=500, 501 S	ee "Land Closures &	Use Rest	rictions," page 68.	

LINIT	VALID	DATES	SEX		ПСТ
UNIT	GMUs			HUNT CODE	LIST
	51	Oct. 29–Nov. 6 Nov. 12–18	Buck Buck	<u>D-M-051-O2-R</u> D-M-051-O3-R	A A
51	.51	Nov. 23–27	Buck	D-M-051-O4-R	A
	51	Oct. 22–Nov. 20	Buck	D-M-051-P5-R	В
	private land	Sept. 1—Nov. 30	Doe	D-F-051-P5-R	В
	only				
	52, 411,	Oct. 29–Nov. 6 Nov. 12–18	Buck Buck	D-M-052-O2-R D-M-052-O3-R	A A
	521	Nov. 23–27	Buck	D-M-052-O4-R	A
	52, 411,	Oct. 29–Nov. 6	Buck	D-M-052-P2-R	Α
52	521		buch	2 002	
	private land only	Nov. 12–18	Buck	D-M-052-P3-R	А
	52				
	private land	Sept. 1–Oct. 31	Doe	D-F-052-P5-R	В
	only	Oct 20 Nov 6	Duck		٨
	53	Oct. 29–Nov. 6 Nov. 12–18	Buck Buck	D-M-053-O2-R D-M-053-O3-R	A A
		Nov. 23–27	Buck	D-M-053-O4-R	A
53	53	Oct. 29–Nov. 6	Buck	D-M-053-P2-R	A
	private land	Nov. 12–18	Buck	D-M-053-P3-R	A
	only	Sept. 1–Oct. 31	Doe	D-F-053-P5-R	B
		Oct. 29–Nov. 6	Buck NEW	D-M-054-O2-R	A
		000.27 100.0	Doe	D-F-054-O2-R	A
54	54		Buck	D-M-054-O3-R	A
		Nov. 12—18	NEW Doe	D-F-054-O3-R	A
		Nov. 23–27	Buck	D-M-054-O4-R	A
		Oct. 29–Nov. 6	Buck	D-M-055-O2-R	Α
55		000.27 100.0	Doe	D-F-055-O2-R	A A
33	55	Nov. 12–18	Buck Doe	D-M-055-O3-R D-F-055-O3-R	A
		Nov. 23–27	Buck	D-M-055-O4-R	A
	48, 56, 481, 561	Cont 10 10			
	above	Sept. 10—18 <i>Early</i>	Buck	D-M-048-E1-R	A
	timberline				
	48, 56, 481,	Oct. 29-Nov. 6	Buck	D-M-048-O2-R	A
	561 56	Nov. 12–18 Oct. 29–Nov. 6	Buck Doe	D-M-048-O3-R D-F-056-P2-R	A B
56	private land			D-F-056-P3-R	
	only	Nov. 12–18 Sept. 1–Oct. 31	Doe	D-L-020-L2-K	В
	= 56, = 57	Late	Doe	D-F-056-L1-R	C
		table area bounde			
		0; on W by Colo. 28 ed public land.	ss. mani	ner of take restric-	
		Oct. 29–Nov. 6	Buck	D-M-049-O2-R	Α
	581	Nov. 12–18	Buck	D-M-049-O3-R	A
	49, 57	Oct. 29–Nov. 6 Nov. 12–18	Doe Doe	D-F-049-O2-R D-F-049-O3-R	A A
	49, 57	Oct. 29–Nov. 6	Doe	D-F-049-P2-R	В
57	private land		_		
57	only	Nov. 12–18	Doe	D-F-049-P3-R	В
	= 56, = 57	Sept. 1–Oct. 31 Late	Doe	D-F-056-L1-R	C
	=56, 57 Hun	table area bounde	d on N a	nd E by Colo. 291;	
		0; on W by Colo. 28	35. Mani	ner of take restric-	
	<i>tions on limit</i> 49, 57, 58,	ed public land. Oct. 29–Nov. 6	Buck	D-M-049-O2-R	A
58	581	Nov. 12–18	Buck	D-M-049-O3-R	A
50	58, 581	Oct. 29-Nov. 6	Doe	D-F-058-O2-R	A
		Nov. 12–18 Oct. 29–Nov. 6	Doe Buck	D-F-058-O3-R D-M-059-O2-R	A A
59	59, 511	Nov. 12–18	Buck	D-M-059-O2-R	A
		Oct. 29–Nov. 6	Buck	D-M-060-O2-R	Α
	60	Nov. 12–18	Buck	D-M-060-O3-R	A
60		Nov. 23–27	Buck Buck	D-M-060-O4-R D-M-060-P2-R	A A
	60 private land	Oct. 29–Nov. 6	Doe	D-F-060-P2-R	В
	only	Nov. 12–18	Buck	D-M-060-P3-R	A
		Oct. 29–Nov. 6	Doe Buck	D-F-060-P3-R D-M-061-O2-R	B A
61	61	Nov. 12–18	Buck	D-M-061-O3-R	A

GMUS Oct. 29–Nov. 6 Nov. 12–18 Buck D-M-062-02-R D-M 062-22-R D-M 052-26-R M 0v. 12–18 62 Nov. 12–18 Private land Agabbadeu Creek, Camison River and GSD Rd Nov. 12–18 Dec. D-M 063-02-R M 002-22-R M 00	UNIT	VALID	DATES	SEX	HUNT CODE	LIST	
62 Nov. 12–18 Buck D-M-062-Q3-R 8u,k D-M-062-P2-R Buck D-M-062-P2-R 62 Priote land Aug. 15–25 Either D-C02-P3-R 90 P-062-P3-R Doe D-F-062-P3-R 91 Putting area boundary. on 5 by West Canal, on W West Canal, QLateral Canal, Instanc Canal, Nov. 12–18 93 63 Oct. 29–Nov. 6 Buck D-M-063-O3-R 94 Nov. 12–18 Buck D-M-063-O4-R 95 West Canal, OL Letreal Canal, Instanc Canal, Nov. 23–27 Buck D-M-063-O4-R 96 Oct. 29–Nov. 6 Buck D-M-063-O4-R 96 Oct. 29–Nov. 6 Buck D-M-063-O4-R 96 Oct. 29–Nov. 6 Buck D-M-063-O4-R 97 Oct. 29–Nov. 6 Buck D-M-064-O2-R 98 Oct. 29–Nov. 6 Buc			<u></u>			A	
62 62 Nov. 12-18 Due D-F-062-P2-R. Buck D-H-062-P3-R. Buck D-H-062-P3-R. ahug. 15-25 Either D-E-062-P6-R. ahug. 15-25 Either D-E-062-P3-R. ahug. 15-25 Either D-E-062-P3-R. ahug. 15-25 Buck D-M-063-O2-R. ahug. 12-18 Buck D-M-063-O2-R. biobideus Creek, Gumison River and 550 Rd. Oct. 29-Nov. 6. Buck biobideus Creek, Gumison River and 550 Rd. Oct. 29-Nov. 6. Buck biobideus Creek, Gumison River and 550 Rd. Oct. 29-Nov. 6. Buck biobideus Creek, Gumison River and 550 Rd. Oct. 29-Nov. 6. Buck biobideus Creek, Gumison River and 550 Rd. Oct. 29-Nov. 6. Buck biobideus Creek, Gumison River and 550 Rd. Oct. 29-Nov. 6. Buck biobideus Creek, Gumison River and 550 Rd. Oct. 29-Nov. 6. Buck biobideus Creek, Gumison River and 550 Rd. Oct. 29-Nov. 6. Buck biobideus Creek, Gumison River and 550 Rd. Oct. 29-Nov. 6. Buck biobideus Creek, Gumison River and 550 Rd. Oct. 29-Nov. 6. Buck biobideus Creek, Gumison River and 550 Rd. Oct. 29-Nov. 6. Buck biobideus Creek, Gumison River and 550 Rd. Oct. 29-Nov. 6.		62			D-M-062-O3-R	А	
62 62 Nov. 12–18 Buck D-M-062-P3-R Doe D-F-062-P3-R Doe D-M-063-O2-R Nov. 12–18 Buck D-M-064-O2-R Nov. 12–18 Soet Cot. 29–Nov. 6 Buck D-M-064-O2-R Nov. 12–18 Buck D-M-064-O2-R Nov. 12–18 Soet Soet Soet Soet Nov. 12–18 Buck D-M-064-O2-R Nov. 12–18 Soet Soet Soet Soet Soet			Oct. 29–Nov. 6			A	
62 62 Nov. 12–18 Doe D-F-062-P3-R ahug. 15–25 Either D-E-032-P6-R ahug. 15–25 Either D-E-032-P6-R ahug. 15–25 Either D-E-032-P6-R ahug. 15–25 Either D-E-032-P6-R ahug. 15–25 Either D-H-063-O2-R brinze land Nov. 12–18 Buck D-M-063-O2-R brinze land Nov. 12–18 Buck D-M-063-O2-R hov. 12–18 Buck D-M-063-O2-R Nov. 12–18 brinze land Nov. 23–27 Buck D-M-063-O2-R hov. 12–18 Buck D-M-064-O2-R Nov. 23–27 Buck D-M-064-O2-R						B A	
only +Hunting area boundary: on 5by west Canal; on W on Eby unit boundary: on 5by West Canal; on W by West Canal; Quester Canal; non W 63 Oct. 29-Nov. 6 Buck D-M-063-O2-R Nov. 12-18 Buck D-M-063-O2-R 63 Oct. 29-Nov. 6 Buck D-M-063-O2-R nov. 32-27 Buck D-M-063-P2-R 64, 65 Nov. 12-18 Buck D-M-064-O2-R Nov. 23-27 Buck D-M-064-O2-R Nov. 23-27 Buck D-M-064-O2-R Nov. 23-27 Buck D-M-064-O2-R Nov. 23-27 Buck D-M-064-O2-R Nov. 12-18 Buck D-M-064-P2-R Nov. 12-18 Buck D-M-064-O2-R Nov. 12-18 Buck D-M-064-P2-R Nov. 12-18 Buck D-M-064-P2-R Nov. 12-18 Buck D-M-064-O2-R Nov. 23-27 Buck D-M-064-O2-R Nov. 23-27 Buck D-M-064-P2-R Nov. 12-18 Buck D-M-064-P2-R Nov. 23-27 Buck D-M-064-P2-R Nov. 23-27 Buck	62	62	Nov. 12–18			B	
61 on E by unit boundary; on S by West Canal, von Store Canal, By West Canal, CQ Lateral Canal, knostone Canal, By West Canal, Construction By Z200 Rd, FRd, Peach Valley Rd, Selfy Canal, Loutsenhier Canal, Al Lateral Canal, Canal, Constructione South Canal and West Canal, Constructione South Canal and West Canal, Constructione South Canal Canal, Canal, Canal, Canal, South Canal, Canal Canal, Canal, Canal, Frad, Peach Valley Rd, Selfy Canal, Loutsenhier Canal, AB Lateral Canal, Canadill Rd, AB Lateral Canal, Canal Canal, Canadill Rd, AB Lateral Canal, Canal Canad, Canad, AB Lateral Canal, Canal Canal, Canadill Canal, Canal, Canal Canal, Canal, Canal, Frad, Peach Valley Rd, Selfy C						А	
63 by West Canal, QL ateral Canal, Ironstone Canal, Roubideou Creek, Cumnison River and GSDR4. 63 Nov. 12–18 Buck. D-M-063-02-R. 63 Nov. 23–27 Buck. D-M-063-02-R. 64 Ott. 29–Nov. 6 Buck. D-M-063-02-R. 63 Oct. 29–Nov. 6 Buck. D-M-063-02-R. 64 Ott. 29–Nov. 6 Buck. D-M-063-P2-R. 700 Sept. 1–Oct. 31 Doe D-F-063-P5-R. 700 Nov. 12–18 Buck. D-M-064-02-R. 700 Nov. 23–27 Buck. D-M-064-02-R. 700 Nov. 12–18 Buck. D-M-064-P2-R. 700 Nov. 12–18 Buck. D-M-064-P2-R. 700 PL200RA, FRJ, Pead Yulley RJ, Selly Gand, Loutsenhizer Cand, Bl Lateral Canal, Jandfill Rd, AB Lateral Canal, Landfill Rd, AB Lateral Canal, Landfill Rd, AB Lateral Canal, South Canal and West Canal, on W by unit boundary; an Eby 2200 Rd, FRJ, Peach Yuley Rd, Selly Gand, Loutsenhizer Cand, AB Lateral Canal, Landfill Rd, AB Lateral Canal, Landfill Rd, AB Lateral Canal, Landfill Rd, AB Lateral Canal, South Canal and West Canal, on W by unit boundary; an Eby 2200 Rd, FRJ, Peach Yuley Rd, Selly Gand, Loutsenhizer Cand, AB Lateral Canal, Landfill Rd, RB Lateral Canal, Landfill Rd, RB L		oniy					
63 63 63 63 63 63 63 64, 65 64, 65 64, 65 64, 65 65 65 65 65 65 64 65 64 65 64 65 64 65 64 65 64 65 64 65 64 65 64 65 64 65 65 65 65 65 65 65 65 65 65							
63 Nov. 12−18 Buck D-M-063-O3-R 63 Oct. 29–Nov. 6 Buck D-M-063-P2-R 63 Oct. 29–Nov. 6 Buck D-M-063-P2-R only Sept. 1–Oct. 31 Doe D-F-063-P5-R 0 Oct. 29–Nov. 6 Buck D-M-064-O2-R Nov. 12–18 Buck D-M-064-O2-R Nov. 23–27 Buck D-M-064-P2-R Nov. 23–27 Buck D-M-064-P2-R Nov. 12–18 Buck D-M-064-P2-R Nov. 12–18 Buck D-M-064-P3-R Aug. 15–25 Either D-E-064-P6-R +Hunting area bounded on N by unit boundary; an Ey 2200 AL, FRd, Peach Valley Rd, Selig Canal, Loutsenhizer Canal, ABL Lateral Canal, South Canal and West Canal; on W by unit boundary; 64, 65 Sept. 10–18 Buck D-M-064-P2-R Nov. 12–18 Buck D-M-064-O3-R Nov. 23–27 Buck D-M-064-P2-R Nov. 12–18 Buck D-M-064-P2-R Nov. 23–27 Buck D-M-064-P2-R Nov. 12–18 Buck D-M-064-P2-R Nov. 12–18 Buck D-M-064-P2-R							
63 Nov. 23–27 Buck D-M-063-02-R 63 Oct. 29–Nov. 6 Buck D-M-063-P2-R only Sept. 1–Oct. 31 Doe D-F-063-P2-R 64, 65 Nov. 12–18 Buck D-M-063-P2-R Nov. 23–27 Buck D-M-063-P2-R Nov. 23–27 Buck D-M-064-02-R Nov. 23–27 Buck D-M-064-02-R Nov. 12–18 Buck D-M-064-P2-R Nov. 12–18 Buck D-M-064-P2-R Nov. 12–18 Buck D-M-064-P2-R Nov. 12–18 Buck D-M-064-P2-R -Aug. 15–25 Either D-E-064-P6-R -Hunting area bounded on N by unit boundary; on Eby 2200 Rd, FRd, Peach Valley Rd, Selig Gandi Loutsenhizer Cand, AB Lateral Cand, address Cand, Buck 1,000 feet Sept. 10–18 Buck D-M-064-02-R Nov. 12–18 Buck D-M-064-P2-R Nov. 23-27 Buck D-M-064-02-R Nov. 23-27 Buck D-M-064-02-R Nov. 12–18 Buck D-M-064-P2-R Nov. 23-27 <td< th=""><th></th><td>63</td><td></td><td></td><td></td><td>A A</td></td<>		63				A A	
63 private land only Oct. 29–Nov. 6. Buck. D-M-063-P2-R. 8ux D-M-063-P3-R. Oct. 29–Nov. 6. Buck. D-M-063-P3-R. 64, 65 Nov. 12–18 Buck. D-M-064-O3-R. Nov. 23–27 Buck. D-M-064-O3-R. Nov. 23–27 Buck. D-M-064-P3-R. Nov. 12–18 Buck. D-M-064-O2-R. Nov. 23–27 Buck. D-M-064-P3-R. Ad, 65 Nov. 12–18 Buck. D-M-064-P3-R. Nov. 23–27 Buck. D-M-064-P3-R. Nov. 12–18 Buck. D-M-064-P3-R. Nov. 12–18 Buck. D-M-064-P3-R. Nov. 12–18 Buck. D-M-064-P3-R. <		05	Nov. 23–27			A	
onlySept. 1-Oct. 31DoeD-F-063-P5-RAOct. 29-Nov. 6BuckD-M-064-O2-RNov. 12-18BuckD-M-064-O2-RNov. 23-27BuckD-M-064-O4-RNov. 23-27BuckD-M-064-P2-RNov. 12-18BuckD-M-064-P2-RNov. 12-18BuckD-M-064-P2-RNov. 12-18BuckD-M-064-P2-R-Aug. 15-25EitherD-E-064-P6-R-Hunting area bounder on N by unit boundary; on Eby 2000 Rd, FRd, Peach Valley Rd, Selig cand, Loutsenhizer Canal, AB Lateral Canal, canad, Landfill Rd, AB Lateral Canal, south and south and the set Canad,	63	63	Oct. 29–Nov. 6		D-M-063-P2-R	A	
64, 65 0ct. 29-Nov. 6 Nov. 23-27 Buck D-M-064-02-R Buck P-M-064-03-R Buck 64, 65 Nov. 23-27 Buck D-M-064-04-R Nov. 12-18 Buck D-M-064-P2-R Nov. 12-18 Buck D-M-064-P3-R -Aug. 15-25 Either D-E-064-P6-R -Hunting area bounded on N by unit boundary; on E by 2200 Rd, FRd, Peach Valley Rd, Selig Canal, Loutsenhizer Canal, AB Lateral Canal, Landfill Rd, AB Lateral Canal, South Canal and West Canal, on W bunit boundary. 65 Sept. 10-18 Buck D-M-064-02-R 7000 feet Sept. 10-18 Buck D-M-064-02-R 7000 feet Sept. 10-18 Buck D-M-064-02-R 7000 feet Nov. 12-18 Buck D-M-064-04-R 7000 feet Nov. 12-18 Buck D-M-064-P2-R 7000 feet Nov. 12-18 Buck D-M-064-03-R 7000 feet Nov. 12-18 Buck D-M-064-03-R 7000 feet Oct. 29-Nov. 6 Buck D-M-064-03-R 7000 feet Nov. 12-18 Buck D-M-066-03-R 7000 feet Oct. 29-Nov. 6 Buck D-M-066-03-R 7000 feet						A	
64, 65 Nov. 12–18 Buck D-M-064-O3-R Nov. 23–27 Buck D-M-064-P2-R Nov. 12–18 Buck D-M-064-P2-R Nov. 12–18 Buck D-M-064-P3-R -Aug. 15–25 Either D-E-064-P6-R -Hunting are abounded on N by unit boundary; or E by 2200 Rd, FRd, Peach Valley Rd, Selig canal, Loutsenhizer (anal, AB Lateral Canal, Landfill Rd, AB Lateral Canal, South Canal and West (anal, on W by unit boundary. 65 Sept. 10–18 Buck D-M-064-O2-R Nov. 12–18 Buck D-M-064-O2-R 64, 65 Sept. 10–18 Buck D-M-064-O2-R Nov. 12–18 Buck D-M-064-O2-R R Nov. 12–18 Buck D-M-064-P3-R R editional -Rug.15–25 Either D-E-066-O3-R Nov. 12–18 Buck D-M-064-P3-R R editil Rd, AB Lateral Canal, Landfill Rd, AB Lateral Canal, Landfill Rd, AB Lateral Canal, Landfill Rd, BL Landfill Rd, AB Lateral Canal, Landfill Rd, AB Lateral Canal, Land		oniy				B	
Nov. 23–27 Buck D-M-064-O4-R Oct. 29–Nov. 6 Buck D-M-064-P2-R Nov. 12–18 Buck D-M-064-P3-R Aug. 15–25 Either D-E-064-P6-R "Hunting area bounded on N by unit boundary; on E by 200 Rd, FRd, Peach Valley Rd, Selig Cand, Loutsenhiner Cand, AB Latteral Canal, Landfill Rd, AB Latteral Canal, South Canal and West Canal; on W by unit boundary. 65 Sept. 10–18 Buck D-M-064-O2-R 1,000 feet Sept. 10–18 Buck D-M-064-O2-R 1,000 feet Sept. 10–18 Buck D-M-064-O2-R 1,000 feet Nov. 12–18 Buck D-M-064-O2-R Nov. 23–27 Buck D-M-064-P2-R Nov. 12–18 Buck D-M-066-O2-R Huntable area bounded on Nby unit boundary; Buck D-M-066-O2-R Nov. 12–18 Buck D-M-066-O2-R Nov. 12–18 Buck D-M-066-O2-R Nov. 12–18 Doe D-F-066-O2-R <th></th> <td>64 65</td> <td></td> <td></td> <td></td> <td>A A</td>		64 65				A A	
640Ct. 29-Nov. 6BuckD-M-064-P2-RNov. 12-18BuckD-M-064-P3-R-Aug. 15-25EitherD-E-064-P6-R-Hunting area bourder on N by unit boundary; on E by 2200 RA, FRA, Peach Valley RA, Selig canal, Loutsenhizer Canal, South Canal and West Canal; on W by unit boundary.65Sept. 10-18aboveBuckD-M-065-E1-R11,000 freetOct. 29-Nov. 6BuckD-M-064-O2-RAd, 65Sept. 10-18Nov. 12-18BuckD-M-064-O2-RNov. 23-27BuckD-M-064-O2-RNov. 23-27BuckD-M-064-P3-RNov. 12-18BuckD-M-064-P3-RNov. 12-18BuckD-M-064-P3-R-Huntable area bourden on Ny unit boundary; or E by 2200 RA, FRA, Peach Valley RA, Selig canal, Loutsenhizer Canal, AB Lateral Canal, canal, BL Lateral Canal, Dev64Oct. 29-Nov. 6BuckD-M-064-P3-R-Huntable area bourden on Ny unit boundary; or E by 2200 RA, FRA, Peach Valley RA, Selig canal, Loutsenhizer Canal, AB Lateral Canal, canal, Loutsenhizer Canal, Buck66Oct. 29-Nov. 6BuckD-M-066-O2-RNov. 12-18BuckD-M-066-O3-RNov. 23-27BuckD-M-066-O3-RNov. 23-27BuckD-M-067-O3-RNov. 12-18BuckD-M-068-O3-RNov. 12-18BuckD-M-068-O3-RNov. 23-27BuckD-M-068-O3-RNov. 23-27 <td< th=""><th></th><td>01,05</td><td>Nov. 23–27</td><td></td><td></td><td>A</td></td<>		01,05	Nov. 23–27			A	
 64 64, 65 only and the second second				Buck	D-M-064-P2-R	А	
64, 65 private land only -Aug. 15–25 ither D-E-064-P6-R -Hunting area bounded on N by unit boundary; on E by 2200 Rd, FRd, Peach Valley Rd, Selig Cand, Loutsenhizer Cand, AB Lateral Canal, andfill Rd, AB Lateral Canal, South Canal and West Canad, on W by unit boundary. 65 Sept. 10–18 Buck D-M-065-E1-R 11,000 feet Oct. 29–Nov. 6 Buck D-M-064-O2-R 64, 65 Nov. 12–18 Buck D-M-064-O2-R Nov. 23–27 Buck D-M-064-P3-R Nov. 12–18 Buck D-M-064-P3-R Nov. 12–18 Buck D-M-064-P2-R Nov. 12–18 Buck D-M-064-P3-R -Aug. 15–25 Either D-E-064-P6-R -Huntable area bounded on N by unit boundary; on E by 2200 Rd, FRd, Peach Valley Rd, Selig Cand, Loutsenhizer Canal, BL ateral Canal, Landfill Rd, AB Lateral Canal, Landfill Rd, AB Lateral Canal, South Canal and West Canal, on West Canal on W by unit boundary. 66 Oct. 29–Nov. 6 Buck D-M-066-O2-R Nov. 12–18 Buck D-M-066-O2-R Nov. 23–27 Buck D-M-066-O2-R Oct. 29–Nov. 6 Buck D-M-066-O2-R Nov. 12–18 Buck D-M-066-O3-R Nov. 23–27 B			Nov. 12–18	Buck	D-M-064-P3-R	A	
 Inly Indiginal and the set of the set of	64		■Aug. 15–25	Either	D-E-064-P6-R	A	
one by 2200 Rd, FRA, Feach Valley Rd, Selig Canal, Loutsenhizer Canal, AB Lateral Canal, Jandfill Rd, AB Lateral Canal, South Canal and West Canal, on W by unit boundary. 65 above 11,000 feet Sept. 10–18 Early Buck D-M-065-E1-R D-M-064-O2-R 64, 65 Sept. 10–18 Early Buck D-M-064-O2-R 64, 65 Nov. 12–18 Buck D-M-064-O2-R Nov. 23–27 Buck D-M-064-O2-R Nov. 21–18 Buck D-M-064-P3-R Nov. 12–18 Buck D-M-064-P3-R Nov. 12–18 Buck D-M-064-P3-R -Aug. 15–25 Either D-E-064-P6-R -Huntable area bounded on N by unit boundary; on E by 2200 Rd, FRA, Peach Valley Rd, Selig Canal, Loutsenhizer Canal, BL Lateral Canal, Landhill Rd, AB Lateral Cana			 Hunting area bout 	nded on N	l by unit boundary;		
65 Sept. 10–18 Buck D-M-065-E1-R 64, 65 Sept. 10–18 Buck D-M-065-E1-R 64, 65 OCL. 29–Nov. 6 Buck D-M-064-O2-R Nov. 23–27 Buck D-M-064-O3-R Nov. 23–27 Buck D-M-064-O3-R Nov. 23–27 Buck D-M-064-P3-R Nov. 12–18 Buck D-M-064-P3-R 64, 65 -Aug. 15–25 Either private land -Rug. 15–25 Either -Huntable area bounded on Nby unit boundary; of by 2200 Rd, FRd, Peach Valley Rd, Selig Canal, Landfill Rd, AB Lateral Canal, South Canal and West Canal, on W burnt boundary; of by 2200 Rd, FRd, Peach Valley Rd, Selig Canal, Landfill Rd, AB Lateral Canal, South Canal and West Canal, on W burnt boundary; of by 2200 Rd, FRd, Peach Valley Rd, Selig Canal, Landfill Rd, AB Lateral Canal, South Canal and West Canal, on W burnt boundary; of by 2200 Rd, FRd, Peach Valley Rd, Selig G66 Oct. 29–Nov. 6 Buck D-M-066-O2-R Doe D-F-066-O3-R Nov. 12–18 Doe Doe D-F-066-O3-R Nov. 23–27 Buck D-M-066-O3-R Nov. 12–18 Buck D-M-067-O2-R		omy					
Image: bit state in the state in t							
above 11,000 feet Sept. 10–18 Early Buck D-M-065-E1-R 64, 65 Oct. 29–Nov. 6 Buck D-M-064-O2-R Nov. 12–18 64, 65 Nov. 12–18 Buck D-M-064-O2-R Nov. 12–18 64, 65 Nov. 12–18 Buck D-M-064-P2-R Nov. 12–18 64, 65 Nov. 12–18 Buck D-M-064-P2-R Nov. 12–18 64, 65 -Aug. 15–25 Either D-E-064-P6-R -Huntable area bounded on Nb y unit boundary; on Eby 2200 Rd, FRd, Peach Valley Rd, Selig Canal, Loutsenhizer Canal, AB Lateral Canal, Landfill Rd, AB Lateral Canal, South Canal and West Cana; on W bu unit boundary. 66 Oct. 29–Nov. 6 Buck D-M-066-O2-R Nov. 12–18 Buck D-M-066-O2-R Nov. 23–27 Buck D-M-066-O2-R Nov. 23–27 Buck D-M-066-O2-R Nov. 23–27 Buck D-M-066-O2-R Nov. 12–18 Buck D-M-066-O2-R Nov. 23–27 Buck D-M-067-O2-R Nov. 23–27 Buck D-M-066-O2-R Nov. 23–27 Buck D-M-067-O3-R							
11,000 feet Edny Units Description Descri			Sept. 10–18	Duale			
64, 65 Oct. 29–Nov. 6 Nov. 12–18 Buck D-M-064-O2-R M-064-O3-R Nov. 23–27 Buck D-M-064-O3-R Nov. 23–27 Buck D-M-064-O4-R Nov. 23–27 Buck D-M-064-O4-R Nov. 23–27 Buck D-M-064-O4-R Nov. 23–27 Buck D-M-064-P2-R Nov. 12–18 Buck D-M-064-P3-R •Aug. 15–25 Either D-E-064-P6-R -Huntable area bounded on Nby unit boundary; on Eby 2200 Rd, FRd, Peach Valley Rd, Selig Canal, Loutsenhizer Canal, AB Lateral Canal, Landfill Rd, AB Lateral Canal, South Canal and West Canal, on Wb unit boundary. 66 Oct. 29–Nov. 6 Buck D-M-066-O2-R Nov. 12–18 Buck D-M-066-O2-R Nov. 12–18 Buck D-M-066-O3-R Nov. 23–27 Buck D-M-067-O2-R Nov. 12–18 Buck D-M-067-O2-R Nov. 12–18 Buck D-M-067-O2-R Nov. 12–18 Buck D-M-068-O3-R Nov. 23–27 Buck D-M-067-O3-R Nov. 12–18 Buck D-M-067-O3-R Nov. 23–27 Buck D-M-068-O3-R				BUCK	D-M-062-F1-K	A	
64, 65 Nov. 12–18 Buck D-M-064-O3-R Nov. 23–27 Buck D-M-064-O4-R D 64, 65 Nov. 23–27 Buck D-M-064-O4-R D 64, 65 -Aug. 15–25 Buck D-M-064-P3-R D -Aug. 15–25 Either D-E-064-P6-R -Huntable area bounded on N by unit boundary; on E by 2200 Rd, FRd, Peach Valley Rd, Selig Canal, Loutsenhizer Canal, AB Lateral Canal, Landfill Rd, AB Lateral Canal, South Canal and West Canal; on W by unit boundary. 66 Oct. 29–Nov. 6 Buck D-M-066-O2-R 0.000 Rd, FRd, Peach Valley Rd, Selig Canal, Loutsenhizer Canal, AB Lateral Canal, Landfill Rd, AB Lateral Canal, South Canal and West Canal; on W by unit boundary. 66 Oct. 29–Nov. 6 Buck D-M-066-O2-R Nov. 12–18 Buck D-M-066-O3-R Nov. 23–27 Buck D-M-066-O3-R Nov. 23–27 Buck D-M-067-O2-R Nov. 23–27 Buck D-M-067-O3-R Nov. 23–27 Buck D-M-068-O2-R Nov. 23–27 Buck D-M-068-O2-R Nov. 23–27 Buck D-M-068-O2-R Nov. 23–27		11,0001221	Oct. 29–Nov. 6	Buck	D-M-064-O2-R	A	
65 Dct. 29–Nov. 6 Buck D-M-064-P2-R Nov. 12–18 Buck D-M-064-P3-R R eAug. 15–25 Either D-E-064-P6-R Huntable area bounded on Nby unit boundary; on E by 2200 Rd, FRd, Peach Valley Rd, Selig Canal, Loutsenhizer Canal, AB Lateral Canal, Landfill Rd, AB Lateral Canal, Landfill Rd, AB Lateral Canal, South Canal, and West Canal, South Canal, Canal, and West Canal, South Canal, Canal, and West Canal, South Canal,		64, 65	Nov. 12–18			A	
65 Nov. 12–18 Buck D-M-064-P3-R eAg. 65 private land only -Aug. 15–25 Either D-E-064-P6-R -Huntable area bounded on N by unit boundary; on E by 2200 Rd, FRd, Peach Valley Rd, Selig Canal, Loutsenhizer Canal, AB Lateral Canal, Landfill Rd, AB Lateral Canal, South Canal and West Canai; on W by unit boundary. 66 0ct. 29–Nov. 6 Buck D-M-066-O2-R 0ov. 12–18 Buck D-M-066-O2-R Nov. 12–18 Buck D-M-066-O2-R Nov. 23–27 Buck D-M-066-O3-R Nov. 23–27 Buck D-M-066-O4-R Nov. 23–27 Buck D-M-067-O2-R Nov. 23–27 Buck D-M-067-O3-R Nov. 23–27 Buck D-M-067-O3-R Nov. 23–27 Buck D-M-067-O3-R Nov. 23–27 Buck D-M-068-O3-R Nov. 23–27 Buck D-M-068-O3-R Nov. 23–27 Buck D-M-068-O3-R Nov. 23–27 Buck D-M-069-O3-R Nov. 23–27 Buck D-M-068-O3-R Nov. 23–27 Buck D-M-068-O3-R		private land				A	
Nov. 12–18 Buck D-M-064-P3-R 64, 65 private land only -Aug. 15–25 Either D-E-064-P6-R -Huntable area bounded on N by unit boundary; on E by 2200 Rd, FRd, Peach Valley Rd, Selig Canal, Loutsenhizer Canal, AB Lateral Canal, Landfill Rd, AB Lateral Canal, South Canal, and West Canal; on W by unit boundary. 66 Oct. 29–Nov. 6 Buck D-M-066-O2-R 0ct. 29–Nov. 6 Buck D-M-066-O2-R 0ov. 12–18 Buck D-M-066-O2-R Nov. 23–27 Buck D-M-067-O2-R Nov. 23–27 Buck D-M-067-O2-R Nov. 23–27 Buck D-M-067-O3-R Nov. 23–27 Buck D-M-068-O3-R Nov. 23–27 </th <th></th> <td>Oct. 29–Nov. 6</td> <td>Buck</td> <td>D-M-064-P2-R</td> <td>A</td>			Oct. 29–Nov. 6	Buck	D-M-064-P2-R	A	
private land only Hundsle area bounded on Nby unit boundary; on Eby 2200 Rd, FRd, Peach Valley Rd, Selig Canal, Loutsenhizer Canal, AB Lateral Canal, Landfill Rd, AB Lateral Canal, South Canal and West Canal, on Wby unit boundary. 66 Oct. 29–Nov. 6 Buck D-M-066-O2-R 7 Oct. 29–Nov. 6 Buck D-M-066-O3-R 8 Doe D-F-066-O3-R Nov. 12–18 Buck D-M-066-O4-R 0ct. 29–Nov. 6 Buck D-M-066-O3-R Nov. 23–27 Buck D-M-067-O2-R 0ct. 29–Nov. 6 Buck D-M-067-O2-R 0ct. 29–Nov. 6 Buck D-M-067-O2-R 0xv. 12–18 Buck D-M-067-O2-R Nov. 12–18 Buck D-M-067-O3-R Nov. 23–27 Buck D-M-068-O3-R Nov. 23–27 Buck D-M-068-O2-R Nov. 12–18 Buck D-M-068-O3-R Nov. 23–27 Buck D-M-068-O3-R Nov. 23–27 Buck D-M-068-O3-R Nov. 23–27 Buck D-M-068-O3-R Nov. 23–27 Buck D-M-068-O3-R Nov. 23	65		Nov. 12–18	Buck	D-M-064-P3-R	A	
only -Huntable area bounded on N by unit boundary; on E by 2200 Rd, FRd, Peach Valley Rd, Selig Canal, Loutsenhizer Canal, AB Lateral Canal, Landfill Rd, AB Lateral Canal, South Canal and West Canal; on W by unit boundary. 66 0ct. 29–Nov. 6 Buck. D-M-066-02-R. Nov. 12–18 Doe D-F-066-03-R. Nov. 23–27 Buck. D-M-066-03-R. Nov. 23–27 Buck. D-M-067-02-R. Nov. 12–18 Doe D-F-067-03-R. Nov. 23–27 Buck. D-M-067-03-R. Nov. 23–27 Buck. D-M-068-02-R. Nov. 12–18 Buck. D-M-068-02-R. Nov. 23–27 Buck. D-M-068-02-R. Nov. 23–27 Buck. D-M-068-02-R. Nov. 23–27 Buck. D-M-068-02-R. Nov. 23–27 Buck. D-M-069-02-R. Nov. 23–27 Buck. D-M-069-02-R. Nov. 23–27			■Aug. 15—25	Either	D-E-064-P6-R	A	
66 Ganal, Loutsenhizer Canal, AB Lateral Canal, Landfill R4, AB Lateral Canal, South Canal and West Canal; on W by unit boundary. 66 Oct. 29–Nov. 6 Buck. D-M-066-O2-R. Doe. D-F-066-O2-R. Doe. D-F-066-O3-R. Nov. 23–27 7 Nov. 12–18 Buck. D-M-066-O3-R. Doe. D-F-066-O2-R. 7 Oct. 29–Nov. 6 Buck. D-M-066-O3-R. Doe. D-F-066-O2-R. 8 Doe. D-F-066-O2-R. Buck. D-M-066-O4-R. 7 Buck. D-M-067-O2-R. Buck. D-M-067-O2-R. 8 Oct. 29–Nov. 6 Buck. D-M-067-O2-R. 9 Oct. 29–Nov. 6 Buck. D-M-067-O3-R. 9 Nov. 12–18 Buck. D-M-067-O3-R. 10 Nov. 23–27 Buck. D-M-068-O2-R. 10 Nov. 23–27 Buck. D-M-069-O2-R. 10 Nov. 23–27 Buck. D-M-069-O2-R. 10 Nov. 23–27 Buck. D-M-069-O2-R. 10 Nov. 23–27 Buck. D-M-069-P							
66 Landfill Rd, AB Lateral Canal, South Canal and West Canal; on W by unit boundary. 66 Oct. 29–Nov. 6 Nov. 12–18 Buck Dee Buck D-M-066-O2-R Doe D-F-066-O2-R Buck Doe D-F-066-O2-R Doe D-F-067-O3-R Buck 67 Oct. 29–Nov. 6 Nov. 23–27 Buck Buck D-M-066-O4-R Doe D-F-067-O2-R Doe D-F-067-O3-R Buck 67 Oct. 29–Nov. 6 Nov. 12–18 Buck Doe D-F-067-O3-R Doe D-F-067-O3-R Doe D-F-067-O3-R Doe D-F-067-O3-R Doe D-F-067-O3-R Nov. 23–27 Nov. 0-M-068-O2-R Buck 68 68, 681, 682 Oct. 29–Nov. 6 Nov. 23–27 Buck D-M-068-O2-R Nov. 23–27 Nov-068-O2-R Buck 69 84, 86, 691, 861 Nov. 23–27 Dev D-M-068-O3-R Nov. 23–27 D-M-068-O3-R Nov. 23–27 69, 84, 86, 691, 861 private land only Oct. 29–Nov. 6 Nov. 12–18 Buck D-M-069-O2-R Nov. 23–27 69, 84, 86, 691, 861 private land only Oct. 29–Nov. 6 Nov. 12–18 Buck D-M-069-O2-R Nov. 23–27 69 Sept. 1–Oct. 31 Late Doe D-F-069-P3-R Doe D-F-069-P3-R 69 Sept. 1–Oct. 31 Late Doe D-F-069-P3-R							
66 Oct. 29–Nov. 6 Det. 29–Nov. 6 Det. 29–Nov. 6 Det. 066-02-R Nov. 12–18 Doe Buck D-F-066-03-R Doe D-M-066-02-R Doe 67 Nov. 23–27 Nov. 23–27 Nov. 23–27 Nov. 12–18 Nov. 12–18 Nov. 23–27 Doe Buck D-M-067-02-R Doe D-M-067-02-R Doe 67 Oct. 29–Nov. 6 Nov. 23–27 Nov. 23–27 Doc Buck D-M-067-03-R Doe D-F-067-02-R Doe 68 68,681, 682 Oct. 29–Nov. 6 Doc Buck D-M-067-03-R Doe D-M-067-03-R Doe 68 68,681, 682 Oct. 29–Nov. 6 Nov. 23–27 Buck D-M-068-03-R D-M-068-03-R Nov. 23–27 Buck D-M-068-03-R D-M-069-02-R 69 69,84,86, 691,861 Drivate land only Oct. 29–Nov. 6 Buck Buck D-M-069-02-R Doe 69,84,86, 691,861 Drivate land only Oct. 29–Nov. 6 Doe Buck D-M-069-02-R DO-03-R Doe D-F-069-P2-R Doe 69,84,86, 691,861 Drivate land only Oct. 29–Nov. 6 Doe D-F-069-P2-R Doe D-F-069-P2-R Doe 69,84,86, 691,861 Drivate land only Oct. 29–Nov. 6 Doe D-F-069-P2-R Doe D-F-069-P2-R Doe 69,84,86, 691,861 Drivate land only Oct. 29–Nov. 6 Doe D-F-069-P3-R Doe D-F-069-P3-R Doe 69,84,86, 691,861 Drivate land only Sept.1–10ct.31 Doe De-F-069-P3-R Doe D-F-069-P3-R			Landfill Rd, AB Late	ral Canal,	South Canal and		
66 0CL 29-N00.6 Doe D-F-066-O2-R Nov. 12-18 Buck D-M-066-O3-R Doe Nov. 23-27 Buck D-M-066-O3-R Doe Nov. 23-27 Buck D-M-066-O3-R Doe 0CL 29-Nov.6 Buck D-M-067-O2-R Doe 0CL 29-Nov.6 Buck D-M-067-O2-R Doe 0CL 29-Nov.6 Buck D-M-067-O3-R Doe Nov. 12-18 Buck D-M-067-O3-R Doe Nov. 23-27 Buck D-M-068-O3-R Nov. 12-18 Nov. 12-18 Buck D-M-068-O3-R Nov. 23-27 Nov. 23-27 Buck D-M-068-O3-R Nov. 23-27 Nov. 12-18 Buck D-M-069-O3-R Nov. 23-27 Nov. 23-27 Buck D-M-069-O3-R Nov. 23-27 Nov. 12-18 Buck D-M-069-O2-R Nov. 23-27 Nov. 23-27 Buck D-M-069-O2-R Nov. 23-27 Nov. 23-27 Buck D-M-069-D2-R Nov. 23-27 Nov. 12-18 Buck			West Canal; on W b			٨	
66 66 Nov. 12–18 Buck D-M-066-O3-R Nov. 23–27 Buck D-M-066-O4-R De 67 67 0ct. 29–Nov. 6 Buck D-M-067-O2-R Nov. 12–18 Buck D-M-067-O2-R De D-F-067-O2-R 67 67 0ct. 29–Nov. 6 Buck D-M-067-O2-R Nov. 12–18 Buck D-M-067-O3-R De Nov. 23–27 Buck D-M-067-O3-R Nov. 23–27 Buck D-M-067-O3-R Nov. 23–27 Buck D-M-067-O3-R Nov. 23–27 Buck D-M-068-O3-R Nov. 23–27 Buck D-M-067-O3-R Nov. 23–27 Buck D-M-067-O3-R Nov. 23–27 Buck D-M-068-O3-R Nov. 23–27 Buck D-M-068-O2-R Nov. 23–27 Buck D-M-069-O2-R Nov. 23–27 Buck D-M-069-O2-R Nov. 23–27 Buck D-M-069-O2-R Nov. 23–27 Buck D-M-069-P2-R Nov. 23–27			Oct. 29–Nov. 6			A A	
67 67 67 0ct. 29–Nov. 6 Dct. 29–Nov. 6 Buck Buck Dec D-M-067-O2-R Doe D-M-067-O2-R Doe 67 0ct. 29–Nov. 6 Buck Dec D-M-067-O2-R Doe D-F-067-O2-R Doe D-F-067-O2-R Doe D-M-067-O3-R Doe D-M-067-O3-R Doe D-M-067-O3-R Doe D-M-067-O3-R Doe D-M-067-O4-R Doe D-M-068-O3-R Doe D-M-068-O3-R DOE D-M-068-O3-R DOE D-M-068-O3-R DOE D-M-068-O3-R DOE D-M-069-O2-R DOE D-M-069-D2-R DOE D-M-069-D2-R DOE D-M-069-D2-R DOE D-M-069-P2-R DOE D-M-069-P2-R DOE D-M-069-P2-R DOE D-M-069-P2-R DOE D-M-069-P2-R DOE D-M-069-P2-R DOE D-F-069-P3-R DOE D-F-069-D1-LR DOE <th>66</th> <td>66</td> <td>Nev. 12, 10</td> <td></td> <td></td> <td>A</td>	66	66	Nev. 12, 10			A	
67 0ct. 29–Nov. 6 Doe Buck De D-H-067-02-R Doe D-F-067-03-R Doe 80x. 12–18 Doe D-F-067-03-R Doe D-F-067-03-R Doe D-F-067-03-R Doe 68 68, 681, 682 Oct. 29–Nov. 6 Nov. 23–27 Buck D-M-067-04-R Doe D-F-067-03-R Doe 68 68, 681, 682 Oct. 29–Nov. 6 Nov. 23–27 Buck D-M-068-02-R Doe D-M-068-04-R Doe 69, 84, 86, 691, 861 Oct. 29–Nov. 6 Nov. 12–18 Buck D-M-069-02-R Doe D-M-069-02-R Doe 69, 84, 86, 691, 861 Oct. 29–Nov. 6 Nov. 12–18 Buck D-M-069-02-R Doe D-F-069-P2-R Doe 69, 84, 86, 691, 861 Oct. 29–Nov. 6 Nov. 12–18 Buck D-M-069-P2-R Doe D-F-069-P3-R Doe 69, 84, 86, 691, 861 Oct. 29–Nov. 6 Nov. 12–18 Buck D-M-069-P3-R Doe D-F-069-P3-R 69 Sept. 1–Oct. 31 Late Doe D-F-069-P3-R Doe D-F-069-P3-R 69 Sept. 1–Oct. 31 Late Doe D-F-069-P3-R Doe D-F-069-L1-R 69, 581 Bounded on N by a straight line connecting U.S. 50 and North St.; on E by Mackenzie Ave/Fourmile Ln.; on S by a straight line connecting Pinion Ave. to Fre- mont CR 143, Fremont CR 143 and Tann					•••••••••••••••••••••••••••••••••••••••	A	
67 67 0ct. 29-N0V. 6 Doe D-F-067-O2-R Nov. 12-18 Buck D-M-067-O3-R Doe D-F-067-O2-R Nov. 23-27 Buck D-M-067-O3-R Doe D-F-067-O2-R 68 68, 681, 682 Nov. 23-27 Buck D-M-068-O2-R Nov. 23-27 Buck D-M-068-O2-R Nov. 23-27 Buck D-M-068-O2-R Nov. 23-27 Buck D-M-069-O2-R 69, 84, 86, 691, 861 Oct. 29-Nov. 6 Buck D-M-069-O2-R Nov. 12-18 69, 84, 86, 691, 861 Oct. 29-Nov. 6 Buck D-M-069-O2-R Nov. 23-27 69, 84, 86, 691, 861 Oct. 29-Nov. 6 Buck D-M-069-P2-R 7 Nov. 12-18 Buck D-M-069-P2-R 69, 84, 86, 691, 861 Oct. 29-Nov. 6 Buck D-M-069-P2-R 7 Nov. 12-18 Buck D-M-069-P2-R 8 Oct. 29-Nov. 6 Doe D-F-069-P3-R 69 Sept. 1-Oct.31 Doe D-F-069-P3-R 69 Sept.1 So 1 Doe <th></th> <td></td> <td>Nov. 23–27</td> <td></td> <td></td> <td>A</td>			Nov. 23–27			A	
67 67 Nov. 12–18 Buck D-M-067-O3-R Nov. 23–27 Buck D-M-067-O3-R Dec D-F-067-O3-R 68 68, 681, 682 Nov. 23–27 Buck D-M-067-O3-R Dec 68 68, 681, 682 Nov. 23–27 Buck D-M-068-O3-R Dec D-M-068-O3-R 68 68, 681, 691, 861 Oct. 29-Nov. 6 Buck D-M-068-O3-R Nov. 23–27 69, 84, 86, 691, 861 Oct. 29-Nov. 6 Buck D-M-069-O2-R Nov. 23–27 69, 84, 86, 691, 861 Oct. 29-Nov. 6 Buck D-M-069-O2-R Nov. 23–27 69, 84, 86, 691, 861 Oct. 29-Nov. 6 Buck D-M-069-O2-R Nov. 23–27 7 Buck D-M-069-P2-R Dec D-F-069-P2-R Dec D-F-069-P2-R Dec D-F-069-P2-R Dec D-F-069-P3-R			Oct. 29–Nov. 6			A A	
68 68, 681, 682 Oct. 29-Nov. 6 Nov. 23-27 Buck Buck D-M-067-04-R D-M-067-04-R 68 68, 681, 682 Nov. 12-18 Buck D-M-068-02-R Nov. 23-27 Buck D-M-068-02-R Nov. 23-27 Buck D-M-069-02-R 69, 84, 86, 691, 861 Oct. 29-Nov. 6 Buck D-M-069-02-R 69, 84, 86, 691, 861 Oct. 29-Nov. 6 Buck D-M-069-02-R 69, 84, 86, 691, 861 Oct. 29-Nov. 6 Buck D-M-069-02-R 69, 84, 86, 691, 861 Oct. 29-Nov. 6 Buck D-M-069-02-R 7 Nov. 12-18 Buck D-M-069-P2-R 80, 0.12-19 Nov. 23-27 Buck D-M-069-P2-R 9, 84, 86, 691, 861 Oct. 29-Nov. 6 Buck D-M-069-P2-R 9, 84, 86, 691, 861 Doc D-F-069-P3-R De 9, 84, 86, 691, 861 Doc D-F-069-P3-R De 9, 84, 86, 691, 861 Doc D-F-069-P3-R De 9, 82, 82, 82, 82, 82, 82, 82, 82, 82, 82	67	67	Nov 17_18			А	
68 68, 681, 682 Oct. 29–Nov. 6 Nov. 12–18 Buck D-M-068-O2-R 69 84, 86, 691, 861 Nov. 23–27 Buck D-M-068-O3-R 69, 84, 86, 691, 861 Oct. 29–Nov. 6 Buck D-M-069-O3-R 69, 84, 86, 691, 861 Oct. 29–Nov. 6 Buck D-M-069-O3-R 69, 84, 86, 691, 861 Oct. 29–Nov. 6 Buck D-M-069-O3-R 69, 84, 86, 691, 861 Oct. 29–Nov. 6 Buck D-M-069-P2-R 7 Dot. 12–18 Buck D-M-069-P2-R 69, 84, 86, 691, 861 Oct. 29–Nov. 6 Buck D-M-069-P2-R Nov. 12–18 Doe D-F-069-P2-R Nov. 12–18 Nov. 12–18 Doe D-F-069-P3-R Nov. 12–18 Nov. 12–18 Doe D-F-069-P3-R Nov. 12–18 90e D-F-069-P3-R Sept. 1–Oct. 31 Doe D-F-069-P3-R 69, 581 Bounded on N by a straight line connecting U.S. 50 and North St.; on E by Mackenzie Ave/Fourmile Ln.; on S by a straight line connecting Pinion Ave. to Fre- mont CR 143, Fremont CR 143 and Tanner/			L			A	
68 69, 60.7, 682 Nov. 12–18, Nov. 23–27 Buck, Buck, Buck, Suck, D-M-068-O3-R, D-M-068-O3-R, Buck, D-M-069-O2-R, Nov. 12–18, Buck, D-M-069-O2-R, Nov. 23–27 69, 84, 86, 691, 861 Oct. 29–Nov. 6 Nov. 23–27 Buck, Buck, D-M-069-O2-R, Doe D-M-069-O2-R, D-M-069-P2-R, Doe 69, 84, 86, 691, 861 Oct. 29–Nov. 6 Doe Buck, D-M-069-P2-R, Doe D-M-069-P2-R, Doe 69, 84, 86, 691, 861 Oct. 29–Nov. 6 Doe Buck, D-M-069-P3-R, Doe D-F-069-P3-R, Doe 69, 581 Sept. 1–Oct. 31 Late Doe D-F-069-P3-R, Doe D-F-069-P3-R, Doe 69, 581 Bounded on N by a straight line connecting U.S. 50 and North St.; on E by Mackenzie Ave/Fourmile Ln.; on S by a straight line connecting Pinion Ave. to Fre- mont CR 143, Fremont CR 143 and Tanner/			Oct. 29-Nov 6			A A	
602 Nov. 23–27 Buck D-M-068-O4-R 69, 84, 86, 691, 861 Oct. 29–Nov. 6 Buck D-M-069-O2-R 69, 84, 86, 691, 861 Nov. 12–18 Buck D-M-069-O2-R 69, 84, 86, 691, 861 Oct. 29–Nov. 6 Buck D-M-069-O2-R 69, 84, 86, 691, 861 Oct. 29–Nov. 6 Buck D-M-069-P2-R 9, 84, 86, 691, 861 Oct. 29–Nov. 6 Buck D-M-069-P2-R 9, 84, 86, 691, 861 Oct. 29–Nov. 6 Buck D-M-069-P2-R 9, 80, 12–18 Nov. 12–18 Buck D-M-069-P3-R 9, 581 Sept. 1–Oct. 31 Late Doe D-F-069-P3-R 69, 581 Bounded on N by a straight line connecting U.S. 50 and North St; on E by Mackenzie Ave/Fourmile Ln; on S by a straight line connecting Pinion Ave. to Fre- mont CR 143, Fremont CR 143 and Tanner/	68		Nov. 12–18			A	
69, 64, 60, 691, 861 Nov. 12–18 Nov. 23–27 Buck Buck D-M-069-O3-R 69, 84, 86, 691, 861 Oct. 29–Nov. 6 Buck Dec D-M-069-P2-R brivate land only Nov. 12–18 Buck Dec D-F-069-P2-R Sept. 1–Oct. 31 Late Doe D-F-069-P3-R 69 581 Bounded on N by a straight line connecting Plinion Ave. to Fre- mont CR 143, Fremont CR 143 and Tanner/		002	Nov. 23-27			A	
69, 84, 86, (691, 861) Nov. 23–27 Buck D-M-069-O4-R 69, 84, 86, (691, 861) Oct. 29–Nov. 6 Buck D-M-069-P2-R Doe D-F-069-P2-R Doe D-F-069-P2-R Nov. 12–18 Doe D-F-069-P3-R Sept. 1–Oct. 31 Late Doe D-F-069-L1-R -69, 581 Bounded on N by a straight line connecting U.S. 50 and North St.; on E by Mackenzie Ave./Fourmile Ln.; on S by a straight line connecting Pinion Ave. to Fre- mont CR 143, Fremont CR 143 and Tanner/						A A	
69, 84, 86, (91, 861) Oct. 29–Nov. 6 Buck D-M-069-P2-R private land only Nov. 12–18 Buck D-H-069-P3-R Sept. 1–Oct. 31 Late Doe D-F-069-P3-R 69 Sept. 1–Oct. 31 Late Doe D-F-069-P3-R 69 Sept. 1–Oct. 31 Late Doe D-F-069-P3-R 69 Same data Doe D-F-069-P3-R 9 Sept. 1–Oct. 31 Late Doe D-F-069-P3-R 9 Same data Doe D-F-069-L1-R 9 Same data Same data Data 9 Same data Data Data Data <th></th> <td>691, 861</td> <td></td> <td></td> <td></td> <td>A</td>		691, 861				A	
691, 861 Doe D-t-069-P2-R private land only Nov. 12–18 Buck D-M-069-P3-R Sept. 1–Oct. 31 Doe D-F-069-P3-R Late Doe D-F-069-L1-R -69, 581 Bounded on N by a straight line connecting U.S. 50 and North St.; on E by Mackenzie Ave./Fourmile Ln.; on S by a straight line connecting Pinion Ave. to Fre- mont CR 143, Fremont CR 143 and Tanner/				Buck	D-M-069-P2-R	A	
69 NOV. 12–18 Doe D-F-069-P3-R Late Doe D-F-069-P3-R 69 -69, 581 Bounded on N by a straight line connecting U.S. 50 and North St.; on E by Mackenzie Ave./Fourmile Ln.; on S by a straight line connecting Pinion Ave. to Fre- mont CR 143, Fremont CR 143 and Tanner/			000.27 1100.0			B	
69 Sept. 1–Oct. 31 Doe D-F-069-L1-R Late			Nov. 12–18			A B	
69 69 69 69 69 69 69 69 69 69			Sept. 1–Oct. 31			C	
connecting U.S. 50 and North St.; on E by Mackenzie Ave./Fourmile Ln.; on S by a straight line connecting Pinion Ave. to Fre- mont CR 143, Fremont CR 143 and Tanner/			*			, c	
Mackenzie Ave./Fourmile Ln.; on S by a straight line connecting Pinion Ave. to Fre- mont CR 143, Fremont CR 143 and Tanner/	69						
69 581 mont CR 143, Fremont CR 143 and Tanner/			Mackenzie Ave./F	ourmile	Ln.; on S by a		
		■ 69, ■ 581					
USFS boundary, Temple Canyon Rd. and U.S.			USFS boundary, 1	emple Ca	anyon Rd. and U.S.		
50. Note that only archery equipment							
and crossbows are allowed within city limits. Rifles and any other firearm are							
prohibited.							

DescriptionDescriptionDescriptionDescriptionAA70Nov. 12-18BuckD-M-070-02-RANov. 23-27BuckD-M-070-02-RA70Oct. 29-Nov. 6BuckD-M-070-P2-RB71Oct. 29-Nov. 6BuckD-M-070-P3-RB71Oct. 29-Nov. 6BuckD-M-071-02-RA71Nov. 12-18BuckD-M-071-03-RA71Nov. 23-27BuckD-M-071-03-RA71Oct. 29-Nov. 6BuckD-M-071-03-RANov. 12-18BuckD-M-071-03-RANov. 12-18BuckD-M-071-03-RANov. 12-18BuckD-M-071-03-RANov. 12-18BuckD-M-072-03-RANov. 12-18BuckD-M-072-03-RANov. 12-18BuckD-M-072-03-RANov. 12-18BuckD-M-072-03-RANov. 12-18BuckD-M-072-03-RANov. 12-18BuckD-M-072-03-RANov. 12-18BuckD-M-072-03-RA72, r3Sept. 1-30DeeD-F-072-P3-RB72, r3Oct. 29-Nov. 6BuckD-M-074-RA74Sept. 1-30Nov. 12-18BuckD-M-074-RANov. 12-18BuckD-M-074-C3-RANov. 23-27BuckD-M-074-C3-RA74Sept. 1-13BuckD-M-074-C3-RANov. 23-27BuckD-M-075-C3-R<	UNIT	VALID GMUs	DATES	SEX	HUNT CODE	LIST
70Nov. 12-18Buck0-M-070-03-RA70Nov. 23-27BuckD-M-070-03-RA70Oct. 29-Nov. 6BuckO-M-070-P3-RB70Nov. 12-18BuckD-M-070-P3-RA70Nov. 12-18BuckD-M-071-02-RA70Nov. 12-18BuckD-M-071-03-RA71,711Oct. 29-Nov. 6BuckD-M-071-04-RA70,711Nov. 12-18BuckD-M-071-04-RA70,711Oct. 29-Nov. 6BuckD-M-071-02-RA70,712Nov. 12-18BuckD-M-071-02-RA70,713Sept. 1-30Nov. 23-27BuckD-M-072-04-RA70,73Sept. 1-30Nov.D-F-072-P3-RBB72,73Sept. 1-30Nov.D-F-072-P3-RAA72,73Sept. 1-30Nov.D-F-072-P3-RAA72,73Sept. 1-30Nov.D-F-072-P3-RAA72,73Sept. 1-30Nov.D-H-072-P3-RAA74Oct. 29-Nov. 6BuckD-H-072-P3-RAA74Sept. 1-30Nov.D-HNov.AA74Sept. 1-30Nov.D-HAA74Sept. 1-30Nov.D-HAA74Sept. 1-30Nov.D-HAA74Sept. 1-30Nov.D-HAA74Sept. 1-30Nov.D-HA			Oct. 29-Nov. 6	Buck	D-M-070-O2-R	А
Nov. 23-27BuckD-M-070-O4-RA70 private and aniyQct. 29-Nov. 6 Nov. 12-18BuckD-M-070-P2-RA70 		70		Buck		Α
70 private land only 0ct. 29-Nov. 6 bec Buck Dec 0-H-070-P2-R bec A Dec 0-H-070-P2-R D-F-070-P3-R A Beck Buck A Dec 71, 711 Nov. 12-18 Buck Nov. 23-27 Buck D-M-071-03-R A A Nov. 23-27 A Dec D-H-071-03-R A A Nov. 23-27 71, 7110 Oct. 29-Nov. 6 Buck D-M-071-04-R A 71, 7110 Oct. 29-Nov. 6 Buck D-M-071-02-R A Nov. 12-18 Buck D-M-072-03-R A Nov. 12-18 Buck D-M-072-03-R A Nov. 12-18 Buck D-M-072-03-R A Nov. 12-18 Buck D-M-072-07-R A Nov. 12-18 Buck D-M-072-07-R A Nov. 12-18 Buck D-M-072-07-R A Nov. 12-18 Buck D-M-072-P3-R B Nov. 12-18 Buck D-M-072-P3-R A Nov. 12-18 Buck D-M-072-P3-R A Nov. 12-18 Buck D-M-074-P3-R A Nov. 12-18 Buck D-M-074-03-R A Nov. 12-18 Buck <td></td> <td></td> <td></td> <td>Buck</td> <td>D-M-070-O4-R</td> <td>А</td>				Buck	D-M-070-O4-R	А
private land only loce Nov. 12-18 Buck bit Buck DM-070-23-R A Buck DM-070-23-R A Buck DM-071-03-R A Buck DM-071-03-R A A A A 71, 711 Oct. 29-Nov. 6 Buck Nov. 23-27 Buck DM-071-03-R A 71, 711 Oct. 29-Nov. 6 Buck DM-071-03-R A 71, 711 Oct. 29-Nov. 6 Buck DM-071-02-R A 70, 713 Oct. 29-Nov. 6 Buck DM-072-03-R A 72, 73 Oct. 29-Nov. 6 Buck DM-072-03-R A Nov. 12-18 Buck <dm-072-03-r< td=""> A Nov. 12-18 Buck<dm-072-03-r< td=""> A Nov. 12-18 Buck<dm-072-03-r< td=""> A Nov. 12-18 Buck<dm-074-02-r< td=""> A Nov. 12-18 Buck DM-074-03-R A Nov. 12-18 Buck DM-074-03-R A</dm-074-02-r<></dm-072-03-r<></dm-072-03-r<></dm-072-03-r<>	70	70		Buck	D-M-070-P2-R	А
onlyNov. 12–18BuckD-H-070-P3-RA7171, 711Oct. 29–Nov. 6BuckD-M-071-O2-RA71, 711Oct. 29–Nov. 6BuckD-M-071-O2-RA71, 711Oct. 29–Nov. 6BuckD-M-071-P3-RA71, 711Oct. 29–Nov. 6BuckD-M-071-P3-RA71, 711Oct. 29–Nov. 6BuckD-M-071-P3-RA72, 73Oct. 29–Nov. 6BuckD-M-072-O3-RANov. 12–18BuckD-M-072-O3-RANov. 23–27BuckD-M-072-O3-RA72, 73Oct. 29–Nov. 6DeeD-F-072-P3-RB72, 73Sept. 1–30DoeD-F-072-P3-RB72, 73Sept. 1–30DoeD-F-072-P3-RB72, 73Oct. 29–Nov. 6BuckD-M-072-P3-RA72, 73Sept. 1–30DoeD-F-072-P3-RB72, 73Oct. 29–Nov. 6BuckD-M-072-P3-RA74Sept. 1–30DoeD-F-072-P3-RA75Seu ut 72SeuD-M-074-P3-RA74Sept. 3–11BuckD-M-074-C3-RA74Sept. 3–11BuckD-M-074-O3-RA74Sept. 3–11BuckD-M-074-O3-RA74Sept. 3–11BuckD-M-074-O3-RA74Sept. 3–11BuckD-M-074-O3-RA75, 751Oct. 29–Nov. 6BuckD-M-074-O3-RA76Oct. 29–Nov. 6Buck<			0(1.29-1101.0			
Ode Doe Doe <td></td> <td>er</td> <td>Nov 12-18</td> <td>••••••</td> <td></td> <td>••••••</td>		er	Nov 12-18	••••••		••••••
71, 711Nov. 12–18 Nov. 23–27BuckD-M-071-O3-RA71, 711Oct. 29–Nov. 6BuckD-M-071-P2-RA71, 711Oct. 29–Nov. 6BuckD-M-071-P2-RANov. 12–18BuckD-M-072-O2-RA72Nov. 12–18BuckD-M-072-O3-RA72Oct. 29–Nov. 6DevD-F072-P3-RB72Private Iand onlyNov. 12–18DevD-F072-P3-RB72Private private land onlySept. 1–30 EarlyDeeD-F-072-P3-RB72, 73 private land onlyOct. 29–Nov. 6BuckD-M-072-P3-RA72, 73 private land onlySept. 1–30 EarlyDoeD-F-072-P3-RA73Secuti 72Oct. 29–Nov. 6BuckD-M-072-P3-RA74 bove timberlineSept. 3–11 EarlyBuckD-M-072-P3-RA74 private land onlySept. 3–11 EarlyBuckD-M-074-O3-RA74 private land onlySept. 3–11 EarlyBuckD-M-074-O3-RA74 private land onlySept. 3–11 EarlyBuckD-M-074-O3-RA74 private land onlySept. 3–11 EarlyBuckD-M-074-O3-RA74 private land onlySept. 3–11 EarlyBuckD-M-074-O3-RA75 private land onlySept. 3–11 EarlyBuckD-M-074-O3-RA74 private land onlySept. 3–11 EarlyBuckD-M-						
Image Nov. 23–27 Buck D-M-071-O4-R A 71, 711 private land anly Oct. 29–Nov. 6 Buck D-M-071-P2-R A 72, 73 Oct. 29–Nov. 6 Buck D-M-071-P3-R A Nov. 12–18 Buck D-M-072-O3-R A Nov. 23–27 Buck D-F072-P3-R B 72 Private land only Nov. 12–18 Def-072-P3-R B 72, -73 Sept. 1–30 Dec D-F-072-P3-R B 72, -73 Sept. 1–30 Dec D-F-072-P3-R B 72, -73 Oct. 29–Nov. 6 Buck D-M-072-P3-R A 74 Sept. 3–11 Buck D-M-074-O2-R A 74 Sov. 23–27 Buck D-M-074-O3-R A 74 Ott. 29–Nov. 6 Buck						
7171, 711 private land only0ct. 29-Nov. 6BuckD-M-071-P2-RA72, 730ct. 29-Nov. 6BuckD-M-072-O2-RA72, 730ct. 29-Nov. 6BuckD-M-072-O3-RA72 private land only0ct. 29-Nov. 6BuckD-M-072-O3-RA72 private land only0ct. 29-Nov. 6BuckD-F-072-P2-RB72 private land onlySept. 1-30 EarlyDefD-F-072-P3-RB72, 73 private land only0ct. 29-Nov. 6BuckD-M-072-P2-RA72, 73 private land onlyOct. 29-Nov. 6BuckD-M-072-P2-RA73Sept. 1-30 EarlyDeeD-F-072-P3-RA740ct. 29-Nov. 6BuckD-M-072-P2-RA75 private land onlySept. 3-11 Sept. 3-11 Nov. 12-18BuckD-M-074-O2-RA74 private land onlyOct. 29-Nov. 6BuckD-M-074-O2-RA74 private land onlyOct. 29-Nov. 6BuckD-M-074-O2-RA75 private land onlyOct. 29-Nov. 6BuckD-M-074-O2-RA75 private land onlyOct. 29-Nov. 6BuckD-M-074-O2-RA7676Oct. 29-Nov. 6BuckD-M-075-O3-RANov. 12-18BuckD-M-075-O3-RAD90 private land onlyDec. 1-BuckD-M-075-O3-RA90 private land onlyOct. 29-Nov. 6BuckD-M-075-O3-R		/1, 711	Nov. 12–18			
1, 711 private land only 0ct. 29-Nov. 6 Buck D-M-071-P2-R A 72, 73 0ct. 29-Nov. 6 Buck D-M-071-P3-R A 72, 73 0ct. 29-Nov. 6 Buck D-M-072-O2-R A 72, 73 0ct. 29-Nov. 6 Buck D-M-072-O3-R A 72 0ct. 29-Nov. 6 DE DF-072-P2-R B 72 0ct. 29-Nov. 6 DE DF-072-P3-R B 72 Sept. 1-30 private land only Sept. 1-30 rov. 12-18 De DF-072-P3-R B 73 Soft.0- Buck D-F-072-P3-R B B 74 0ct. 29-Nov. 6 Buck D-M-072-P3-R A 74 Oct. 29-Nov. 6 Buck D-M-072-P3-R A 74 Sept. 3-11 seutr Buck D-M-074-C3-R A 74 Sept. 3-11 Nov. 12-18 Buck D-M-074-O3-R A 74 Oct. 29-Nov. 6 Buck D-M-074-O3-R A 74 Oct. 29-Nov. 6 Buck D-M-074-O3-R A 75, 751 Oct. 29-Nov. 6	71		Nov. 23–27	Buck	D-M-0/1-O4-R	A
onlyNov. 12–18BuckD-M-071-03-RA72, 73Oct. 29–Nov. 6BuckD-M-072-O3-RANov. 12–18BuckD-M-072-O3-RANov. 23–27BuckD-M-072-O3-RAPrivateOct. 29–Nov. 6DefD-F072-P2-RB72, 73Oct. 29–Nov. 6DefD-F072-P3-RB72, 73Sept. 1–30DoeD-F-072-P3-RB73Sept. 1–30DoeD-F-072-P3-RA74Sept. 1–30DoeD-F-072-P3-RA74Sett. 1–130BuckD-M-072-P3-RA74Sett. 3–11BuckD-M-072-P3-RA74Sett. 3–11BuckD-M-074-D3-RA74Sett. 3–11BuckD-M-074-O3-RA74Oct. 29–Nov. 6BuckD-M-074-O3-RA74Oct. 29–Nov. 6BuckD-M-074-O3-RA74Oct. 29–Nov. 6BuckD-M-074-O3-RA74Oct. 29–Nov. 6BuckD-M-074-O3-RA75, 751Nov. 12–18BuckD-M-074-O3-RA7676, Nov. 12–18BuckD-M-075-O3-RA77, 75, 751Oct. 29–Nov. 6BuckD-M-075-O3-RA76, 75, 751Oct. 29–Nov. 6BuckD-M-075-O3-RA76, 75, 751Oct. 29–Nov. 6BuckD-M-075-O3-RA76, 75, 751Oct. 29–Nov. 6BuckD-M-075-O3-RA77, 78, 711Nov. 12–18Bu			Oct. 29-Nov. 6	Buck	D-M-071-P2-R	А
Out, 29-Nov. 6BuckD-M-072-O2-RA72, 73Oct. 29-Nov. 6BuckD-M-072-O3-RANov. 23-27BuckD-M-072-O3-RA72, 73Oct. 29-Nov. 6DeeDF-072-P2-RB72, 73Nov. 12-18NewDef-072-P3-RB72, 73Sept. 1-30DoeDF-072-P3-RB72, 73Oct. 29-Nov. 6DeeDF-072-P3-RA72, 73Oct. 29-Nov. 6BuckD-M-072-P3-RA72, 73Oct. 29-Nov. 6BuckD-M-072-P3-RA72, 73Oct. 29-Nov. 6BuckD-M-072-P3-RA74Seutit 72TBuckD-M-072-P3-RA74Sov. 12-18BuckD-M-074-P3-RA74Oct. 29-Nov. 6BuckD-M-074-O2-RA74Oct. 29-Nov. 6BuckD-M-074-O2-RA74Oct. 29-Nov. 6BuckD-M-074-O2-RA74Nov. 12-18BuckD-M-074-P3-RA74Oct. 29-Nov. 6BuckD-M-074-P3-RA75, 751Nov. 12-18BuckD-M-075-O3-RA75, 751Nov. 12-18BuckD-M-075-O3-RA75, 751Oct. 29-Nov. 6BuckD-M-075-O3-RA76Oct. 29-Nov. 6BuckD-M-075-O3-RA75, 751Oct. 29-Nov. 6BuckD-M-075-O3-RA76Oct. 29-Nov. 6BuckD-M-075-O3-RA76Oct. 29-Nov. 6 <td></td> <td></td> <td>Nov 12 19</td> <td>Puele</td> <td>D M 071 D2 D</td> <td>٨</td>			Nov 12 19	Puele	D M 071 D2 D	٨
72, 73Nov. 12–18BuckD-M-072-O3-RANov. 23–27BuckD-M-072-O4-RA72PrivateNov. 23–27BuckD-F-072-P2-RB72PrivateSept. 1–30DoeD-F-072-P3-RB72, 73Sept. 1–30DoeD-F-072-P3-RA74Sept. 1–30DoeD-F-072-P3-RA75, 50 f Colo184 and U.S. 160Nov. 12–18BuckD-M-072-P2-R74Oct. 29–Nov. 6BuckD-M-072-P3-RA75See unit 72Oct. 29–Nov. 6BuckD-M-074-E1-R74Sept. 3–11BuckD-M-074-O2-RA74Oct. 29–Nov. 6BuckD-M-074-O2-RA74Oct. 29–Nov. 6BuckD-M-074-O2-RA74Oct. 29–Nov. 6BuckD-M-074-O2-RA74Oct. 29–Nov. 6BuckD-M-074-O2-RA74Nov. 12–18BuckD-M-074-O3-RA74Nov. 12–18BuckD-M-075-O2-RA75Nov. 12–18BuckD-M-075-O3-RA75Nov. 12–18BuckD-M-075-O3-RA75Nov. 12–18BuckD-M-075-O3-RANov. 23–27BuckD-M-075-O3-RA76Oct. 29–Nov. 6BuckD-M-075-O3-RANov. 12–18BuckD-M-075-O3-RANov. 12–18BuckD-M-075-O3-RANov. 23–27BuckD-M-075-O3-RA		only				
Nov. 23-27BuckD-M-072-O4-RANew Private and onlyOct. 29-Nov. 6Dev DoeD-F-072-P3-RBNov. 12-18Doe DoeD-F-072-P3-RB72, -73 private land only -73 S of ColoSept. 1-30 EarlyDoe DoeD-F-072-P3-RB73Sept. 1-30 EarlyOut. 29-Nov. 6BuckD-M-072-P3-RA74 above imberlineOct. 29-Nov. 6BuckD-M-072-P3-RA74 above imberlineCt. 29-Nov. 6BuckD-M-074-E1-RA74 above imberlineOct. 29-Nov. 6BuckD-M-074-E1-RA74 above private land onlyOct. 29-Nov. 6BuckD-M-074-P3-RA74 above imberlineOct. 29-Nov. 6BuckD-M-074-P3-RA74 above private land onlyOct. 29-Nov. 6BuckD-M-074-P3-RA74 above private land onlyOct. 29-Nov. 6BuckD-M-074-P3-RA74 private land onlyOct. 29-Nov. 6BuckD-M-075-O2-RA75 private land onlyOct. 29-Nov. 6BuckD-M-075-O3-RA75 private land onlyOct. 29-Nov. 6BuckD-M-075-P3-RA75 private land onlyOct. 29-Nov. 6BuckD-M-075-P3-RA75 private land onlyOct. 29-Nov. 6BuckD-M-075-P3-RA76 75 private land onlyPartBuckD-M-075-P3-RA76 						
New 72 private land onlyOct. 29-Nov. 6 Nov. 12-18New Doe Doe Dif-072-P3-RB72, -73 private indiciant onlySept. 1-30 EarlyDoe Dif-072-P5-RB72, -73 private onlySept. 1-30 EarlyDoe Dif-072-P5-RA72, 73 private onlyCt. 29-Nov. 6BuckD-M-072-P2-RA72, 73 private imborlineCt. 29-Nov. 6BuckD-M-072-P2-RA74 above imborlineSept. 3-11 RafyBuckD-M-074-O2-RA74 above imborlineCt. 29-Nov. 6BuckD-M-074-O2-RA74 above imborlineSept. 3-11 RafyBuckD-M-074-O2-RA74 above imborlineCt. 29-Nov. 6BuckD-M-074-O2-RA74 above imborlineCt. 29-Nov. 6BuckD-M-074-O2-RA74 above imborlineCt. 29-Nov. 6BuckD-M-075-O3-RA74 above imborlineCt. 29-Nov. 6BuckD-M-075-O2-RA74 above imborlineCt. 29-Nov. 6BuckD-M-075-O2-RA75 private land inlyNov. 12-18BuckD-M-075-O3-RA75 private land inlyCt. 29-Nov. 6BuckD-M-075-O3-RA75 private land inlyDec. 1 private land inlyDec. 1 private landBuckD-M-075-O3-RA75 private land inlyDec. 1 private land inlyDec. 1 private landBuckD-M-077-O2-R <td></td> <td>/2, 73</td> <td></td> <td></td> <td></td> <td></td>		/2, 73				
NEXT 72 private land onlyOCC. 29-NOV. 6DoeD-F-072-P2-RB7273 private land onlySept. 1-30 EarlyDeeD-F-072-P3-RB72, -73 private land onlySept. 1-30 EarlyDoeD-F-072-P3-RB72, 73 private land onlyOct. 29-Nov. 6BuckD-M-072-P2-RA72, 73 private land onlyOct. 29-Nov. 6BuckD-M-072-P2-RA74 above timberlineOct. 29-Nov. 6BuckD-M-074-E1-RA74 private land onlyOct. 29-Nov. 6BuckD-M-074-E1-RA74 private land onlyOct. 29-Nov. 6BuckD-M-074-O2-RA74 private land onlyOct. 29-Nov. 6BuckD-M-074-O2-RA74 private land onlyOct. 29-Nov. 6BuckD-M-074-O2-RA74 private land onlyOct. 29-Nov. 6BuckD-M-075-O2-RA74 private land onlyNov. 12-18BuckD-M-075-O2-RA75, 751 private land onlyOct. 29-Nov. 6BuckD-M-075-O2-RA75, 751 private land onlyOct. 29-Nov. 6BuckD-M-075-O2-RA75, 751 private land onlyOct. 29-Nov. 6BuckD-M-075-P3-RA7676Oct. 29-Nov. 6BuckD-M-075-O3-RA77, 78, 771Dec. 1- private land onlyBuckD-M-075-P3-RB77, 78, 771Oct. 29-Nov. 6BuckD-M-075-O3-R </td <td></td> <td></td> <td>Nov. 23–27</td> <td></td> <td>D-M-072-O4-R</td> <td>A</td>			Nov. 23–27		D-M-072-O4-R	A
72 private land onlyNov. 12–18New Doe opeD-F-072-P3-RB7273 private land onlySept. 1–30 EarlyDoe DoeD-F-072-P5-RB73. of Colo184 and U.S. 160.ToreA73. of Colo184 and U.S. 160.Nov. 12–18BuckD-M-072-P3-RA74 above timberlineSept. 3–11 Sept. 3–11BuckD-M-072-P3-RA74 above timberlineSept. 3–11 Sept. 3–11BuckD-M-074-E1-RA74 above timberlineOct. 29–Nov. 6BuckD-M-074-Q2-RA74 above timberlineOct. 29–Nov. 6BuckD-M-074-Q2-RA74 above private land onlyOct. 29–Nov. 6BuckD-M-074-Q2-RA74 private land onlyOct. 29–Nov. 6BuckD-M-074-Q2-RA74 private land onlyOct. 29–Nov. 6BuckD-M-075-Q3-RANov. 12–18 private land onlyBuckD-M-075-Q3-RA75, 751 private land onlyOct. 29–Nov. 6BuckD-M-075-Q3-RANov. 12–18 private land onlyBuckD-M-075-Q3-RAANov. 12–18 private land onlyBuckD-M-075-Q3-RAANov. 12–18 private land onlyBuckD-M-075-Q3-RAANov. 12–18 private land onlyBuckD-M-075-Q3-RAANov. 12–18 private land onlyBuckD-M-075-Q3-RAANov.		NEW	Oct. 29–Nov. 6		D-F-072-P2-R	В
private land onlyNov. 23 - 27Doe USW DoeD-F-072-P3-RB72, -73 private land onlySept. 130 arity ate land onlyDoeD-F-072-P3-RB72, 73 private land onlyOct. 29-Nov. 6BuckD-M-072-P2-RA72, 73 private land onlyOct. 29-Nov. 6BuckD-M-072-P2-RA74 above timberlineSept. 311 any out. 218BuckD-M-074-C2-RA74 above timberlineSept. 311 any Nov. 12-18BuckD-M-074-C2-RA74 above timberlineOct. 29-Nov. 6BuckD-M-074-C2-RA74 above timberlineOct. 29-Nov. 6BuckD-M-074-C3-RA74 above timberlineOct. 29-Nov. 6BuckD-M-074-C3-RA74 above private land onlyNov. 12-18BuckD-M-075-C2-RA75, 751 private land onlyOct. 29-Nov. 6BuckD-M-075-C3-RANov. 12-18 private land onlyBuckD-M-075-C3-RANov. 23-27 private land onlyDecD-F-075-C3-RANov. 23-27 private land onlyDecD-F-075-C3-RANov. 23-27 private land onlyBuckD-M-075-C3-RANov. 23-27 private land onlyDecD-F-075-C3-RANov. 23-27 private land onlyDecD-F-075-C3-RANov. 23-27 private land onlyDecD-F-075-C3-RANov. 23-27 pr		-				
12 Nov. 23-27 Doe D-H-072-P4-R B 72, -73 private land only Sept. 1-30 Early Doe D-F-072-P5-R B 72, 73 private land only Oct. 29-Nov. 6 Buck D-M-072-P2-R A 73 see unit 72 Nov. 12-18 Buck D-M-074-E1-R A 74 74 Sept. 3-11 Early Buck + D-M-074-E1-R A 74 74 Sept. 3-11 Nov. 12-18 Buck + D-M-074-E1-R A 74 74 Sept. 3-11 Nov. 12-18 Buck D-M-074-O2-R A 74 74 Oct. 29-Nov. 6 Buck D-M-074-O2-R A 74 74 Oct. 29-Nov. 6 Buck D-M-074-O2-R A 74 Oct. 29-Nov. 6 Buck D-M-075-O2-R A 75 751 Nov. 12-18 Buck D-M-075-O2-R A Nov. 23-27 Dee D-F-075-O2-R A Buck D-M-075-O2-R A 75, 751 Nov. 12-18 Buck D-M-075-O2-R A Buck D-M-075-P3-R A 75, 751 private land Int. 12-18 Buck D-M-075-P3-R		private		Doe	D-F-072-P3-R	B
private land only Sept. 1-30 Early Dee bar D-F-072-P5-R Buck B -73 S of Colo 184 and U.S. 160.	72		Nov. 23–27		D-F-072-P4-R	В
72, 73 private land anly0ct. 29-Nov. 6BuckD-M-072-P2-RA73see unit 72Sept. 3-11 fariyBuckD-M-074-D2-RA74 dove timberlineSept. 3-11 fariyBuckD-M-074-O2-RA74 dove timberlineOct. 29-Nov. 6BuckD-M-074-O2-RA74 dove timberlineOct. 29-Nov. 6BuckD-M-074-O2-RA74 dove timberlineOct. 29-Nov. 6BuckD-M-074-O2-RA74 		private land only	Early	Doe	D-F-072-P5-R	В
private land onlyNov. 12–18BuckD-M-072-P3-RA73see unit 7255<			184 and U.S. 160			
private land only Nov. 12–18 Buck D-M-072-P3-R A 73 see unit 72 Sept. 3–11 Buck D-M-074-E1-R A 74 ábove timberline Sept. 3–11 Buck D-M-074-O2-R A 74 Oct. 29–Nov. 6 Buck D-M-074-P2-R A 70 Oct. 29–Nov. 6 Buck D-M-075-O2-R A 75, 751 Oct. 29–Nov. 6 Buck D-M-075-O2-R A 76 Oct. 29–Nov. 6 Buck D-M-075-O2-R A 75, 751 Dec D-F-075-O2-R A Dec D-F-075-O2-R A 76 Oct. 29–Nov. 6 Buck D-M-075-P3-R B B De D-F-075-P3-R B <td></td> <td></td> <td>Oct. 29-Nov. 6</td> <td>Buck</td> <td>D-M-072-P2-R</td> <td>А</td>			Oct. 29-Nov. 6	Buck	D-M-072-P2-R	А
73 see unit 72 see unit 72 74 Sept. 3–11 Buck + D-M-074-E1-R A 74 0ct. 29–Nov. 6 Buck D-M-074-O2-R A 74 0ct. 29–Nov. 6 Buck D-M-074-O2-R A 74 0ct. 29–Nov. 6 Buck D-M-074-O2-R A 74 0ct. 29–Nov. 6 Buck D-M-074-O3-R A 74 0ct. 29–Nov. 6 Buck D-M-074-O2-R A 74 0ct. 29–Nov. 6 Buck D-M-074-O3-R A 75 751 Oct. 29–Nov. 6 Buck D-M-075-O2-R A 76 0ct. 29–Nov. 6 Buck D-M-075-O2-R A 75, 751 Nov. 12–18 Buck D-M-075-O2-R A 76 Nov. 12–18 Buck D-M-075-O2-R A 76 Nov. 23–27 Buck D-M-075-P2-R B 77,751 Dec D-F-075-P2-R B Buck D-M-075-P2-R B 76 76 Oct. 29–Nov. 6 Buck D-M-075-P2-R B 77,75,751 Dec. 1– Dec D-F-075-P3-R A <				Duch		
74 above imberlineSept. 3-11 EarlyBuck + BuckD-M-074-E1-R D-M-074-Q2-RA74Oct. 29-Nov. 6BuckD-M-074-O2-RA74Oct. 29-Nov. 6BuckD-M-074-O4-RA74Oct. 29-Nov. 6BuckD-M-074-O4-RA74Oct. 29-Nov. 6BuckD-M-074-O2-RA74Oct. 29-Nov. 6BuckD-M-075-O2-RA75, 751Oct. 29-Nov. 6BuckD-M-075-O2-RA75, 751Nov. 12-18BuckD-M-075-O2-RANov. 23-27BuckD-M-075-O2-RA75, 751Nov. 12-18BuckD-M-075-O2-RANov. 23-27BuckD-M-075-O2-RANov. 23-27BuckD-M-075-O2-RANov. 23-27BuckD-M-075-P2-RBNov. 12-18BuckD-M-075-P2-RBNov. 23-27BuckD-M-075-P2-RBNov. 23-27BuckD-M-075-P2-RBNov. 23-27BuckD-M-075-P2-RBNov. 12-18BuckD-M-076-O2-RANov. 12-18BuckD-M-077-O2-RANov. 12-18BuckD-M-077-O3-RANov. 12-18BuckD-M-077-O3-RANov. 12-18BuckD-M-077-O3-RANov. 23-27DoeD-F-077-O3-RANov. 23-27DoeD-F-077-O3-RANov. 23-27BuckD-M-077-O3-RANov. 23-27Buck			INOV. 12–18	RUCK	D-M-0/2-P3-K	A
above timberlineSept. 3-11 farlyBuck + Buck - Buck D-M-074-E1-RA740ct. 29-Nov. 6Buck D-M-074-O2-RA74Nov. 12-18Buck D-M-074-O2-RA740ct. 29-Nov. 6Buck D-M-074-O2-RA740ct. 29-Nov. 6Buck D-M-074-P2-RA740ct. 29-Nov. 6Buck D-M-074-P2-RA75751Oct. 29-Nov. 6Buck D-M-075-O2-RA75, 7510ct. 29-Nov. 6Buck D-M-075-O2-RANov. 12-18Buck D-M-075-O2-RANov. 12-18Buck D-M-075-O2-RANov. 23-27Buck D-M-075-O2-RANov. 23-27Buck D-M-075-O2-RANov. 23-27Buck D-M-075-P3-RANov. 12-18Buck D-M-075-P3-RBNov. 12-18Buck D-M-075-P3-RBNov. 23-27Buck D-M-075-P3-RBNov. 23-27Buck D-M-075-P3-RBNov. 23-27Buck D-M-075-P3-RBNov. 12-18Buck D-M-076-O2-RANov. 12-18Buck D-M-076-O2-RANov. 12-18Buck D-M-077-O3-RANov. 12-18Buck D-M-077-O3-RANov. 12-18Buck D-M-077-O3-RANov. 23-27Buck D-M-077-O3-RANov. 23-27Buck D-M-077-O3-RANov. 23-27Buck D-M-077-O3-RANov. 23-27Buck D-M-077-O3-RANov. 23-27Buck D-M-077-O3-RANov. 23-27Buck D-M-077-O3-RA <tr< td=""><td>73</td><td></td><td></td><td></td><td></td><td></td></tr<>	73					
74 Nov. 12–18 Nov. 23–27 Buck Buck D-M-074-O3-R M-074-O4-R A 74 0ct. 29–Nov. 6 nov. 12–18 Buck D-M-074-O4-R A 74 0ct. 29–Nov. 6 Buck D-M-074-O4-R A 74 0ct. 29–Nov. 6 Buck D-M-074-O3-R A Nov. 12–18 Buck D-M-074-O2-R A 75, 751 Oct. 29–Nov. 6 Buck D-M-075-O2-R A Nov. 12–18 Buck D-M-075-O2-R A A Nov. 23–27 Dee D-F-075-O3-R A Buck D-M-075-O4-R A Nov. 23–27 Dee D-F-075-P3-R B Buck D-M-075-P3-R B Nov. 12–18 Buck D-M-075-P3-R B Buck D-M-075-P3-R B P15, 5751 Dec. 1– Jan. 15, 2023 Dee D-F-075-P3-R B B P25, 751 S of U.S. 160 only. Jan. 15, 2023 Dee D-F-077-P3-R A Doc D-F-077-02-R A Nov. 12–18 <td< td=""><td></td><td>above</td><td>Early</td><td></td><td></td><td>A</td></td<>		above	Early			A
Nov. 23–27 Buck D-M-074-O4-R A 74 private land only Oct. 29–Nov. 6 Buck D-M-074-O4-R A Nov. 12–18 Buck D-M-074-P2-R A 74 private land only Nov. 12–18 Buck D-M-075-O2-R A 75, 751 Oct. 29–Nov. 6 Buck D-M-075-O2-R A 75, 751 Nov. 12–18 Buck D-M-075-O2-R A 75, 751 Oct. 29–Nov. 6 Buck D-M-075-O3-R A Nov. 23–27 Buck D-M-075-O4-R A 0ct. 29–Nov. 6 Buck D-M-075-P3-R A Nov. 23–27 Buck D-M-075-P3-R B Nov. 23–27 Buck D-M-075-P3-R B Nov. 23–27 Buck D-M-075-P3-R B Nov. 23–27 Buck D-M-076-O2-R A Nov. 23–27 Buck D-M-076-O2-R A Nov. 12–18 Buck D-M-076-O2-R A Nov. 12–18 Buck D-M-076-O2-R A						-
74 private land only 0ct. 29–Nov. 6 Nov. 12–18 Buck D-M-074-P2-R A 74 private land only 0ct. 29–Nov. 6 Oct. 29–Nov. 6 Dec Buck D-M-075-O2-R A 75, 751 0ct. 29–Nov. 6 Dec Buck D-M-075-O2-R A 75, 751 0ct. 29–Nov. 6 Dec Buck D-M-075-O2-R A 75, 751 0ct. 29–Nov. 6 Dec Dec D-F-075-O2-R A 75, 751 0ct. 29–Nov. 6 Doc Buck D-M-075-O2-R A 75, 751 0ct. 29–Nov. 6 Doc Buck D-M-075-O2-R A 75, 751 0ct. 29–Nov. 6 Doc Buck D-M-075-P2-R B Nov. 12–18 Buck D-M-075-P2-R B B Nov. 23–27 Dec D-F-075-P2-R B B Nov. 23–27 Buck D-M-075-P2-R B B Nov. 23–27 Dec D-F-075-P3-R B B Nov. 12–18 Buck D-M-076-O2-R A A Nov. 12–18 Buck D-M-077-O3-R A Nov. 12–18 Buck D-M-077-O3-R A Nov. 23–27 Dec D-F-077-O3-R A Nov. 23–27 Dec D-F-077-O3-R A Nov. 23–27 <td>74</td> <td>74</td> <td>Nov. 12–18</td> <td></td> <td></td> <td></td>	74	74	Nov. 12–18			
private land only Oct. 29 - Nov. 6 Oct. 8 D-M-074-P3-R A 75, 751 0ct. 29 - Nov. 6 Buck D-M-074-P3-R A 75, 751 0ct. 29 - Nov. 6 Buck D-M-075-O2-R A 75, 751 0ct. 29 - Nov. 6 Buck D-M-075-O2-R A Nov. 12-18 Buck D-M-075-O3-R A Nov. 23-27 Buck D-M-075-O3-R A Nov. 23-27 Buck D-M-075-O3-R A Nov. 23-27 Buck D-M-075-P3-R A Nov. 12-18 Buck D-M-075-P3-R A Nov. 23-27 Dec D-F-075-P3-R B Nov. 23-27 Dec D-F-075-P3-R B Nov. 23-27 Dec D-F-075-P3-R B Nov. 12-18 Dec D-F-075-P3-R B Nov. 12-18 Buck D-M-076-O2-R A Nov. 12-18 Buck D-M-077-O3-R A Nov. 12-18 Buck D-M-077-O3-R A Nov			Nov. 23–27	Buck	D-M-074-O4-R	A
only Nov. 12–18 Buck D-M-074-P3-R A 75, 751 Oct. 29–Nov. 6 Buck D-M-075-O2-R A 75, 751 Nov. 12–18 Buck D-M-075-O2-R A 75, 751 Nov. 12–18 Buck D-M-075-O2-R A 75, 751 Private land only Deteroff-075-O3-R A 75, 751 Dec. 1– Buck D-M-075-O4-R A 76, 75, 751 Dec. 1– Dee D-F-075-P3-R B Nov. 23–27 Buck Dee D-F-075-P3-R A Nov. 23–27 Buck De-M-075-P3-R A Nov. 23–27 Buck De-M-075-P3-R B Nov. 23–27 Buck De-M-075-P3-R B Nov. 23–27 Buck De-M-075-P3-R B Nov. 12–18 Dec D-F-075-P3-R B Nov. 12–18 Buck D-M-076-O2-R A Nov. 12–18 Buck D-M-077-O2-R A Nov. 12–18 Buck D-M-077-O2-R <td></td> <td>1</td> <td>Oct. 29-Nov. 6</td> <td>Buck</td> <td>D-M-074-P2-R</td> <td>А</td>		1	Oct. 29-Nov. 6	Buck	D-M-074-P2-R	А
75 75, 751 Oct. 29–Nov. 6 Buck. D-M-075-O2-R A 75, 751 Nov. 12–18 Buck. D-M-075-O2-R A 76 75, 751 Oct. 29–Nov. 6 Buck. D-M-075-O3-R A 75, 751 Nov. 12–18 Buck. D-M-075-O3-R A 76 75, 751 Oct. 29–Nov. 6 Buck. D-M-075-P3-R A 76 75, 751 Private land only Nov. 12–18 Buck. D-M-075-P3-R A 77 76 76 Oct. 29–Nov. 6 Buck. D-M-075-P3-R A 77 76 76 Oct. 29–Nov. 6 Buck. D-M-075-P3-R B 77 76 76 Oct. 29–Nov. 6 Buck. D-M-076-O2-R A 77 76 76 Oct. 29–Nov. 6 Buck. D-M-076-O3-R A 77 77, 78, 771 Dec. 1– Doe D-F-077-O3-R A 77, 78, 771 Nov. 12–18 Buck. D-M-076-O3-R A				<u>.</u>		
75, 751 Oct. 29–Nov. 6 Nov. 12–18 Doe Buck D-F-075-O2-R M-075-O3-R A A Doe 75, 751 Nov. 12–18 Buck D-M-075-O3-R A 70, 757 Anov. 23–27 Dee D-F-075-O3-R A 75, 751 Dec D-F-075-O4-R A 75, 751 Dec D-F-075-O4-R A 70 75, 751 Dec D-F-075-P3-R B Nov. 12–18 Buck D-M-075-P3-R A Nov. 23–27 Dee D-F-075-P3-R B Nov. 23–27 Dec D-F-075-P3-R B Nov. 23–27 Dec D-F-075-P3-R B Nov. 23–27 Dec D-F-075-P3-R B P75, 9751 S of U.S. 160 only. Dec D-F-075-P3-R B P75 751 S of U.S. 160 only. Dec D-F-077-02-R A Nov. 12–18 Buck D-M-076-02-R A Nov. 12–18 Buck D-M-077-03-R A Nov. 23–27 Buck D-M-077-03-R A <tr< td=""><td></td><td>only</td><td>Nov. 12–18</td><td>Buck</td><td>D-M-074-P3-R</td><td>A</td></tr<>		only	Nov. 12–18	Buck	D-M-074-P3-R	A
75, 751 Nov. 12–18 Buck D-M-075-03-R A Nov. 23–27 Buck D-M-075-03-R A Nov. 23–27 Buck D-M-075-03-R A Doe D-F-075-03-R A Nov. 23–27 Buck D-M-075-03-R A Doe D-F-075-04-R A A Doe D-F-075-03-R A A Doe D-F-075-04-R A A Doe D-F-075-P2-R B B Drivate land Nov. 12–18 Buck D-M-075-P3-R A Doe D-F-075-P3-R B B B B B C A P75, #51 Dec.1- Da Doe D-F-075-P3-R B B Idt Det D-F-075-P5-R B B B D A D D F-077-03-R A Nov. 12–18 Buck D-M-077-02-R A D D F-077-03-R A Nov. 23-27		75, 751	Oct 20 Nov 6	Buck	D-M-075-O2-R	А
75,751 NOV. 12–18 Doe D-F-075-O3-R A Nov. 23–27 Buck D-M-075-O4-R A 75,751 Private land only Oct. 29–Nov. 6 Buck D-M-075-P2-R A 75,751 Private land only Nov. 12–18 Buck D-M-075-P2-R A 70 75,751 Dec. 1– Buck D-M-075-P3-R A 76 76 Dec. 1– Buck D-M-075-P3-R B 76 76 Dec. 1– Doe D-F-075-P3-R B 77 76 Oct. 29–Nov. 6 Buck D-M-075-P3-R A 77 76 Oct. 29–Nov. 6 Buck D-M-075-P3-R A 77 76 Oct. 29–Nov. 6 Buck D-M-076-O2-R A 77 78,771 Nov. 12–18 Buck D-M-077-O2-R A 77,78,771 Nov. 23–27 Doe D-F-077-O3-R A Nov. 23–27 Doe D-F-077-O3-R A Nov. 23–27 D			000.29-1100.0			А
75 75,751 private land only 0ct. 29–Nov. 6 Uct. 29–Nov. 6 0ct. 29–Nov. 7 0ct. 29–Nov			Nov. 12-18			
NOV. 23-27 Doe D-F-075-O4-R A 75, 751 Oct. 29-Nov. 6 Buck D-M-075-P2-R A Doe D-F-075-P2-R A Doe D-F-075-P2-R A Private land Nov. 12-18 Buck D-M-075-P3-R A Private land Dec D-F-075-P3-R A Nov. 23-27 Doe D-F-075-P3-R A Portate land Dec D-F-075-P3-R A Portate land Dec D-F-075-P3-R A Portate land Dec De-F-075-P4-R B Portate land Dec De-F-075-P5-R B Portate land Doc D-F-075-P5-R B Portate land Oct. 29-Nov. 6 Buck D-M-076-02-R A Nov. 12-18 Buck D-M-077-03-R A Dec D-F-077-03-R A Nov. 23-27 Buck D-M-077-03-R A Nov. 23-27 Buck D-M-077-03-R A Nov. 23-27 Buck D-M-077-03-R						
75 75,751 private land only Oct. 29–Nov. 6 Nov. 12–18 Buck Doe De D-H-075-P2-R De A 75,751 private land only Nov. 12–18 Buck Doe D-H-075-P3-R De A 76 75,751 private land only Dec. 1– De D-H-075-P3-R De A 76 76 0ct. 29–Nov. 6 private land only Buck De D-H-075-P3-R De A 76 76 0ct. 29–Nov. 6 Nov. 12–18 Buck Doe D-H-076-O2-R D-H-075-P5-R A 77 76 76 Oct. 29–Nov. 6 Nov. 12–18 Buck D-M-077-O2-R A 77, 78, 771 Nov. 12–18 Buck D-M-077-O3-R A 77, 78, 771 Nov. 12–18 Buck D-M-077-O3-R A Nov. 23–27 Doe D-F-077-O3-R A Nov. 23–27 Doe D-F-077-O3-R A Nov. 23–27 Buck D-M-077-P3-R A Nov. 23–27 Buck D-M-077			Nov. 23–27			
75 75, 751 private land only 0ct. 29-Nov. 6 Nov. 12-18 Doe Buck D-F-075-P2-R Doe B Nov. 23-27 Doe Drivate land only Nov. 23-27 Doe D-F-075-P3-R Doe B *75, *751 Dec. 1- private land only Dec. 1- Jan. 15, 2023 Late Doe D-F-075-P4-R Doe B *75, *751 Dec. 1- private land only Dec. 1- Jan. 15, 2023 Late Doe D-F-075-P5-R Doe B *76 76 Oct. 29-Nov. 6 Buck D-M-076-O2-R Doe A 76 0ct. 29-Nov. 6 Buck D-M-077-O2-R Doe A 77, 78, 771 Nov. 12-18 Buck D-M-077-O2-R Doe A 70, 78, 771 Nov. 23-27 Doe D-F-077-O2-R Doe A 77, 78, 771 Nov. 23-27 Buck D-M-077-P3-R A A Nov. 23-27 Buck D-M-077-P3-R A A A Nov. 23-27 Buck D-M-077-P3-R A A Nov. 23-27 Buck D-M-077-P3-R A A Nov. 23-27 Buck D-M-077-P3-R A						
75, 751 private land only Nov. 12–18 Nov. 23–27 Buck Doe D-M-075-P3-R Doe A =75, =751 private land only Dec. 1– jan. 15, 2023 Late Buck Doe D-F-075-P3-R Doe B 76 76 Dec. 1– private land only Dec. 1– jan. 15, 2023 Late Doe D-F-075-P5-R Doe B 76 76 Oct. 29–Nov. 6 Nov. 12–18 Buck D-M-077-O2-R Doe A 77 78, 771 Nov. 12–18 Buck Doe D-F-077-O2-R Doe A 77, 78, 771 Nov. 12–18 Buck Doe D-F-077-O2-R Doe A 70, 78, 771 Nov. 23–27 Doe D-F-077-O2-R Doe A 70, 78, 771 Nov. 23–27 Buck Doe D-M-077-O3-R Doe A 70, 78, 771 Nov. 23–27 Buck Doe D-M-077-O4-R Doe A Nov. 23–27 Buck D-M-077-P3-R Doe A A Nov. 23–27 Buck D-M-077-P3-R Doe A A Nov. 23–27 Buck D-M-077-P3-R Doe A A 79, 791 Oct. 29-Nov. 6 Nov. 23–27 <td< td=""><td></td><td></td><td>Oct. 29-Nov. 6</td><td></td><td></td><td></td></td<>			Oct. 29-Nov. 6			
private land only Nov. 12–18 Buck Dee D-H-075-P3-R Doe B Nov. 23–27 Buck D-M-075-P4-R A Doe D-F-075-P3-R B #75, #751 Dec. 1– private land only Dee D-F-075-P3-R B #75, #751 Dec. 1– private land Dae D-F-075-P5-R B #75, #751 S of U.S. 160 only. Doe D-F-076-O2-R A Nov. 12–18 Buck D-M-076-O2-R A Nov. 12–18 Buck D-M-077-O2-R A Nov. 12–18 Buck D-M-077-O3-R A Nov. 23–27 Buck D-M-077-P3-R A Nov. 23–27 <t< td=""><td>75</td><td>75, 751</td><td></td><td></td><td></td><td></td></t<>	75	75, 751				
Only Buck D-M-075-P4-R A •75, •751 Dec. 1- private land only Dec. 1- lan. 15, 2023 Doe D-F-075-P4-R B •75, •751 Jan. 15, 2023 Doe D-F-075-P5-R B •75, •751 Jan. 15, 2023 Doe D-F-075-P5-R B •76 76 Oct. 29-Nov. 6 Buck D-M-076-O2-R A Nov. 12-18 Buck D-M-077-O2-R A Oct. 29-Nov. 6 Dee D-F-077-O2-R A Nov. 12-18 Buck D-M-077-O2-R A Nov. 23-27 Dee D-F-077-O3-R A Nov. 23-27 Buck D-M-077-O4-R A Nov. 23-27 Dee D-F-077-P3-R A Nov. 23-27 Buck D-M-077-O4-R A Nov. 23-27 Buck D-M-077-P3-R A Nov. 23-27 Buck D-M-077-P3-R A Nov. 23-27 Buck D-M-077-P3-R A Nov. 23-27 Buck D-M-077-P3-R A Nov. 23-27 Buck D-F-077-P5-R		private land	Nov. 12–18	_		
Nov. 23–27 Doe D-F-075-P4-R B =75, =751 Dec. 1– private land Dec. 1– jan. 15, 2023 Doe D-F-075-P5-R B =75, 7515 of U.S. 160 only. Doe D-F-075-P5-R B 76 76 Oct. 29–Nov. 6 Buck D-M-076-O2-R A Nov. 12–18 Buck D-M-077-O3-R A Oct. 29–Nov. 6 Buck D-M-077-O3-R A Nov. 12–18 Buck D-M-077-O3-R A Nov. 23–27 Buck D-M-077-O3-R A Nov. 23–27 Buck D-M-077-O3-R A Nov. 23–27 Buck D-M-077-P2-R A Nov. 23–27 Buck D-M-077-P3-R A Nov. 23–27 Buck D-M-079-O2-R A						
•75, •751 private land only Dec. 1- jan. 15, 2023 late Doe D-F-075-P5-R B 76 0.01/2			Nov. 23–27	_		
•75, 751 S of U.S. 160 only. 9 76 0ct. 29-Nov. 6 Buck D-M-076-O2-R A Nov. 12-18 Buck D-M-076-O3-R A 76 76 0ct. 29-Nov. 6 Buck D-M-076-O2-R A 77, 78, 771 0ct. 29-Nov. 6 Buck D-M-077-O2-R A 77, 78, 771 Nov. 12-18 Buck D-M-077-O2-R A Nov. 23-27 Doe D-F-077-O3-R A Nov. 23-27 Doe D-F-077-O4-R A Nov. 23-27 Buck D-M-077-O4-R A Nov. 23-27 Buck D-M-077-P3-R A Nov. 23-27 Buck D-F-077-P5-R B Buck D-M-079-O2-R		private land only	Jan. 15, 2023 <i>Late</i>			
70 70 Nov. 12–18 Buck D-M-076-O3-R A 77, 78, 771 0ct. 29–Nov. 6 Buck D-M-077-O2-R A 77, 78, 771 Nov. 12–18 Buck D-M-077-O3-R A Nov. 12–18 Buck D-M-077-O3-R A Nov. 23–27 Buck D-F-077-O3-R A Nov. 23–27 Buck D-M-077-O4-R A 0ct. 29–Nov. 6 Buck D-M-077-O4-R A Nov. 12–18 Buck D-M-077-P3-R A Nov. 12–18 Buck D-M-077-P3-R A Nov. 23–27 Buck D-M-079-O2-R A Nov. 12–18 Buck D-M-079-O2-R A Nov. 12–18 B		•75,751 So				
77 78,771 Nov. 12–18 Buck Buck D-M-076-03-R Dec A 77,78,771 0ct. 29–Nov. 6 Buck Dec D-F.077-02-R Dec A Nov. 12–18 Buck Dec D-F.077-02-R Dec A Nov. 23–27 Buck Dec D-F.077-03-R Dec A 77,78,771 Oct. 29–Nov. 6 Nov. 23–27 Buck Dec D-F.077-03-R Dec A 70,78,771 Oct. 29–Nov. 6 Nov. 12–18 Buck D-M-077-P3-R A Nov. 12–18 Buck D-M-077-P3-R A Nov. 12–18 Buck D-M-077-P3-R A Nov. 23–27 Buck Dec D-M-077-P3-R A Nov. 23–27 Buck Dec D-M-077-P3-R A Nov. 12–18 Buck D-M-077-P3-R A Nov. 23–27 Buck Dec D-F-077-P5-R B R Nov. 12–18 Buck D-M-079-02-R A Nov. 12–18 Buck D-M-079-02-R A Nov. 23–27 Buck D-M-079-03-R A Nov. 23–27 Buck D-M-079-02-R A Nov. 23–27 Buck D-M-079	76	76				
77, 78, 771 Oct. 29-NOV. 6 Doe D-F-077-O2-R A 77, 78, 771 Nov. 12–18 Buck D-M-077-O3-R A 70 Nov. 23–27 Doe D-F-077-O4-R A 77, 78, 771 Nov. 23–27 Doe D-F-077-O4-R A 77, 78, 771 Oct. 29-Nov. 6 Buck D-M-077-P3-R A 70, 78, 771 Oct. 29-Nov. 6 Buck D-M-077-P3-R A 70, 78, 771 Oct. 29-Nov. 6 Buck D-M-077-P3-R A Nov. 12–18 Buck D-M-077-P3-R A Nov. 23–27 Buck D-M-077-P3-R A Dec. 1 Jan. 15, 2023 Doe D-F-077-P5-R B 8 see unit 77 Oct. 29-Nov. 6 Buck D-M-079-O2-R A 79, 791 Oct. 29-Nov. 6 Buck D-M-079-O2-R A Nov. 12-18 Buck D-M-079-O3-R A Nov. 23-27 Buck D-M-079-O3-R A Nov. 23-27 Buck D-M-079-O3-R			Nov. 12–18			
77 78,771 Nov. 12–18 Buck Doe D-F-0/7-02-R D-F-077-03-R A Nov. 12–18 Buck Doe D-F-077-03-R A Nov. 23–27 Doe D-F-077-03-R A Doe D-F-077-03-R A Nov. 23–27 Doe D-F-077-04-R A Drivate land only Oct. 29–Nov. 6 Buck D-M-077-P2-R A Nov. 12–18 Buck D-M-077-P3-R A A Nov. 23–27 Buck D-M-077-P3-R A Nov. 23–27 Buck D-F-077-P5-R B Late Doe D-F-077-P5-R A Nov. 12–18 Buck D-M-079-02-R A Nov. 23–27 Buck D-M-079-02-R A Nov. 23–27 Buck D-M-079-03-R A Nov. 23–27 Buck			Oct. 29-Nov. 6			
77, 78, 771 Nov. 12–18 Doe D-F-077-O3-R A Nov. 23–27 Buck D-M-077-O4-R A 77, 78, 771 Nov. 12–18 Buck D-M-077-O4-R A 77, 78, 771 Nov. 12–18 Buck D-M-077-P3-R A 70, 78, 771 Nov. 12–18 Buck D-M-077-P3-R A 70, 78, 771 Nov. 23–27 Buck D-M-077-P3-R A 70, 79, 791 Nov. 23–27 Buck D-M-077-P4-R A 79, 791 Oct. 29–Nov. 6 Buck D-M-079-O2-R A Nov. 12–18 Buck D-M-079-O3-R A 79, 791 Oct. 29–Nov. 6 Buck D-M-079-O3-R A Nov. 23–27 Buck D-M-079-O3-R A A 79 Sept. 1– Dec. 31 Doe D-F-079-P5-R B						
77 78 771 private land only 0ct. 29–Nov. 6 Nov. 23–27 Buck Dee Def-077-04-R A 77, 78, 771 private land only 0ct. 29–Nov. 6 Nov. 23–27 Buck Buck D-M-077-04-R A 70, 78, 771 private land only 0ct. 29–Nov. 6 Nov. 23–27 Buck Buck D-M-077-P2-R A 78 see unit 77 0ct. 29–Nov. 6 Dec Buck Dec D-F-077-P5-R B 79 79, 791 0ct. 29–Nov. 6 Nov. 23–27 Buck Dec D-H-079-O2-R A 79 Sept. 1– private land Dec. 31 Doe D-M-079-O4-R A		77, 78, 771	Nov. 12–18			
77 Nov. 23-27 Doe D-F-077-O4-R A 77, 78, 771 Oct. 29-Nov. 6 Buck D-M-077-P2-R A 77, 78, 771 Nov. 12-18 Buck D-M-077-P3-R A Private land only Nov. 23-27 Buck D-M-077-P3-R A Jan. 15, 2023 Doe D-F-077-P5-R B B 78 see unit 77 Oct. 29-Nov. 6 Buck D-M-079-O2-R A 79, 791 Oct. 29-Nov. 6 Buck D-M-079-O2-R A Nov. 12-18 Buck D-M-079-O2-R A Nov. 12-18 Buck D-M-079-O2-R A Nov. 23-27 Buck D-M-079-O2-R A Nov. 23-27 Buck D-M-079-O2-R A Nov. 23-27 Buck D-M-079-O3-R A Nov. 23-27 Buck D-M-079-O4-R A 79 Sept. 1- private land Dec. 31 Doe D-F-079-P5-R B						
77 Oct. 29–Nov. 6 Buck D-M-077-P2-R A 77, 78, 771 Nov. 12–18 Buck D-M-077-P3-R A <i>private land</i> Nov. 23–27 Buck D-M-077-P3-R A <i>private land</i> Dec. 1– Dec Nov. 23–27 Buck D-H-077-P5-R B B Dec Dec Dec Dec Dec Dec Dec Nov. 23–27 Buck D-F-077-P5-R B B Dec Nov. 23–27 Buck D-H-079-O2-R A Nov. 23–27 Buck D-M-079-O2-R A Nov. 23–27 Buck D-M-079-O3-R A Nov. 23–27 Buck D-M-079-O3-R A Nov. 23–27 Buck D-M-079-O3-R A Nov. 23–27 Buck D-M-079-O4-R A Dec Dec. 31 Dec D-F-079-P5-R B B	77		Nov. 23–27			
77, 78, 771 Nov. 12–18 Buck D-M-077-P3-R A Private land only Nov. 23–27 Buck D-M-077-P3-R A Dec. 1– Jan. 15, 2023 Doe D-F-077-P5-R B 78 see unit 77 0ct. 29–Nov. 6 Buck D-M-079-O2-R A 79, 791 Oct. 29–Nov. 6 Buck D-M-079-O3-R A 79 Sept. 1– private land Dec. 31 Doe D-M-079-O4-R B			Act 20 Nov 6			
In, ro, rule Nov. 23–27 Buck D-M-077-P4-R A private land only Dec. 1– Jan. 15, 2023 Doe D-F-077-P5-R B 78 see unit 77 0ct. 29–Nov. 6 Buck D-M-079-O2-R A 79, 791 Oct. 29–Nov. 6 Buck D-M-079-O2-R A Nov. 12–18 Buck D-M-079-O3-R A Nov. 23–27 Buck D-M-079-O4-R A P Sept. 1– private land Dec. 31 Doe D-F-079-P5-R B						
Involutional only Dec. 1– Jan. 15, 2023 Late Doe D-F-077-P5-R B 78 see unit 77 0ct. 29–Nov. 6 Buck D-M-079-O2-R A 79, 791 0ct. 29–Nov. 6 Buck D-M-079-O2-R A 79 Nov. 32–27 Buck D-M-079-O4-R A 79 Sept. 1– private land Dec. 31 Doe D-F-079-P5-R B						
Only Jan. 15, 2023 Dee D-F-077-P5-R B 78 see unit 77 0ct. 29–Nov. 6 Buck D-M-079-O2-R A 79, 791 Oct. 29–Nov. 6 Buck D-M-079-O2-R A 79, 791 Nov. 23–27 Buck D-M-079-O3-R A 79 Sept. 1– private land Dec. 31 Doe D-F-079-P5-R B				Such	2 977 1 - 11	
Late Late <thlat< th=""> Late Late L</thlat<>		only		Doe	D-F-077-P5-R	В
78 see unit 77 0ct. 29–Nov. 6 Buck D-M-079-O2-R A 79, 791 Nov. 12–18 Buck D-M-079-O3-R A Nov. 23–27 Buck D-M-079-O4-R A 79 Sept. 1– private land Dec. 31 Doe D-F-079-P5-R B			1. I I I I I I I I I I I I I I I I I I I			
Oct. 29–Nov. 6 Buck D-M-079-O2-R A 79, 791 Nov. 12–18 Buck D-M-079-O3-R A Nov. 23–27 Buck D-M-079-O4-R A 79 Sept. 1– private land Dec. 31 Doe D-F-079-P5-R B	78	see unit 77				
Nov. 23–27 Buck D-M-079-O4-R A 79 Sept. 1– private land Dec. 31 Doe D-F-079-P5-R B						А
79 Sept. 1– private land Dec. 31 Doe D-F-079-P5-R B		79, 791			D-M-079-O3-R	
private land Dec. 31 Doe D-F-079-P5-R B	79			Buck	D-M-079-O4-R	А
		1				
oniy Late				Doe	D-F-079-P5-R	В
		only	Late			

DEER

RIFLE — LIMITED LICENSES

UNIT	VALID GMUs	DATES	SEX	HUNT CODE	LIST
	GIVIUS	Oct. 29–Nov. 6	Buck	D-M-080-O2-R	A
80	80, 81	Nov. 12–18	Buck	D-M-080-O3-R	A
		Nov. 23–27	Buck	D-M-080-O4-R	Α
81	see unit 80				
	82, 86, 861 above	Sept. 10—18 <i>Early</i>	Buck +	D-M-082-E1-R	A
82	timberline	<u> </u>	Dl.	D 11 002 O2 D	
02	82	Oct. 29-Nov. 6	Buck Buck	D-M-082-O2-R	A
	02	Nov. 12–18 Nov. 23–27	Buck	D-M-082-O3-R D-M-082-O4-R	A A
	83	Oct. 29–Nov. 6	Buck	D-M-083-P2-R	A
83	private land	Nov. 12–18	Buck	D-M-083-P3-R	Α
	only	Nov. 23–27	Buck	D-M-083-P4-R	A
84	see unit 69				
	85, 851 Except	Oct. 29–Nov. 6	Buck	D-M-085-O2-R	A
	Bosque del Oso SWA	Nov. 12–18	Buck	D-M-085-O3-R	A
	= 85	Sept. 1–			
85	private land only	Dec. 31 Late	Doe	D-F-085-P5-R	C
		in area bounded a	n N by G	olo. 160; on E by	
				s 362 and 360, and	
		S side of LaVeta Tou			
		tion of CRs 360 an Colo. 12 and CRs 4			
	82, 86, 861	Sept. 10–18	50, 110		
	above timberline	Early	Buck +	D-M-082-E1-R	A
	69, 84, 86,	Oct. 29–Nov. 6	Buck	D-M-069-O2-R	A
86	691, 861	Nov. 12–18	Buck	D-M-069-O3-R	A
00		Nov. 23–27	Buck	D-M-069-O4-R	A
	69, 84, 86,	Oct. 29–Nov. 6	Buck	D-M-069-P2-R	A
	691, 861 private land		Doe	D-F-069-P2-R	B
	only	Nov. 12–18	Buck Doe	D-M-069-P3-R D-F-069-P3-R	A B
			Buck	D-M-087-O1-R	A
87		Oct. 29–Nov. 8	Doe	D-F-087-O1-R	A
Plains	87	Dec. 1–14	Buck	D-M-087-L1-R	A
		Late	Doe	D-F-087-L1-R	A
		0.1.20.11.0	Buck	D-M-088-O1-R	A
88		Oct. 29–Nov. 8	Doe	D-F-088-O1-R	Α
Plains	88	Dec. 1–14	Buck	D-M-088-L1-R	A
		Late	Doe	D-F-088-L1-R	А
		Oct. 29–Nov. 8	Buck	D-M-089-O1-R	A
89	89		Doe	D-F-089-O1-R	A
Plains		Dec. 1–14	Buck	D-M-089-L1-R	A
		Late	Doe	D-F-089-L1-R D-M-090-O1-R	A A
90		Oct. 29–Nov. 8	Buck Doe	D-W-090-O1-R	A
Plains	90	Dec. 1–14	Buck	D-M-090-L1-R	A
		Late	Doe	D-F-090-L1-R	А
		Oct. 29–Nov. 8	Buck	D-M-091-O1-R	Α
	91		Doe	D-F-091-O1-R	A
91		Dec. 1–14	Buck	D-M-091-L1-R	A
Plains	01	Late	Doe	D-F-091-L1-R	A
	91 private land	Dec. 1–14 <i>Late</i>	Buck	D-M-091-P5-R	A
	only	LUIC	Devel	D M 002 01 2	٨
		Oct. 29–Nov. 8	Buck Doe	D-M-092-O1-R D-F-092-O1-R	A A
	92	Dec. 1–14	Buck	D-M-092-L1-R	A
92		Late	Doe	D-F-092-L1-R	A
Plains	92	Dec 1 14			
	private land only	Dec. 1—14 <i>Late</i>	Buck	D-M-092-P5-R	A
		Oct 20 Nov 0	Buck	D-M-093-O1-R	A
93	02	Oct. 29–Nov. 8	Doe	D-F-093-O1-R	Α
Plains	93	Dec. 1–14	Buck	D-M-093-L1-R	А
		Late	Doe	D-F-093-L1-R	Α
		Oct 20 Nov 0	Buck	D-M-094-O1-R	А
94	04	Oct. 29–Nov. 8	Doe	D-F-094-O1-R	Α
Plains	94	Dec. 1–14	Buck	D-M-094-L1-R	А
		Late	Doe	D-F-094-L1-R	Α

UNIT	VALID GMUs	DATES	SEX	HUNT CODE	LIST			
		Oct. 29–Nov. 8	Buck	D-M-095-O1-R	A			
95	95	000.27 1100.0	Doe	D-F-095-O1-R	A			
Plains		Dec. 1–14	Buck	D-M-095-L1-R	A			
		Late	Doe	D-F-095-L1-R	A			
		Oct. 29–Nov. 8	Buck	D-M-096-O1-R	A			
	96	D. 1 14	Doe Buck	D-F-096-O1-R D-M-096-L1-R	A			
96		Dec. 1–14 Late	Doe	D-W-090-L1-R	A A			
Plains	96	Dec. 1–14						
	private land only	Late	Buck		A			
07		Oct. 29–Nov. 8	Buck Doe	D-M-097-O1-R D-F-097-O1-R	A			
97 Plains	97	Dec. 1–14	Buck	D-M-097-L1-R	A			
		Late	Doe	D-F-097-L1-R	Α			
		Oct. 29–Nov. 8	Buck	D-M-098-O1-R	Α			
98	98	UCL. 29-INUV. 0	Doe	D-F-098-O1-R	Α			
Plains	50	Dec. 1–14	Buck	D-M-098-L1-R	A			
		Late	Doe	D-F-098-L1-R	A			
99		Oct. 29–Nov. 8	Buck Doe	D-M-099-O1-R D-F-099-O1-R	A A			
Plains	99	Dec. 1–14	Buck	D-M-099-L1-R	A			
		Late	Doe	D-F-099-L1-R	A			
		Oct. 29–Nov. 8	Buck	D-M-100-O1-R	A			
100	100		Doe	D-F-100-O1-R	A			
Plains	100	Dec. 1–14	Buck	D-M-100-L1-R	A			
		Late	Doe	D-F-100-L1-R	A			
100		Oct. 29–Nov. 8	Buck Doe	D-M-101-O1-R D-F-101-O1-R	A A			
101 Plains	101	Dec. 1–14	Buck	D-F-101-O1-K D-M-101-L1-R	A			
		Late	Doe	D-F-101-L1-R	A			
			Buck	D-M-102-O1-R	A			
		Oct. 29–Nov. 8	Doe	D-W-102-O1-R	A			
	102	Dec. 1–14	Buck	D-M-102-L1-R	A			
102		Late	Doe	D-F-102-L1-R	A			
Plains	102	Oct. 29–Nov. 8	Buck	D-M-102-P1-R	A			
	private land		Doe	D-F-102-P1-R	B			
		Dec. 1–14	Buck	D-M-102-P5-R	A			
		Late	Doe Buck	D-F-102-P5-R D-M-103-O1-R	B			
		Oct. 29–Nov. 8	Doe	D-W-103-O1-R	A			
	103	Dec. 1–14	Buck +		A			
103		Late	Doe	D-F-103-L1-R	A			
Plains	103	Dec. 1–14	Buck	D-M-103-P5-R	A			
	private land only	Late	Doe	D-F-103-P5-R	В			
		a . a:	Buck	D-M-104-O1-R	A			
	10.1	Oct. 29–Nov. 8	Doe	D-F-104-O1-R	A			
	= 104	Dec. 1–14	Buck	D-M-104-L1-R	Α			
		Late	Doe	D-F-104-L1-R	A			
104	•104 Landowner permission is advisable before applying. Most land is private.							
Plains	= 104	Oct. 1–Dec. 31 <i>Late</i>	Doe	D-F-104-L3-R	C			
				rapahoe/Douglas/				
		rs; on E by CR 29, C 1; on S by CR 86/St						
		es Rd.; on W by C		. L. CHEITY CLEEK				
		Oct. 29–Nov. 8	Buck	D-M-105-O1-R	A			
105	105 106		Doe	D-F-105-O1-R	A			
Plains	105, 106	Dec. 1–14	Buck	D-M-105-L1-R	A			
100		Late	Doe	D-F-105-L1-R	A			
106 Plains	see unit 105							
		Oct 20 Nov 0	Buck	D-M-107-O1-R	Α			
107	107	Oct. 29–Nov. 8	Doe	D-F-107-O1-R	Α			
Plains	107	Dec. 1–14	Buck	D-M-107-L1-R	A			
		Late	Doe	D-F-107-L1-R	A			
		Oct. 29–Nov. 8	Buck	D-M-109-O1-R	Α			
		UCL. 29-110V. 0	D -					
109 Plains	109	Dec. 1–14	Doe Buck	D-F-109-O1-R D-M-109-L1-R	A A			

UNIT	VALID GMUs	DATES	SEX	HUNT CODE	LIST	
110 Diainc	110	Oct. 29–Nov. 8	Buck	D-M-110-O1-R	A	
Plains		0.1.20.11.0	Doe Buck	D-F-110-O1-R D-M-111-O1-R	A A	
Plains	111	Oct. 29–Nov. 8	Doe	D-F-111-O1-R	A	
112 Plains	112	Oct. 29–Nov. 8	Buck Doe	D-M-112-O1-R D-F-112-O1-R	A A	
113	113	Oct. 29–Nov. 8	Buck	D-M-113-O1-R	A	
Plains	115	UCL. 29-INUV. 0	Doe	D-F-113-O1-R	A	
114 Plains	114, 115	Oct. 29–Nov. 8	Buck Doe	D-M-114-O1-R D-F-114-O1-R	A A	
115	see unit 114	-	•			
Plains			Buck	D-M-116-O1-R	A	
116	116	Oct. 29–Nov. 8	Doe	D-F-116-O1-R	A	
Plains	110	Dec. 1–14	Buck	D-M-116-L1-R	A	
		Late	Doe Buck	D-F-116-L1-R D-M-117-O1-R	A A	
117		Oct. 29–Nov. 8	Doe	D-F-117-O1-R	A	
Plains	117	Dec. 1–14	Buck	D-M-117-L1-R	A	
		Late	Doe	D-F-117-L1-R	A	
118 Plains	118, 123	Oct. 29–Nov. 8	Buck Doe	D-M-118-O1-R D-F-118-O1-R	A A	
119	119	Oct. 29–Nov. 8	Buck	D-M-119-O1-R	A	
Plains 120	113		Doe Buck	D-F-119-O1-R D-M-120-O1-R	A A	
Plains	120, 121	Oct. 29–Nov. 8	Doe	D-W-120-O1-R	A	
121	see unit 120					
Plains			Buck	D-M-122-O1-R	A	
122	122, NEW 127 ,	Oct. 29–Nov. 8	Doe	D-F-122-O1-R	Α	
Plains	NEW 127, NEW 132	Dec. 1–14	Buck	D-M-122-L1-R	A	
123		Late	Doe	D-F-122-L1-R	A	
Plains	see unit 118	-				
124 Plains	124	Oct. 29–Nov. 8	Buck Doe	D-M-124-O1-R D-F-124-O1-R	A A	
TIUIIIS		0-+ 20 Nov 0	Buck	D-M-125-O1-R	A	
125	125,	Oct. 29–Nov. 8	Doe	D-F-125-O1-R	Α	
Plains	NEW 130	Dec. 1–14	Buck	D-M-125-L1-R	A	
		Late	Doe Buck	D-F-125-L1-R D-M-126-O1-R	A A	
126	126,	Oct. 29–Nov. 8	Doe	D-F-126-O1-R	A	
Plains	NEW 146	Dec. 1–14	Buck	D-M-126-L1-R	A	
127		Late	Doe	D-F-126-L1-R	A	
Plains	see unit 122					
128	1 28	Oct. 29–Nov. 8	Buck Doe	D-M-128-O1-R D-F-128-O1-R	A	
Plains	=128 Lando	wner permission is	advisab	le before applying.	A	
	•128 Landowner permission is advisable before applying. Most land is private.					
	NEW =129	Oct. 29–Nov. 8	Doe	D-M-129-01-R	A A	
129	1 29	Dec. 1–14	Buck	D-M-129-L1-R	Α	
Plains		Late	Doe	D-F-129-L1-R le before applying.	A	
		private.				
130 Plains	see unit 125					
riullis	121 221	Oct. 29–Nov. 6	Buck	D-M-131-O2-R	A	
	131, 231	Nov. 12–18	Buck	D-M-131-O3-R	A	
131	131, 231 private land	Oct. 29–Nov. 6	Either	D-E-131-P2-R	A	
	private land only	Nov. 12–18	Either	D-E-131-P3-R	A	
132	see unit 122					
Plains 133			Buck	D-M-133-O1-R	٨	
Plains	133	Oct. 29–Nov. 8	Doe	D-M-133-01-R	A A	
134	134	Oct. 29–Nov. 8	Buck	D-M-134-O1-R	A	
Plains 135			Doe Buck	D-F-134-O1-R D-M-135-O1-R	A A	
Plains	135	Oct. 29–Nov. 8	Doe	D-F-135-O1-R	A	
		Oct. 29–Nov. 8	Buck	D-M-136-O1-R	A	
136	136, 147	Dec. 1–14	Doe	D-F-136-O1-R	A	
Plains		Late	Buck	D-M-136-L1-R	A	
	136	Dec. 1–14 Late	Doe	D-F-136-L1-R	А	
l	k		•		÷	

		DATES	SEX	HUNT CODE	LIST	
	GMUs 137,	Oct. 29–Nov. 8	Buck	D-M-137-O1-R	A	
	NEW 138,		Doe	D-F-137-O1-R	A	
	NEW 143,	Dec. 1–14	Buck	D-M-137-L1-R	A	
137	NEW 144	Late	Doe	D-F-137-L1-R	A	
Plains	NEW 137, 138, 143, 144	Oct. 29–Nov. 8	Buck	D-M-137-P1-R	A	
	private land only		Doe	D-F-137-P1-R	B	
138 Plains	see unit 137					
		Oct. 29–Nov. 8		D-M-139-O1-R	A	
139	139,		Doe	D-F-139-O1-R	A	
Plains	NEW 145	Dec. 1–14	Buck		A	
		Late	Doe	D-F-139-L1-R D-M-140-O2-R	A A	
	= 140	Nov. 12–18		D-M-140-O2-R	A	
140	=140 See pu			for James M. John		
	SWA on page		•			
		Oct. 29–Nov. 8	Buck	•••••••••••••••••••••••••••••••••••••••	A	
141	141		Doe	D-F-141-O1-R	A	
Plains		Dec. 1–14	Buck	D-M-141-L1-R	A	
		Late	Doe	D-F-141-L1-R	A	
142	142	Dec. 1–14	Buck +		A	
Plains 143		Late	Doe	D-F-142-L1-R	A	
Plains	see unit 137					
144						
Plains	see unit 137					
145	see unit 139					
Plains 146						
Plains	see unit 126					
	Oct. 29–Nov. 8 Buck D-M-136-O1-F					
	136, 147		Doe	D-F-136-O1-R	A	
147	150, 177	Dec. 1–14	Buck	D-M-136-L1-R	А	
Plains		<i>Late</i> Dec. 1–14				
	147	Late	Doe	D-F-147-L1-R	A	
	14, 16, 161 Mt. Zirkel Wilderness	Sept. 10—18 <i>Early</i>	Buck	D-M-014-E1-R	A	
161	WIIUEITIESS	Sept. 29–Oct. 7	Buck	D-M-161-E1-R	A	
161	161	Early Oct. 29–Nov. 6	Buck	D-M-161-O2-R	А	
		Nov. 12–18	Buck	D-M-161-O2-R	A	
	6, 16, 17,	Nov. 23–27	Buck	D-M-006-O4-R	A	
	161, 171	Nov. 23–27 Sept. 29–0ct. 7	Buck	D-M-171-E1-R	A	
	171	Early				
171		Oct. 29-Nov. 6	Buck	D-M-171-O2-R	A	
	6 16 17	Nov. 12–18	Buck	D-M-171-O3-R	A	
	6, 16, 17, 161, 171	Nov. 23–27	Buck	D-M-006-O4-R	А	
181	see unit 27					
		Oct. 29-Nov. 6	Doe	D-F-009-O2-R	A	
	■ 9, 19, 191	Nov. 12–18	Doe	D-F-009-O3-R	A	
		Dec. 3–17	Doe	D-F-009-L1-R	А	
191		<i>Late</i> Oct. 29–Nov. 6	Buck	D-M-019-O2-R	A	
	10.101	Nov. 12–18	Buck	D-M-019-02-R	A	
	19, 191	Nov. 23–27	Buck	D-M-019-O4-R	A	
	=9 Landown	er permission is ad				
	Most land is					
			Duale	D M 201 O2 D	Δ	
201	201	Oct. 29–Nov. 6 Nov. 12–18	Buck + Buck +		A	

UNIT	VALID GMUs	DATES	SEX	HUNT CODE	LIST	
	dinos	Oct. 29–Nov. 6	Buck	D-M-011-O2-R	A	
		000.29-1000.0	Doe	D-F-011-O2-R	A	
	11, 211	Nov. 12–18	Buck	D-M-011-O3-R	A	
		Nov. 23–27	Doe Buck	D-F-011-O3-R D-M-011-O4-R	A A	
	211	Nov. 23–27	Doe	D-F-211-S4-R	A	
		ble area bounded				
	Yampa River,	on E by Colo. 13/2	789; on S	by Moffat CRs 17,		
211	32 ana 51; oi (Moffat CR 5		Lreek-Sti	rawberry Creek Rd.		
	11, 12, 13,					
	22, 23, 24,	Oct. 29–Nov. 6	Either	D-E-011-P2-R	A	
	211 	<u>.</u>				
	private land only	Nov. 12–18	Either	D-E-011-P3-R	A	
	11, 211					
	private land	Nov. 23–27	Either	D-E-011-P4-R	А	
214	only					
214	see unit 4 12, 24, 25,	-		1		
	26, 231	Sept. 3–11	Buck	D-M-012-E1-R	A	
	Flattops	Early	DUCK	D-INI-012-E1-K	A	
224	Wilderness	Oct 20 Nov 6	Duck	D M 121 O 2 D	٨	
231	131, 231	Oct. 29–Nov. 6 Nov. 12–18	<u>Buck</u> Buck	<u>D-M-131-O2-R</u> D-M-131-O3-R	A A	
	131, 231	Oct. 29–Nov. 6	Either	D-E-131-P2-R	A	
	private land					
201	only	Nov. 12–18	Either	D-E-131-P3-R	A	
301 361	see unit 3 see unit 35		•			
371	see unit 18		••••••			
		Oct. 29–Nov. 6	Buck	D-M-391-O2-R	Α	
	391, 461	Nov. 12–18	Buck	D-M-391-O3-R	A	
	-201 -461	Nov. 23-27	Buck	D-M-391-O4-R	A	
391	■391, ■461 private land	Oct. 29–Nov. 30 Sept. 1–Nov. 30	Buck	D-M-391-P5-R	В	
	only	Late	Doe	D-F-391-P5-R	C	
		andowner permiss	ion is ad	visable before		
	applying. Mo	st land is private. Oct. 29–Nov. 6	Buck	D-M-052-O2-R	A	
	52, 411,	Nov. 12–18	Buck	D-M-052-O2-R	A	
	521	Nov. 23–27	Buck	D-M-052-O4-R	Α	
	52, 411,	Oct. 29–Nov. 6	Buck	D-M-052-P2-R	Α	
	521	000.25-1000.0	DUCK	D W 052 12 W	л	
411	private land	Nov. 12–18	Buck	D-M-052-P3-R	А	
411	only		Dee			
		Sept. 1–Oct. 31 Aug. 15–25	Doe Either	D-F-411-P5-R D-E-411-P6-R	B	
	411 privato land	<i>Hunting area bounded on N by North Delta</i>				
	private land only	Canal, Tongue Creek and Fairview Rd.; on E by				
	í	unit boundary; on by 1550 Rd.	S by unit	boundary; on W		
421	see unit 41	oy 1550 nd.				
		Oct. 29–Nov. 6	Buck	D-M-004-O2-R	Α	
	4, 14, 214,	JCL. 27 NOV. 0	Doe	D-F-004-O2-R	A	
	441	Nov. 12–18	Buck Doe	D-M-004-O3-R D-F-004-O3-R	A A	
		Nov. 23–27	Buck	D-M-004-O3-R	A	
1	3, 4, 5, 14,					
441	214, 301,	Oct. 29–Nov. 6	Either	D-E-003-P2-R	A	
	441 private land					
	only	Nov. 12–18	Either	D-E-003-P3-R	A	
	4, 441					
	private land	Nov. 23–27	Either	D-E-004-P4-R	А	
	only					
	44, 45, 444 Holy Cross	Sept. 10–18	Buck	D-M-044-E1-R	A	
	Wilderness	Early	DUCK	ריי" בדי הוי ש	Λ	
		Oct. 29–Nov. 6	Buck	D-M-444-O2-R	Α	
	444	JCL. 27 NOV. 0	Doe	D-F-444-O2-R	B	
444	444	Nov. 12–18	Buck Doe	D-M-444-O3-R D-F-444-O3-R	A B	
		Nov. 23–27	Buck	D-F-444-03-K D-M-444-04-R	A	
	444	Oct. 29–Nov. 6	Either	D-E-444-P2-R	A	
	private land					
	only	Nov. 12–18	Either	D-E-444-P3-R	A	

UNIT	VALID GMUs	DATES	SEX	HUNT CODE	LIST	
461	see unit 391					
	471	Sept. 10—18 <i>Early</i>	Buck	D-M-471-E1-R	A	
	■43, 47, 471	Oct. 29–Nov. 6	Doe	D-F-043-K2-R	В	
	youth only	Nov. 12–18	Doe	D-F-043-K3-R	B	
		Oct. 29–Nov. 6	Buck Doe	D-M-043-O2-R D-F-043-O2-R	A B	
471	4 3, 47,	N 12, 10	Buck	D-M-043-O3-R	A	
4/1	471	Nov. 12–18	Doe	D-F-043-O3-R	B	
	43, 47, 471	Nov. 23–27	Buck	D-M-043-O4-R	A	
	private land	Oct. 29–Nov. 6 Nov. 12–18	Either Either	D-E-043-P2-R D-E-043-P3-R	A A	
	only				A	
	areas in the N	faroon Bells-Snow fs.usda.gov/	mass Wi	it required for some Iderness. More river		
	48, 56, 481,					
	561 above timberline	Sept. 10—18 <i>Early</i>	Buck	D-M-048-E1-R	A	
	48, 56, 481,	Oct. 29–Nov. 6	Buck	D-M-048-O2-R	Α	
	561	Nov. 12–18	Buck	D-M-048-O3-R	A	
481	481 private land	Oct. 29–Nov. 6	Doe	D-F-481-P2-R	B	
	only	Nov. 12–18	Doe	D-F-481-P3-R	В	
	■481 private land only	Sept. 1–0ct. 31	Doe	D-F-481-P5-R	C	
	•481 Huntable area bounded on N by Chaffee CRs 384A and 384; on E by the Arkansas River; on S by Chaffee CRs					
		, Gregg Dr., Chaffe				
	W by Chaffee		-	-		
500	see unit 50 50, = 500,	Oct. 29–Nov. 6	Buck	D-M-050-O2-R	Δ	
	= 501	Nov. 12–18	Buck	D-M-050-O2-R	A	
501		Oct. 29-Nov. 6	Doe	D-F-501-O2-R	A	
	= 501	Nov. 12–18 Nov. 23–27	Doe Buck	D-F-501-O3-R D-M-501-O4-R	A	
	=500, 501 S	ee "Land Closures &			~	
	59, 511	Oct. 29-Nov. 6	Buck	D-M-059-O2-R	A	
	57,511	Nov. 12–18	Buck	D-M-059-O3-R	A	
	511	Oct. 29–Nov. 6 Nov. 12–18	Doe Doe	D-F-511-O2-R D-F-511-O3-R	A A	
511		Nov. 23–27	Buck	D-M-511-O4-R	A	
	511	Oct. 29–Nov. 6	Doe	D-F-511-P2-R	В	
	private land	Nov. 12–18	Doe	D-F-511-P3-R	В	
	only	Nov. 23–27	Buck	D-M-511-P4-R	A	
	■512 Air Force	Oct. 1–Dec. 31	Buck	D-M-512-S1-R	A	
512	Academy		Doe	D-F-512-S1-R	A	
	•512 See spe See Air Force	ecial-use rules for c Academy under "C	losures i losures "	n this unit: ' nage 68		
521	see unit 52					
		Oct. 29–Nov. 6	Buck	D-M-551-O2-R	A	
551	551		Doe Buck	D-F-551-O2-R D-M-551-O3-R	A A	
	551	Nov. 12–18	Doe	D-F-551-O3-R	A	
	40 56 405	Nov. 23–27	Buck	D-M-551-O4-R	A	
	48, 56, 481, 561	Sept. 10—18	Durali	D M 0/0 F1 D		
	above	Early	Buck	D-M-048-E1-R	A	
561	timberline	Oct 20 New C	Dual			
	48, 56, 481, 561	Oct. 29–Nov. 6	Buck	D-M-048-O2-R	A	
	501	Nov. 12–18	Buck	D-M-048-O3-R	A	

UNIT	VALID GMUs	DATES	SEX	HUNT CODE	LIST	
	49, 57, 58,	Oct. 29–Nov. 6	Buck	D-M-049-O2-R	А	
	581	Nov. 12–18	Buck	D-M-049-O3-R	Α	
	58, 581	Oct. 29–Nov. 6	Doe	D-F-058-O2-R	А	
	10, 201	Nov. 12–18	Doe	D-F-058-O3-R	Α	
		Sept. 1–Oct. 31 Late	Doe	D-F-069-L1-R	C	
581	■69, ■581	 69, 581 Bounded on N by a straight line connecting U.S. 50 and North St.; on E by Mackenzie Ave./Fourmile Ln.; on S by a straight line connecting Pinion Ave. to Fre- mont CR 143, Fremont CR 143 and Tanner/ East Bear Gulch Trail 1333; on W by BLM and USFS boundary, Temple Canyon Rd. and U.S. 50. Note that only archery equipment and crossbows are allowed within city Imits. Rifles and any other firearm are 				
	• 591	prohibited. Oct. 1– Jan. 31, 2023	Buck	D-M-591-L1-R	A	
591	Fort Carson	Late	Doe	D-F-591-L1-R	Α	
	•591 See special-use rules for closures in this unit: see Fort Carson under "Closures," page 68.					
681	see unit 68					
682	see unit 68					

UNIT	VALID GMUs	DATES	SEX	HUNT CODE	LIST
	69, 84, 86, 691, 861	Oct. 29–Nov. 6	Buck	D-M-069-O2-R	Α
		Nov. 12–18	Buck	D-M-069-O3-R	A
	071,001	Nov. 23–27	Buck	D-M-069-O4-R	A
691	69, 84, 86,	Oct. 29-Nov. 6	Buck	D-M-069-P2-R	A
	691, 861	000.27 100.0	Doe	D-F-069-P2-R	В
	private land	Nov. 12–18	Buck	D-M-069-P3-R	А
	only	NOV. 12-18	Doe	D-F-069-P3-R	В
711	see unit 71	•	••••••		
		Oct. 29–Nov. 6	Buck	D-M-741-O2-R	Α
	741	Nov. 12–18	Buck	D-M-741-O3-R	А
		Nov. 23–27	Buck	D-M-741-O4-R	Α
	41 741	Oct. 29–Nov. 6	Buck	D-M-741-P2-R	Α
741		000.29-1101.0	Doe	D-F-741-P2-R	В
		Nov. 12–18	Buck	D-M-741-P3-R	A
	only		Doe	D-F-741-P3-R	В
		Nov. 23–27	Buck	D-M-741-P4-R	A
		101.25 27	Doe	D-F-741-P4-R	В
751	see unit 75	-			
771	see unit 77	Oct 20 Nave (Buck		٨
	79, 791	Oct. 29–Nov. 6	Buck	D-M-079-O2-R	A
		Nov. 12–18 Nov. 23–27	Buck	D-M-079-O3-R D-M-079-O4-R	A
791	791 private land only	Sept. 1–Dec. 31 Late	Doe	D-F-791-P5-R	B
	85, 851 Except	Oct. 29–Nov. 6	Buck	D-M-085-O2-R	A
051	Bosque del Oso SWA	Nov. 12–18	Buck	D-M-085-O3-R	A
851	851 Bosque del	0ct. 15–19	Buck	D-M-851-O1-R	A
	Oso SWA only	Oct. 29–Nov. 6	Buck	D-M-851-O2-R	A

UNIT	VALID GMUs	DATES	SEX	HUNT CODE	LIST
	82, 86, 861 above timberline	Sept. 10—18 <i>Early</i>	Buck +	D-M-082-E1-R	A
	69, 84, 86,	Oct. 29–Nov. 6	Buck	D-M-069-O2-R	Α
	691, 861	Nov. 12–18	Buck	D-M-069-O3-R	Α
861	071,001	Nov. 23–27	Buck	D-M-069-O4-R	Α
	69, 84, 86,	Oct. 29–Nov. 6	Buck	D-M-069-P2-R	Α
	691,861	UCL. 29-110V. 0	Doe	D-F-069-P2-R	В
	private land	d Nov. 12–18	Buck	D-M-069-P3-R	Α
	only		Doe	D-F-069-P3-R	В
	951	Oct. 29–Nov. 8	Buck	D-M-951-O1-R	Α
			Doe	D-F-951-O1-R	Α
		Dec. 1—14 <i>Late</i>	Buck	D-M-951-L1-R	А
			Doe	D-F-951-L1-R	А
951	■951 private land	Oct. 29–Nov. 8	Buck	D-M-951-P7-R	B
Plains	only D	Dec. 1—14 <i>Late</i>	Duck	5 m 75117 m	U
	•951 MULE DEER ONLY. Hunting area bounded on N by Riverside Inlet and Riverside Outlet canals, and south bank of Riverside Reservoir; on E by Morgan CR 2 and Colo. 144; on S by I-76; on W by Weld CRs 386 and 69, and U.S. 34.				

SEASON CHOICE LICENSES

Hunt all seasons until you fill your deer license!

- ► Season choice licenses are available to residents and nonresidents for hunting deer in the units specified in the table at right.
- ► You may use these licenses to hunt in any or all of the seasons in the specified units until your tag is filled: archery, muzzleloader and/or rifle seasons.
- ► You **MUST** use the correct method of take and follow the dates for each season. All other season restrictions also apply.
- ► **NOTE:** Season choice hunt codes end with "X" instead of "R."



Elaine Hamilton, 12 years old, with her whitetail buck. © Wally Godby

REMEMBER: Hunters can hunt with archery equipment during any rifle season. They **must** wear solid fluorescent orange or pink during first, second, third or fourth rifle season.

UNIT	ARCHERY DATES	MUZZLELDR DATES	RIFLE DATES	SEX	HUNT CODE	LIST
91 Plains, private land only	Oct. 1—28 Nov. 9—30 Dec. 15—31	0ct. 8–16	Oct. 29–Nov. 8 Dec. 1–14 Jan. 1–31	Doe	D-F-091-P5-X	С
92 Plains, private land only	Oct. 1–28 Nov. 9–30 Dec. 15–31	0ct. 8–16	Oct. 29–Nov. 8 Dec. 1–14 Jan. 1–31	Doe	D-F-092-P5-X	c
96 Plains, private land only	Oct. 1—28 Nov. 9—30 Dec. 15—31	0ct. 8–16	Oct. 29–Nov. 8 Dec. 1–14 Jan. 1–31	Doe	D-F-096-P5-X	С
96 Plains, private land only, E of Hwy. 71 only	Oct. 1—28 Nov. 9—30 Dec. 15—31	0ct. 8–16	Oct. 29—Nov. 8 Dec. 1—14 Jan. 1—31	Doe	D-F-096-P6-X	C
0,00,00,00,00	0ct. 1–28	0 + 0 16	Oct. 29–Nov. 8	Either	D-E-087-O2-X	В
Plains, whitetail only	Nov. 9–30 Dec. 15–31	0ct. 8–16	Dec. 1–14	Doe	D-F-087-O2-X	c
93, 97, 98, 99, 100	Oct. 1–28 Nov. 9–30	0ct. 8–16	Oct. 29–Nov. 8	Either	D-E-093-O2-X	В
Plains, whitetail only	Dec. 15–31	000.0-10	Dec. 1–14	Doe	D-F-093-O2-X	C
101, 102 Plains,	Oct. 1–28	Oct 8-16	Oct. 29–Nov. 8	Either	D-E-101-O2-X	A
whitetail only	Dec. 15–31	ins, Nov. 9–30 Oct. 8–16 Dec 1–14		Doe	D-F-101-O2-X	C

WHITETAIL ONLY OVER-THE-COUNTER LICENSES: LATE RIFLE

WHAT CAN I EXPECT?

These over-the-counter licenses provide an opportunity to hunt white-tailed deer in a portion of the state where mule deer are the primary species of management interest.

This means there are few white-tailed deer in the area, and hunters can expect to see more mule deer than white-tailed deer when hunting in these GMUs.

WHERE ARE THE WHITETAILS FOUND IN THIS SEASON?

White-tailed deer in these GMUs can be most commonly found along lower-elevation river bottoms.

Hunters should focus on these areas to improve their chances of finding white-tailed deer. Much of the white-tailed deer habitat is located on private lands where permission is required prior to hunting.

WHAT METHOD OF TAKE CAN I USE?

The license is valid for any legal method of take. However, because this is a rifle season, hunters are required to follow blaze orange or pink requirements *(see page 15)*, regardless of the type of weapon used.

Some public properties prohibit the use of rifles and/or muzzleloaders. Check property regulations to determine what types of weapons are legal before going afield.

WHAT IS THE BEST WAY TO IDENTIFY A WHITE-TAILED DEER?

The best way to tell the difference between a white-tailed deer and a mule deer is the tail.

White-tailed deer tails are broad and brown from top to bottom with a white fringe. Mule deer have a white rump patch and tail, with a black tip on the tail.

See chart at right for further comparison.

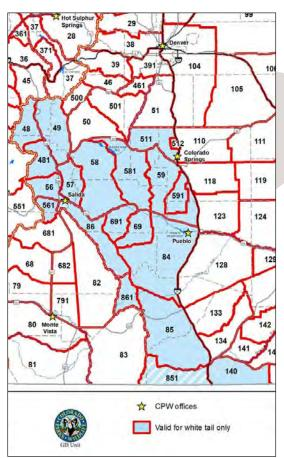
CAN'T I JUST LOOK AT THE ANTLERS?

Antlers differ between the species, but are not a reliable distinguishing characteristic between white-tailed deer and mule deer.


WHAT IF I SHOOT A MULE DEER ACCIDENTALLY?

Hunters must be certain of their target to avoid killing a mule deer with a whitetail-only license.

However, accidents happen. Please report any mistaken kills immediately to the nearest CPW office (*listed on the inside front cover of this brochure*) or the District Wildlife Manager in the area. See the "Hunting Laws" section on page 15 for more details.



IDENTIFYING WHITETAIL VS. MULE DEER



WHITE-TAILED DEER

- PRIMARY CHARACTERISTIC THE TAIL: The first thing to look for is the tail. It's broad and brown with white fringe, all white when tail is up
- ► ANTLERS: consist of one main beam with three to five tines pointing upward. *Caution*: Mule deer with small antlers may appear to have a similar antler formation.
- ► EARS: smaller in proportion to head
- ► GAIT: a graceful lope, flag-like tail often held up
- RANGE: common on Eastern Plains, in streamside wooded areas and cropland along rivers



SEASON DATES: Dec. 1–31

LICENSES: Either Sex

LIST: B

LICENSE AGENTS ONLY: D-E-048-U6-R

VALID UNITS:

48, 49, 56, 57, 58, 59, 69, 84, 85, 86, 140, 481, 511, 561, 581, 591, 691, 851 *except Bosque del Oso SWA*, 861

These licenses are sold only at CPW offices and state parks that sell hunting licenses. Hunters will receive more information about whitetail identification when a license is purchased. **These are unlimited in number and go on sale starting at 9 a.m. on AUG 2**.

ATTENTION HUNTERS:

Whitetails are at low-density populations in this area and are mostly found on private land.



MULE DEER

- ► TAIL: rope-like tail with black tip
- ► ANTLERS: fork and fork again often very evenly on older males
- ► EARS: large in proportion to head on both bucks and does
- ► GAIT: stiff-legged bounce, tail held down
- RANGE: statewide, in mountain shrubs, foothills, communities

LIMITED LICENSES — WHITETAIL ONLY

ARCHERY — LIMITED LICENSES

VALID GMUs	DATES	SEX	HUNT CODE	LIST
	0ct. 1–28			
103 Plains	Nov. 9–30	Doe	D-F-103-O3-A	В
1 101115	Dec. 15–31			
= 104, 105,	0ct. 1–28			
106	Nov. 9–30	Either	D-E-104-O3-A	A
Plains	Dec. 15–31			
-104 Landowner Most land is priva	permission is advis te.	able before	e applying.	
	0ct. 1–28			
	Nov. 9–30	Either	D-E-107-O3-A	A
107	Dec. 15–31			
Plains	0ct. 1–28			
	Nov. 9–30	Doe	D-F-107-O3-A	В
	Dec. 15–31			

VALID GMUs	DATES	SEX	HUNT CODE	LIST
	0ct. 1–28			
	Nov. 9–30	Either	D-E-109-O3-A	Α
109	Dec. 15–31			
Plains	0ct. 1–28			
	Nov. 9–30	Doe	D-F-109-O3-A	В
	Dec. 15–31			
	0ct. 1–28	Fithor	D-E-110-O4-A	Α
110, 111, 118, 119, 123, 124	Nov. 9–Dec. 31	LIUICI		л
Plains	0ct. 1–28	Doe	D-F-110-O4-A	В
	Nov. 9–Dec. 31			U
	0ct. 1–28	Fither	D-F-112-O4-A	A
112, 113, 114, 115, 120, 121	Nov. 9–Dec. 31	Littlei	0 L 112 O I N	~
Plains	0ct. 1–28	Doe	D-F-112-O4-A	В
	Nov. 9–Dec. 31	Doc		
	0ct. 1–28			
	Nov. 9–30	Either	D-E-116-O3-A	Α
116, 117	Dec. 15–31			
Plains	0ct. 1–28			
	Nov. 9–30	Doe	D-F-116-O3-A	В
	Dec. 15–31			

VALID GMUs	DATES	SEX	HUNT CODE	LIST
	0ct. 1–28			
122, 125, 126,	Nov. 9–30	Either	D-E-122-O3-A	Α
127, NEW =129, 130, 132, 139,	Dec. 15–31			
NEW 145, 146	0ct. 1–28			
Plains	Nov. 9–30	Doe	D-F-122-O3-A	В
	Dec. 15–31			
129 Landowner Most land is priva	permission is advis te.	able before	e applying.	
	0ct. 1–28	Either	D-E-128-O4-A	Α
■128, 133, 134, 135	Nov. 9–Dec. 31			А
Plains	0ct. 1–28	Doe	D-F-128-O4-A	В
	Nov. 9–Dec. 31		D-1-120-04-A	D
128 Landowner Most land is priva	permission is advis te.	able before	e applying.	
	0ct. 1–28			
	Nov. 9–30	Either	D-E-136-O3-A	Α
136, 141, 147	Dec. 15–31			
Plains	0ct. 1–28			
	Nov. 9–30	Doe	D-F-136-O3-A	В
	Dec. 15–31			

MUZZLELOADER — LIMITED LICENSES

VALID GMUs	DATES	SEX	HUNT CODE	LIST		
104, 105, 106	0ct. 8–16	Either	D-E-104-O3-M	Α		
Plains	UCL 8-10	Doe	D-F-104-O3-M	В		
•104 Landowner permission is advisable before applying. Most land is private.						
107, 112, 113, 114, 115, 120, 121 Plains	Oct. 8–16	Either	D-E-107-O3-M	A		
		Doe	D-F-107-O3-M	В		
109 Plains	0ct. 8–16	Either	D-E-109-O3-M	Α		
	UCT. 8–16	Doe	D-F-109-O3-M	В		

VALID GMUs	DATES	SEX	HUNT CODE	LIST
110, 111, 118,	0 + 0 16	Either	D-E-110-O3-M	А
119, 123, 124 Plains	0ct. 8–16	Doe	D-F-110-O3-M	В
116, 117	Oct. 8–16	Either	D-E-116-O3-M	Α
Plains		Doe	D-F-116-O3-M	В
122, 125, 126, 127, NEW =129, 130, 132, 139,	0ct. 8–16	Either	D-E-122-O3-M	A
NEW 145, 146 Plains	000.0-10	Doe	D-F-122-O3-M	В
=129 Landowner permission is advisable before applying. Most land is private.				

VALID GMUs	DATES	SEX	HUNT CODE	LIST
■128, 133, 134, 135, 136, 141,	0ct. 8–16	Either	D-E-128-O3-M	A
147 Plains	UCL 8-10	Doe	D-F-128-O3-M	В
•128 Landowner permission is advisable before applying. Most land is private.				

RIFLE — LIMITED LICENSES

VALID GMUs	DATES	SEX	HUNT CODE	LIST
103, =109 Plains	Jan. 1—15, 2023 <i>Late</i>	Doe	D-F-103-L2-R	В
109 Part of 109 E	of Kit Carson CR 40 ai	nd Yuma C	RV.	
	Oct. 29–Nov. 8	Either	D-E-104-O2-R	А
■104	UCL. 29—INUV. 0	Doe	D-F-104-O2-R	В
Plains	Dec. 1–14	Either	D-E-104-L2-R	А
	Late	Doe	D-F-104-L2-R	В
-104 Landowner p Most land is private	ermission is advisat 2.	ole before	applying.	
105, 106	Oct. 29–Nov. 8	Either	D-E-105-O2-R	Α
		Doe	D-F-105-O2-R	В
Plains	Dec. 1–14	Either	D-E-105-L2-R	А
	Late	Doe	D-F-105-L2-R	В
107	Dec. 1–14	Either	D-E-107-L2-R	Α
Plains	Late	Doe	D-F-107-L2-R	В
107, 112, 113, 114, 115, 120,	Oct. 29–Nov. 8	Either	D-E-107-O2-R	A
121 Plains	υτι. 29–ΝΟΝ. δ	Doe	D-F-107-O2-R	В

VALID GMUs	DATES	SEX	HUNT CODE	LIST
	Oct. 29–Nov. 8	Either	D-E-109-O2-R	А
109	UCT. 29–NOV. 8	Doe	D-F-109-O2-R	В
Plains	Dec. 1–14	Either	D-E-109-L2-R	Α
	Late	Doe	D-F-109-L2-R	В
110, 111, 118, 119, 123, 124	Oct. 29–Nov. 8	Either	D-E-110-O2-R	Α
Plains	UCL. 29-INUV. 0	Doe	D-F-110-O2-R	В
116, 117 Plains	Oct. 29–Nov. 8	Either	D-E-116-O2-R	Α
	UCL. 29-NOV. 8	Doe	D-F-116-O2-R	В
	Dec. 1–14 Late	Either	D-E-116-L2-R	Α
		Doe	D-F-116-L2-R	В
122, 127,	Oct. 29–Nov. 8	Either	D-E-122-O2-R	Α
		Doe	D-F-122-O2-R	В
Plains	Dec. 1–14	Either	D-E-122-L2-R	Α
	Late	Doe	D-F-122-L2-R	В
	Oct. 29–Nov. 8	Either	D-E-125-O2-R	Α
NEW 132 Plains 125, 130	000.29-1000.0	Doe	D-F-125-O2-R	В
Plains	Dec. 1–14	Either	D-E-125-L2-R	Α
	Late	Doe	D-F-125-L2-R	В
	Oct. 29–Nov. 8	Either	D-E-126-O2-R	A
NEW 126 146	VCL. 27-NUV. 0	Doe	D-F-126-O2-R	B
126, 146 <i>Plains</i>	Dec. 1–14	Either	D-E-126-L2-R	A
	Late	Doe	D-F-126-L2-R	В

VALID GMUs	DATES	SEX	HUNT CODE	LIST
128, 133, 134 ,		Either	D-E-128-O2-R	А
135, 136, 141, 147 <i>Plains</i>	Oct. 29–Nov. 8	Doe	D-F-128-O2-R	В
=128 Landowner µ Most land is privat	permission is advisat e.	ole before	applying.	
	NEW	Either	D-E-129-O2-R	Α
= 129	Oct. 29–Nov. 8	Doe	D-F-129-O2-R	В
Plains	Dec. 1–14	Either	D-E-129-L2-R	Α
	Late	Doe	D-F-129-L2-R	В
•129 Landowner µ Most land is privat	oermission is advisat e.	ole before	applying.	
136, 141, 147	Dec. 1–14	Either	D-E-136-L2-R	Α
Plains	Late	Doe	D-F-136-L2-R	В
137, 138,	0	Either	D-E-137-O2-R	Α
NEW 143,	Oct. 29–Nov. 8	Doe	D-F-137-O2-R	В
NEW 144	Dec. 1–14	Either	D-E-137-L2-R	Α
Plains	Late	Doe	D-F-137-L2-R	В
	0.4.20 No. 0	Either	D-E-139-O2-R	A
NEW 139, 145	Oct. 29–Nov. 8	Doe	D-F-139-O2-R	В
Plains	D 1 14	Either	D-E-139-L2-R	Α
Plains	Dec. 1–14			

Bull elk © Wayne D. Lewis, CPW

ELK SEASON DATES

► ARCHERY	SEPT. 2–30
► MUZZLELOADER	SEPT. 10–18
► FIRST RIFLE	OCT. 15–19
► SECOND RIFLE	OCT. 29–NOV. 6
► THIRD RIFLE	NOV. 12–18
► FOURTH RIFLE	NOV. 23–27

ATTENTION HUNTERS:

MOST LAND IS PRIVATE IN UNITS EAST OF I-25. Landowner permission is advisable before applying for hunts in these units. Such units include: 107, 114, 115 and 121.

NEED TO KNOW

- NEW GMUs 14 & 214 ARE NOW LIMITED LICENSES ONLY FOR ALL APPLICABLE SEASONS FOR ANTLERLESS ELK: The over-the-counter license option for GMUs 14 and 214 have been removed for archery cow seasons.
- ▶ NEW ARCHERY ELK LICENSES FOR GMUS 80 & 81 ARE NOW LIMITED LICENSES ONLY: The over-the-counter license option for GMUs 80 and 81 has been removed for all archery seasons. See page 42 for the new limited license hunt code.
- ▶ NEW EXTENDED SEASON DATES FOR THE GMU 6 PRIVATE-LAND-ONLY COW HUNT: Hunt code E-F-006-P5-R for GMU grouping 6, 16, 17, 161 and 171 now has season dates of Aug. 15 through Jan. 31. See page 45.
- ▶ NEW HUNT CODES E-F-073-P5-R, E-F-077-P5-R & E-M-741-04-R HAVE BEEN ELIMINATED.
- NEW SAN LUIS VALLEY REFUGE ELK PERMITS & BACA NATIONAL WILDLIFE REFUGE INFORMATION CLARIFIED: See updated information to the right.
- NEW SEVERAL HUNT CODES STILL NEED COMMISSION APPROVAL: Note that several hunt codes in the following tables have dates that will be subject to approval at the March Commission meeting. These hunt codes are marked with a red asterisk. Check the updated version of the brochure online for the finalized dates: cpw.state.co.us/bg/brochure

► LOOK FOR THE BEAR PAW SYMBOL TO GET AN ADD-ON OVER-THE-COUNTER ARCHERY OR MUZZLELOADER BEAR LICENSE!



Some archery and muzzleloader bear licenses are available in unlimited numbers as "add-on" licenses only: You can add on one of these bear licenses if you have a deer or elk license for the same method of take and at least one unit overlaps. Check the archery and muzzle-

loader hunt code tables for deer (*pages 23–26*) and elk (*pages 42–44*), and the OTC archery maps for elk (*pages 38–39*) for the available add-on OTC bear license hunts. **Note that for some unit groupings, not every unit is valid for adding on an OTC bear license. Check the unit information in the tables carefully!** *Also see page 66 of the "Bear" section.* Go to **cpw.state.co.us/bearhunts** and check out the full list of every available bear hunt broken out by unit and hunt code.

- ► ARCHERY. Only legal hand-held bows are allowed in archery season. See page 14.
- ▶ **MUZZLELOADING.** Muzzleloading elk licenses are limited, available through the draw. Only legal muzzleloading rifles and smoothbore muskets are allowed in muzzleloading season. *See page 14.*

TABLE SYMBOLS

APLUS (+) in the SEX column is for hunt codes for which an average of a least six preference points are needed for a Colorado resident to draw that license. This is only an average and does not guarantee a license will be drawn. Calculated on a 3-year period ending with the 2009 drawing.

DEFINITIONS

- ► SPECIES IDENTIFICATION PAGE. See page 11.
- BULL (ANTLERED): A male animal with antlers at least 5 inches long. See "Antler Point Restrictions" on page 36 and online at: cpw.state.co.us/ huntingresources#InTheField
- ► COW (ANTLERLESS): A female animal with no antlers. "Antlerless" can also mean a young male with antlers less than 5 inches.
- ► EITHER SEX: A legal bull or cow.

PREFERENCE POINTS

To apply for a point, enter **E-P-999-99-P** as your first-choice hunt code on your application. You can gain a preference point as a first choice on your primary draw application to use another year. You can use your second through fourth choices on the same application to apply for a license. You may only submit one application per species, per draw, per year. **Note that the secondary draw does not gain or use preference points.**

All big game species, except for moose, Rocky Mountain bighorn sheep and mountain goat, do not have a preference point fee. The application fee, \$10.59 Habitat Stamp and qualifying license are nonrefundable. *See page 9.*

OTHER HUNTS

SAN LUIS VALLEY REFUGE ELK PERMITS

NEW The USFWS allows a maximum of 5 elk hunters to access and hunt on the Alamosa (GMU 83) and Monte Vista (GMU 80) National Wildlife Refuges at any one time. The application and draw process creates a hunter list for each season, identifying the first 5 hunters and the position of the others on the list. As elk are harvested, hunters from the list are given permits to hunt.

To be eligible for an access permit and before they submit their application, hunters must hold an elk license that is valid for the season and refuge for which they wish to apply. The following seasons are open to permitted hunting on each of these refuges: archery; muzzleloader; first rifle; third rifle; fourth rifle.

To be entered into the drawing, starting the day after leftover licenses go on sale, eligible hunters must email **montevista.wildlife@state**. **co.us**. Hunters will receive an automatic email response with a link to the Refuge Access Permit Application Form. Hunters will then need to provide certain information to apply: name, phone number and email address; the hunt code for the license with which they wish to hunt; and their CID number.

Hunters will need to complete the application form and select the correct refuge for which their license is valid in order to be entered. Applications will be accepted for 5 days, starting the day after leftover license day. Permits for the refuges will be issued via email after a random drawing held under the direct supervision of the Area Wildlife Manager and no later than August 25 annually.

BACA NATIONAL WILDLIFE REFUGE

The Baca National Wildlife Refuge (GMU 82) is open to hunters who have purchased a valid, regular season, public land elk license for GMU 82. Contact the Monte Vista office for refuge-specific rules and information: **montevista.wildlife@state.co.us**

SAN LUIS VALLEY GAME DAMAGE ELK HUNT

A private-land-only elk damage hunt may be offered in units 79 (*S of Colo. 112*), 82, 682 and 791. Contact the CPW office in Monte Vista, 719-587-6900, for details. These licenses are List B.

GMUs 79 (S of Colo. 112), 82, 682 & 791:

Bull seasons: May 15–July 31 and Aug. 15–Feb. 28. **Cow season:** Aug. 15–Feb. 28.

LIST A, B & C: GET MORE THAN ONE ELK LICENSE

All big-game hunting licenses are either List A, B or C, as indicated in the last column of the hunt code tables (see table example below). The List types exist so that you know if you can get more than one license for the same species:

- List A: You can only get ONE List A license = A
- List B: If a hunt is List B, you can get up to TWO licenses: one List A license and one List B license, or two List B licenses = A+B or B+B
- List C: If a hunt is List C, you can get ANY number of List C licenses, as well as one List A license and one List B license, or two List B licenses = A+B+C+C+C, etc. or B+B+C+C+C, etc.

See the chart below for your options of getting more than one elk license!

RIFLE — LIMITED LICENSES							
UNIT	VALID GMUs	DATES	SEX	HUNT COD	LIST	b	
		Oct. 1–11 Early	Either +	E-E-001-E1-R	A		
	4	Oct. 15-19	Cow	E-F-001-O1-R	B		
	1	Oct. 29-Nov. 6	Cow	E-F-001-O2-R	В		
		Nov. 12-18	Cow	E-F-001-O3-R	В		
1		Nov. 23-27	Cow	E-F-001-O4-R	В	Sample rifle elk table, page 45	

ATTENTION: You may submit **ONLY ONE** application for **EACH SPECIES**, **PER DRAW**, **PER YEAR**. Additional licenses for the same species must be obtained as leftovers, over the counter or special licenses issued by CPW. Hunt tables on the following pages show whether each elk license is List A, B or C.

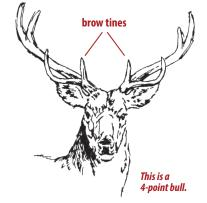
GET 1 LICENSE LIST A	A	 Check the hunt tables and maps for List A licenses. Available at CPW locations, online or by phone: Over-the-counter archery licenses for antlered and either-sex elk (map, page 39) Over-the-counter rifle licenses for antlered elk (map, page 40) Unit 128 over-the-counter rifle licenses for antlered elk (page 41) List A rifle licenses (after the season starts, these are only available at CPW locations)
GET UP TO 2 LIST B	A+B or B+B	 Private-land-only antlerless licenses Over-the-counter antlerless archery licenses (map, page 38) A license for hunt codes: E-F-009-L1-R, E-M-682-P5-R or E-M-682-P6-R Antlerless licenses for units: 2, 3, 4, 5, 6, 10, 11, 12, 13, 15, 16, 17, 18, 21, 22, 23, 24, 25, 26, 27, 28, 30, 31, 32, 33, 34, 37, 38, 40, 41, 42, 43, 50, 52, 82, 85, 86, 131, 133, 134, 140, 141, 142, 161, 171, 181, 201, 211, 231, 301, 371, 411, 421, 441, 471, 500, 501, 512, 682 (see San Luis hunt details, page 35), 691, 791 (see San Luis hunt details, page 35), 851, 861 — Ranching for Wildlife properties within these units are excluded
GET ANY NUMBER LIST C IN ADDITION TO ANY LIST A OR B LICENSES	A+B+C+C/ B+B+C+C	 A license for hunt code E-F-003-E1-R, E-F-020-L3-R, E-F-128-L1-R or E-F-391-P5-R Antlerless, private-land-only licenses for units 391 or 461 Available at CPW locations, online or by phone: Any over-the-counter, either-sex rifle license for Plains units only <i>(see map, page 41)</i> Available at CPW locations, online or by phone: CPW auction or raffle licenses Youth outreach licenses Game-damage, special-population-management or diseasemanagement licenses Ranching for Wildlife licenses reserved for youths or hunters with mobility impairments One TIPs reward program license a year

HOW TO GET THEM:

36

- ► LIST A & B: You may purchase ONE List A and ONE List B license per year, OR TWO List B licenses per year. These licenses are available through the primary draw, secondary draw, as leftover licenses and over-the-counter as available.
- ► LIST C: You may purchase as many List C licenses per year that you'd like, in addition to any other licenses you hold. These are available through the primary draw, secondary draw, as leftover licenses and over-the-counter as available.
- **EXAMPLE:** If you get a List B license in the primary draw, you can get either a List A or List B license in the secondary draw, and multiple List C licenses as leftover or over-the-counter licenses.

ANTLER-POINT RESTRICTIONS



- GO ONLINE and read about antler point restrictions in more detail at cpw.state.co.us/ huntingresources#InTheField
- ► AN ANTLER POINT is a projection of antler at least 1 inch long and which is longer than the width of its base.
- ► A BROW TINE means a projection of the antler at least 5 inches long located on the lower half of the antler.
- ► RESTRICTIONS: Bull elk taken in all seasons must have four points or more on one antler, OR a brow tine of at least 5 inches long in GMUs: 3, 4, 5, 6, 7, 8, 9, 11, 12, 13, 14, 15, 16, 17, 18, 19, 21, 22, 23, 24, 25, 26, 27, 28, 30, 31, 32, 33, 34, 35, 36, 37, 38, 41, 42, 43, 44, 45, 47, 52, 53, 54, 55, 59, 60, 62, 63, 64, 65, 66, 67, 68, 70, 71, 72, 73, 74, 75, 77, 78, 79*, 80, 81, 82, 83, 85, 86, 131, 140, 161, 171, 181, 191, 211, 214, 231, 301, 361, 371, 411, 421, 441, 444, 471, 511, 521, 551, 581, 591, 681, 691, 711, 741, 751, 771, 851 and 861.
- ▶ NO RESTRICTIONS: There are no antler-point restrictions for any season in GMUs: 1, 2, 10, 20, 29, 39, 40, 46, 48, 49, 50, 51, 56, 57, 58, 61, 69, 76, 84, 201, 391, 461, 481, 500, 501, 561, 682, 791 or units east of I-25 (except unit 140). Antlers must meet the minimum length of 5 inches long.
- ► RANCHING FOR WILDLIFE: There are no antler-point restrictions on Ranching for Wildlife properties, but antlers must meet the minimum length of 5 inches long.
- * No antler point restriction for portion of GMU 79 between Del Norte and Monte Vista, and between Hwys. 112, 160 and 285 along Rio Grande River corridor: for San Luis Valley Damage Elk hunt codes only (page 35).

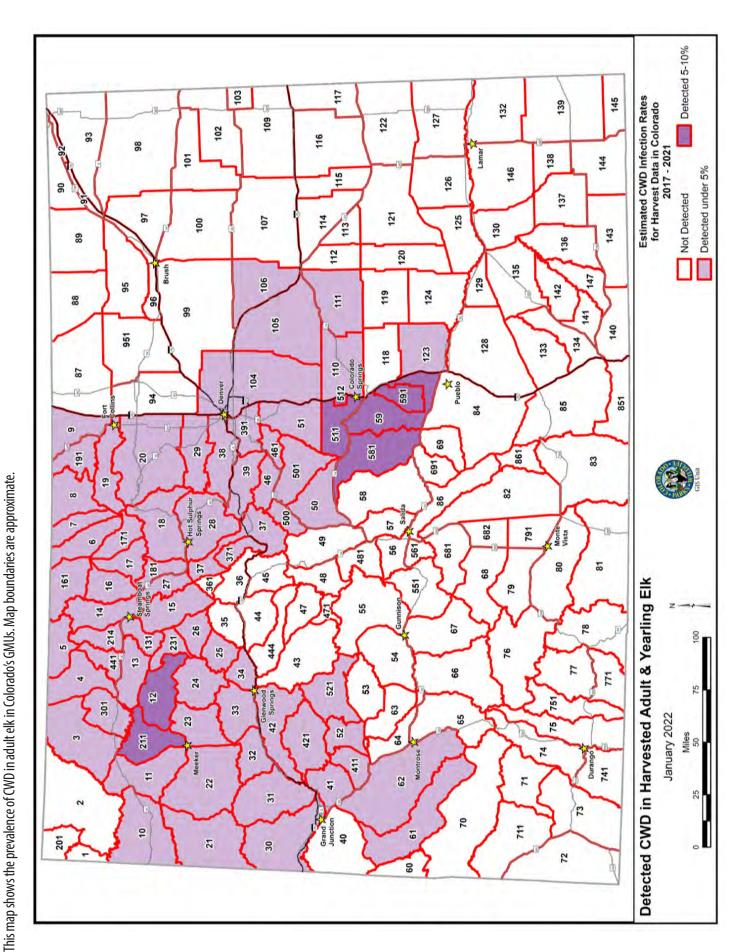
TAXIDERMY

If you leave the head of your harvest with its antlers at a taxidermist, you are encouraged to get a receipt from the taxidermist — with date delivered and a description of the antlers — before you take the carcass home or to a commercial processor.

HANDLING ANTLERS IN CAMP

Head or skull plate, with both antlers naturally attached, must accompany the carcass of bulls in camp or in transit, even when the scrotum or testicles are used as evidence of sex.

CHRONIC WASTING DISEASE (CWD) PREVALENCE MAP: ELK





Licenses are unlimited in number and available over the

38

counter, on sale starting at

9 a.m. on AUG 2.

These **ARE NOT** available through the draw. **SEASON DATES:** Sept. 2–30 **SEX:** Cow **LIST:** B

LICENSE AGENTS ONLY:

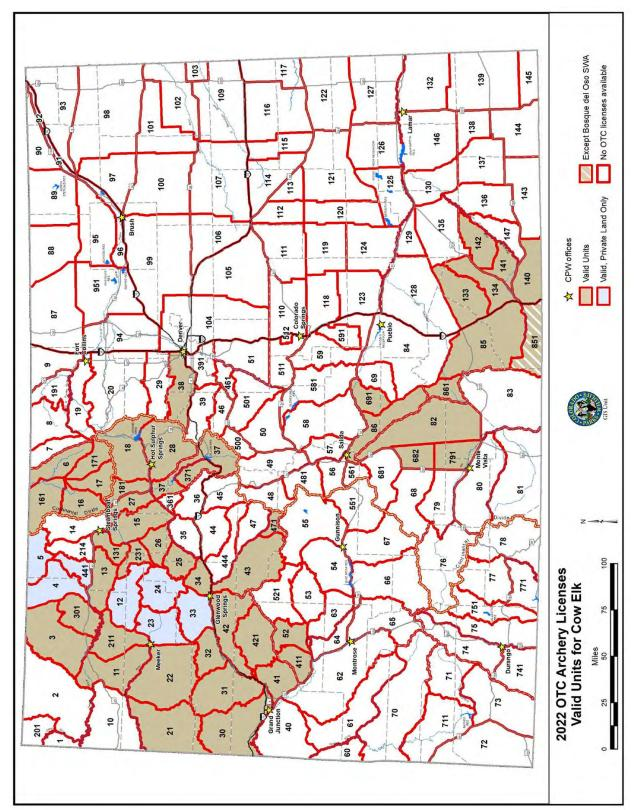
E-F-000-U1-A

VALID UNITS: 3, 6, 11, 13, 15, 16, 17, 18, 21, 22, 25, 26, 27, 28, 30, 31, 32, 34, 37, 38, 41, 42, 43, 52, 82 on public lands only, 85, 86, 131, 133, 134, 140, 141, 142, 161, 171, 181, 211, 231, 301, 371, 411, 421, 471, 682, 691, 791, 851 except on Bosque del Oso SWA and 861 These licenses are valid on

These licenses are valid on private land in units 4, 5, 12, 23, 24, 33 and 441.



Some archery and muzzle-You can add on one of these limited or over-the-counter laps. See the "Bear" section visit: cpw.state.co.us/ bear licenses if you have a loader bear licenses are (archery or muzzleloader) and at least one unit overdeer or elk license for the on page 66 for more, and available in unlimited numbers as "add-on" same method of take licenses only! bearhunts



GAME MANAGEMENT UNIT MAP: Map boundaries are approximate. The map is an aid to apply for the correct unit, NOT to be used in the field as an indicator of unit boundaries. See the unit descriptions on pages 69-72 for specific unit boundaries. OVER-THE-COUNTER LICENSES: ANTLERED ELK & EITHER-SEX ELK — ARCHERY

Licenses are unlimited in number and available over the counter, **on sale**

starting at 9 a.m. on AUG 2. These ARE NOT available through the

draws. SEASON DATES: Sept. 2–30

SEX: Either

LIST: A

LICENSE AGENTS ONLY: E-E-000-U1-A

VALID UNITS:

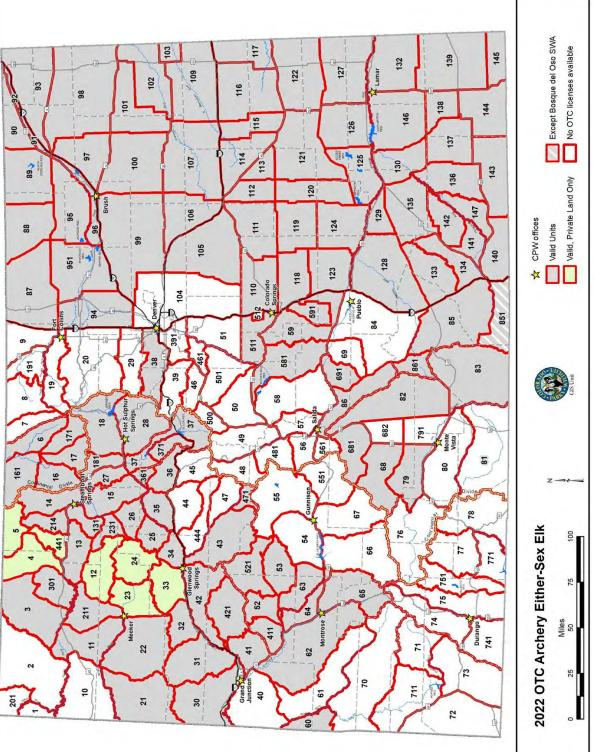
3, 6, 11, 13, 14, 15, 16, 17, 18, 21, 22, 25, 26, 27, 28, 30, 31, 32, 34, 35, 36, 37, 38, 41, 42, 43, 52, 53, 59, 60, 62, 63, 64, 65, 68, 79 *Nand W of Golo*. *112 only*, 82 *on public lands only*, 82, 88, 89, 90, 91, 92, 93, 94, 95, 96, 97, 98, 99, 100, 101, 102, 103, 105, 106, 107, 109, 110, 111, 112, 113, 114, 115, 116, 117, 118, 119, 120, 121, 122, 130, 131, 132, 133, 134, 135, 136, 137, 138, 139, 140, 141, 142, 143, 144, 145, 146, 147, 161, 171, 181, 211, 214, 231, 301, 361, 371, 411, 421, 471, 511, 521, 581, 591, 681, 691, 851 except on Bosque del *Oso SWA*, 861, 951

These licenses are valid on private land in units 4, 5, 12, 23, 24, 33 and 441.



Some archery and muzzleloader bear licenses are available in unlimited numbers as "add-on" licenses only! You can add on one of these bear licenses if you have a limited or over-the-counter deer or ekk license for the same method of take (archery or muzzleloader) and at least one unit overlaps. See the "Bear" section on page 66 for more, and visit: cpw.state.co.us/ bearhunts

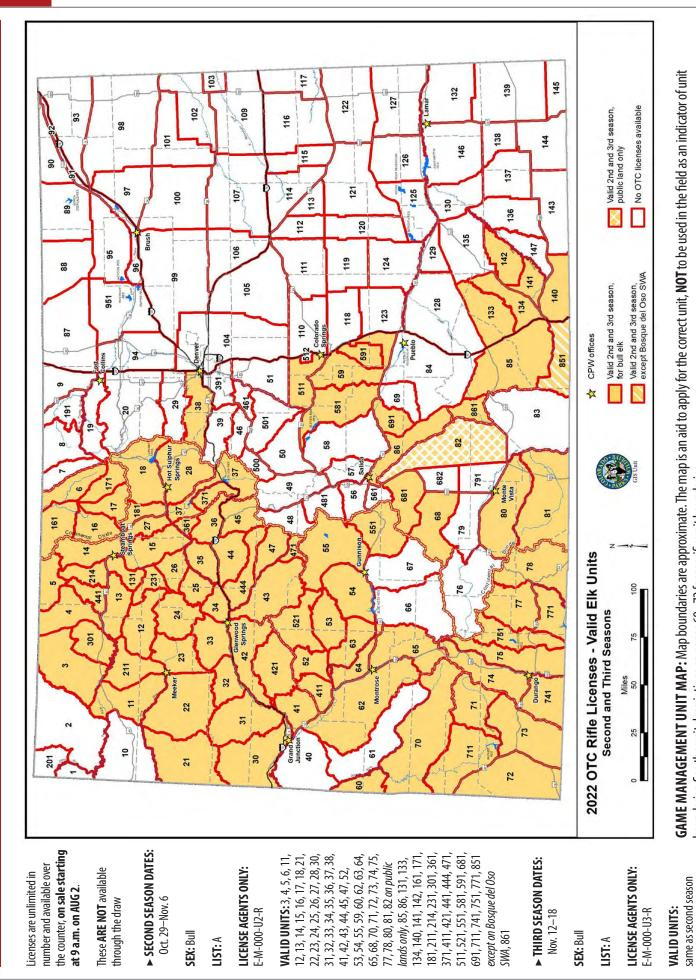
CPW.STATE.CO.US



GAME MANAGEMENT UNIT MAP: Map boundaries are approximate. The map is an aid to apply for the correct unit, NOT to be used in the field as an indicator of unit boundaries. See the unit descriptions on pages 69–72 for specific unit boundaries. VER-THE-COUNTER LICENSES: ANTLERED ELK — RIFLE — SECOND & THIRD SEASONS

0

40



boundaries. See the unit descriptions on pages 69-72 for specific unit boundaries.

(see above)

OVER-THE-COUNTER LICENSES: EITHER-SEX ELK — RIFLE — PLAINS

Licenses are unlimited in number and available over the counter, **ON SALE STARTING AT 9 A.M. ON AUG 2.**

PLAINS SEASON • DATES: Sept. 1–Jan. 31, 2023 • SEX: Either • LIST: C

LICENSE AGENTS ONLY: E-E-087-U5-R

VALID UNITS: 87, 88, 89, 90, 91, 92, 93, 94, 95, 96, 97, 98, 99, 100, 101, 102, 103, 105, 106, 107, 109, 110, 111, 112, 113, 114, 115, 116, 117, 118, 119, 120, 121, 122, 123, 124, 125, 126, 127, 129, 130, 132, 135, 136, 137, 138, 139, 143, 144, 145, 146, 147, 951

OVER-THE-COUNTER LICENSES: ANTLERED ELK — RIFLE — UNIT 128

UNIT 128 — Plains DATES: Oct. 15–Nov. 27 SEX: Bulls only LIST: A

LICENSE AGENTS ONLY: E-M-128-U5-R

Landowner permission is advisable for GMU 128 before purchasing. Most land is private.

NOTE: Cow licenses for GMU 128 are available through the draw(s). They can be found under the hunt code **E-F-128-L1-R** on page 50. They are List C licenses.





LIMITED LICENSES

RANCHING FOR WILDLIFE — LIMITED LICENSES

Colorado residents only. Hunting rules differ for every ranch. All legal methods of take are permitted, except when specifically restricted. Read ranch rules at **cpw.state.co.us/rfw** before applying.

RANCH/ UNITS	DATES	SEX	HUNT CODE	LIST	RANCH/ UNITS
	0ct. 15–19	Either	E-E-441-W1-R	А	
	Nov. 16–20				
AGNER MOUNTAIN	Nov. 16–20	Cow	E-F-441-W1-R	A	
RANCH	Nov. 30–Dec. 9	Either	E-E-441-W3-R	A	CROSS
4, 214, 301,	Nov. 26–30	Cow	E-F-441-W3-R	A	MOUNTAIN
441	Dec. 3–7	Cow	E-F-441-W5-R	A	RANCH 12, 13, 231
	Dec. 10–14	Cow	E-F-441-W7-R	А	12, 13, 231
	Dec. 17–21	Cow	E-F-441-W9-R	А	
	0ct. 12–21	Either	E-E-084-W1-R	A	
AUGHT SIX Ranch	Dec. 7–16	Cow	E-F-084-W1-R	Α	
84, 85, 861	Jan. 4–13	Cow	E-F-084-W3-R	A	
	Jan. 18—27	Cow	E-F-084-W5-R	A	
BLUE SAGE RANCH 3, 4, 214, 301, 441	Nov. 19–30	Either	E-E-214-W2-R	A	DEAKINS RANCH
	Dec. 17–21				301
	Nov. 19–23	Cow	E-F-214-W2-R	A	
	Nov. 26–30	Cow	E-F-214-W4-R		
	Dec. 17–21	Cow	E-F-214-W6-R	А	
D 1141/	Oct. 8–12 Dec. 17–21	Either	E-E-003-W1-R	A	
BUCK MOUNTAIN	Dec. 14–18	Cow	E-F-003-W1-R	A	ELK SPRING
RANCH	Dec. 14–23	Either	E-E-003-W3-R	A	11
3, 4, 301	Dec. 21–25	Cow	E-F-003-W3-R	A	
	Dec. 28–Jan. 1	Cow	E-F-003-W5-R	A	
BUFFALO	0ct. 20–29	Either	E-E-011-W1-R	Α	
HORN RANCH	0ct. 20–24	Cow	E-F-011-W1-R	А	
11, 211	Dec. 7–11	Cow	E-F-011-W3-R	А	
	0ct. 14–23	E.J.	F F 445 144 0		FOUR MILE
BURNS HOLE	Nov. 30–Dec. 4	Either	E-E-025-W1-R	A	RANCH 3, 4
RANCH 25, 26, 35	0ct. 19–23	Cow	E-F-025-W1-R	A	5, 7
. ,	Nov. 30–Dec. 4	Cow	E-F-025-W2-R	A	

RANCH/ UNITS	DATES	SEX	HUNT CODE	LIST
	0ct. 8–12	Either	E-E-012-W1-R	A
	Nov. 9–13			
	0ct. 8–12	Cow	E-F-012-W1-R	A
CROSS	Nov. 9–13			
MOUNTAIN RANCH	Oct. 21–25 Nov. 9–13	Either	E-E-012-W2-R	A
12, 13, 231	0ct. 21–25			
	Nov. 9–13	Cow	E-F-012-W2-R	A
	0ct. 26–30	~	5 5 042 W2 D	
	Nov. 9–13	Cow	E-F-012-W3-R	A
	Nov. 23–27	Either	E-E-301-W1-R	A
DEAKING	Jan. 11—15	LIUICI	LLJUIWIN	~
DEAKINS RANCH	Dec. 22–26	Cow	E-F-301-W1-R	A
301	Jan. 11–15			
	Jan. 6—10 Jan. 11—15	Cow	E-F-301-W3-R	A
	Dec. 3–7			
ELK SPRINGS RANCH 11	Dec. 31–Jan. 4	Either	E-E-011-W2-R	A
	Dec. 10–14	<i>.</i>	E E 014 W2 D	
	Dec. 31–Jan. 4	Cow	E-F-011-W2-R	A
	Dec. 17–21	Cow	E-F-011-W4-R	А
	Dec. 31–Jan. 4	cow		~~~~
	Dec. 24–28	Cow	E-F-011-W6-R	А
	Dec. 31–Jan. 4			
	Oct. 8–12	Either	E-E-004-W2-R	А
	Dec. 17–21 Nov. 19–23	Cow	E-F-004-W2-R	A
FOUR MILE RANCH	Nov. 19–23 Nov. 19–23	COW	L1 004 W2 R	~
3, 4	Jan. 14–18	Either	E-E-004-W4-R	A
	Dec. 17–21	Cow	E-F-004-W4-R	A
	Jan. 14—18	Cow	E-F-004-W6-R	A
HILL RANCH	Nov. 28–Dec. 7	Either	E-E-851-W1-R	A
851		Cow	E-F-851-W1-R	A
	0ct. 12–16	Either	E-E-104-W1-R	A
KIOWA CREEK RANCH	Dec. 1–5			
104, 105, 110	Dec. 1–5	Cow	E-F-104-W1-R	A
	Dec. 7–11	Cow	E-F-104-W2-R	A

RANCH/ UNITS	DATES	SEX	HUNT CODE	LIST
LAY CREEK	Nov. 22–27 Jan. 7–11	Either	E-E-301-W2-R	A
RANCH	Jan. 7—11	Cow	E-F-301-W2-R	A
3, 301	Jan. 13—17	Cow	E-F-301-W4-R	A
	Jan. 19—23	Cow	E-F-301-W6-R	Α
M/R WHITE RIVER RANCH 23	0ct. 14–18	Either	E-E-023-W1-R	Α
	Nov. 25–29	ciulei	E-E-023-WI-K	A
	Nov. 26–30	Cow	E-F-023-W1-R	А
	Dec. 3–7	Cow	E-F-023-W2-R	A
	Dec. 10–14	Cow	E-F-023-W3-R	Α
MORGAN CREEK RANCH 12, 211	Nov. 11–15	Either	E-E-211-W1-R	A
	Dec. 1–5	citilei	C-C-ZII-VVI-K	A
	Nov. 12–16	Cow	E-F-211-W1-R	Α
	Dec. 1–5	COW	L-F-Z -W -N	A
MOUNTAIN MEADOWS RANCH	Sept. 2–6			
	Nov. 2–6	Either	E-E-084-W2-R	Α
	Nov. 12–16			
84	Nov. 2–6	Cow	E-F-084-W2-R	A
	Nov. 12–16	COW		~
PINON MESA	0ct. 7–16	Either	E-E-040-W1-R	A
RANCH	0ct. 12–16	Cow	E-F-040-W1-R	A
40	0ct. 22–26	Cow	E-F-040-W2-R	A
	0ct. 15–19	Cow	E-F-006-W1-R	A
	Sept. 2–6	Either	E-E-006-W2-R	A
SILVER SPUR RANCH	0ct. 22–26	LIUICI		
6, 16, 161, 171	Oct. 29–Nov. 2	Cow	E-F-006-W2-R	A
	Nov. 5–9	Cow	E-F-006-W3-R	A
	Nov. 12–16	Cow	E-F-006-W4-R	A
	0ct. 22–26	Either	E-E-005-W2-R	A
SNAKE RIVER	Oct. 28–Nov. 1	Liuici	L-E-003-112-K	A
RANCH	0ct. 22–26	Cow	E-F-005-W2-R	A
4, 5, 441	Oct. 28–Nov. 1	Cow	E-F-005-W4-R	A
	Dec. 7–11	Cow	E-F-005-W6-R	A

RANCHING FOR WILDLIFE — LIMITED LICENSES

Colorado residents only. Hunting rules differ for every ranch. All legal methods of take are permitted, except when specifically restricted. Read ranch rules at **cpw.state.co.us/rfw** before applying.

neud funcifuics at cpw.5cute.co.us/11w before upp					
RANCH/ UNITS	DATES	SEX	HUNT CODE	LIST	
	0ct. 12–16	Either	E-E-851-W2-R	Α	
	0ct. 19–23	LIUICI	L-L-031-W2-W	Λ	
TERCIO	0ct. 19–23	Cow	E-F-851-W2-R	A	
RANCH 851	Oct. 12–16 <i>youth only</i>	Either	E-E-851-W4-R	A	
	Oct. 19–23 <i>youth only</i>	Either	L-L-03 I-W4-N		
	0ct. 26–30	Cow	E-F-851-W4-R	A	
	Oct. 24–Nov. 14	Either	E-E-005-W1-R	А	
THREE FORKS RANCH	Sept. 2–19 <i>youth only</i>	Cow	E-F-005-W1-R	Α	
5	0ct. 13–21	Cow	E-F-005-W3-R	Α	
	Oct. 24–Nov. 14	Cow	E-F-005-W5-R	Α	

2				
RANCH/ UNITS	DATES	SEX	HUNT CODE	LIST
THREE SPRINGS RANCH 10	0ct. 1–5 0ct. 8–12	Either	E-E-010-W1-R	A
	Oct. 8–12 Nov. 5–9	Cow	E-F-010-W1-R	A
	0ct. 17–26	Either	E-E-085-W1-R	Α
TWIN PEAKS Ranch	Nov. 5–14	Cow	E-F-085-W1-R	Α
85	Nov. 2–14 youth only	Cow	E-F-085-W2-R	Α

RANCH/ UNITS	DATES	SEX	HUNT CODE	LIST
	0ct. 1–10	Either	E-E-004-W1-R	Α
	Dec. 17–21	Cow	E-F-004-W1-R	Α
VISINTAINER RANCH	Dec. 17–21	Fish av		٨
3, 4, 301	Dec. 28–Jan. 1	Either	E-E-004-W3-R	A
	Dec. 28–Jan. 1	Cow	E-F-004-W3-R	Α
	Jan. 4–8	Cow	E-F-004-W5-R	Α
WOLF	0ct. 22–31	Either	E-E-214-W1-R	Α
MOUNTAIN	0ct. 26–30	Cow	E-F-214-W1-R	Α
RANCH	Nov. 2–6	Cow	E-F-214-W3-R	Α
214, 441	Nov. 9–13	Cow	E-F-214-W5-R	Α

ARCHERY — LIMITED LICENSES

SEASON DATES: SEPT. 2-30

Add-on over-the-counter bear licenses are available for units with this symbol!
See page 66 of the "Bear" section for the available hunts and their hunt codes, and go to cpw.state.co.us/bearhunts for the

See page 66 of the "Bear" section for the availa							
UNIT	VALID GMUs	SEX	HUNT CODE	LIST			
1	1	Either +	E-E-001-O1-A	A			
2	2	Either +	E-E-002-O1-A	Α			
4	■4, ■5, ■441	Either	E-E-004-O1-A	A			
****	4, 5, 441 Public an	nd private lan	ds				
5	see unit 4						
7	7, 8, 9, 19, 191	Either	E-E-007-O1-A	A			
8	see unit 7						
9	see unit 7	see unit 7					
10	10	Either +	E-E-010-O1-A	A			
12	12, = 23, = 24	Either	E-E-012-O1-A	A			
***	23 N of White River	r; 24 N of nort	th fork of White River.				
19	see unit 7						
	20	Bull	E-M-020-O1-A	A			
	20	Cow	E-F-020-O1-A	Α			
20	=20	Either	E-E-020-O1-A	A			
		20 except around Estes Park, bounded on N and W by RMNP; on N, E and S by Roosevelt National Forest.					
	12, =23, =24	Either	E-E-012-O1-A	A			
23	=23 <i>N</i> of White River; 24 <i>N</i> of north fork of White						
100	River.						
	= 23, = 24, 33	Either	E-E-033-O1-A	Α			
	=23 S of White River	r; 24 S of nort	h fork of White River.				
24	see unit 23						
29	29	Either	E-E-029-O1-A	Α			
33	= 23, = 24, 33	Either	E-E-033-O1-A	A			
	-23 S of White River	r; 24 S of nort	h fork of White River.				
39	= 39	Either	E-E-039-O1-A	A			
1	-39 See "Land Closu						
	∎40	Either	E-E-040-O1-A	A			
40				. A			
	•40 Landowner permission is advisable before applying. Most land is private.						
44	44, 45, 47, 444	Bull	E-M-044-O1-A	Α			
45	see unit 44						
46	= 46	Either	E-E-046-O1-A	Α			
***	•46 See "Land Closu	res & Use Rest	rictions," page 68.				
47	see unit 44						

UNIT	VALID GMUs	SEX	HUNT CODE	LIST
48	48	Either	E-E-048-O1-A	A
49	49	Either	E-E-049-O1-A	A
50	50	Either	E-E-050-O1-A	A
51	51	Either	E-E-051-O1-A	A
54	54	Either	E-E-054-O1-A	Α
55	55	Either	E-E-055-O1-A	Α
56	56	Either	E-E-056-O1-A	Α
57	57, 58	Either	E-E-057-O1-A	Α
58	see unit 57			
61	61	Either +	E-E-061-O1-A	Α
66	66	Either	E-E-066-O1-A	Α
67	67	Either	E-E-067-O1-A	Α
69	69, 84	Either	E-E-069-O1-A	Α
	70	Bull	E-M-070-O1-A	Α
70		Cow	E-F-070-O1-A	Α
*	70 private land only	Either	E-E-070-P1-A	A
71	71, 72, 73, 711	Bull	E-M-071-O1-A	A
71		Cow	E-F-071-O1-A	Α
	71, 72, 73, 711 private land only	Either	E-E-071-P1-A	A
72	see unit 71			
73	see unit 71			
74	74, 741	Bull	E-M-074-O1-A	A
	/ 1, / 11	Cow	E-F-074-O1-A	A
	74, 741 private land only	Either	E-E-074-P1-A	A
75	75,751	Bull	E-M-075-O1-A	A
75	, , , , , , ,	Cow	E-F-075-O1-A	A
	75, 751 private land only	Either	E-E-075-P1-A	A
76	76	Either	E-E-076-O1-A	A
77	77, 78, 771	Bull	E-M-077-O1-A	Α
77	//,/0,//1	Cow	E-F-077-O1-A	A
	77, 78, 771 private land only	Either	E-E-077-P1-A	A

	VALID GMUs	SEX	HUNT CODE	LIST		
78	see unit 77					
NEW 80	80, 81	Either	E-E-080-O1-A	A		
NEW 81	see unit 80					
84	see unit 69		-			
104 Plains	■104 ■104 Landowner µ applying. Most lan		E-E-104-O1-A dvisable before	A		
191	see unit 7					
201	201	Either +	E-E-201-O1-A	Α		
391	•391 Either E-E-391-O1-A •391 Landowner permission is advisable before applying. Most land is private.					
441	see unit 4					
444	see unit 44					
461	■461 Either E-E-461-O1-A ■461 Landowner permission is advisable before					
~	applying. Most land is private.					
481	481	Either	E-E-481-O1-A	A		
500	■500 ■ 500 See "Land Clo	Either Isures & Use Re	E-E-500-O1-A strictions," page 68.	A		
501	=501 = 501 See "Land Cla	Either	E-E-501-O1-A	A		
				٨		
551	551	Either	E-E-551-O1-A	A		
561 711	561 see unit 71	Either	E-E-561-O1-A	A		
741	see unit 74					
751	see unit 75					
771	see unit 77					
851	851 Bosque del Oso SWA only	Either	E-E-851-O1-A	A		

MUZZLELOADER — LIMITED LICENSES

SEASON DATES: SEPT. 10-18

Add-on over-the-counter bear licenses are available for units with this symbol! See page 66 of the "Bear" section for the available hunts and their hunt codes, and go to **cpw.state.co.us/bearhunts** for the full list of bear hunts broken out by unit and hunt code.

	see page oo of the	e bear se				
UNIT	VALID GMUs	SEX	HUNT CODE	LIST		
1	1	Bull +	E-M-001-O1-M	A		
•	1	Cow	E-F-001-O1-M	В		
2	2	Bull +	E-M-002-O1-M	A		
-	2	Cow	E-F-002-O1-M	В		
3	3, 301	Either	E-E-003-O1-M	A		
	5,501	Cow	E-F-003-O1-M	В		
4	4, 5, 441	Either	E-E-004-O1-M	A		
		Cow	E-F-004-O1-M	В		
	4, 5, 441	Either	E-E-004-P1-M	A		
	private land only	Cow	E-F-004-P1-M	В		
5	see unit 4					
6		Either	E-E-006-O1-M	А		
:	6, 16, 17, 161, 171	Cow	E-F-006-O1-M	В		
		Bull	E-M-007-O1-M	A		
7	7, 8, 9, 19, 191	Cow	E-F-007-O1-M	A		
8	see unit 7					
9	see unit 7		•			
		Bull +	E-M-010-O1-M	A		
10	10	Cow	E-F-010-O1-M	В		
11	44 42 424 244	Either	E-E-011-O1-M	A		
وفغاه	11, 13, 131, 211	Cow	E-F-011-O1-M	В		
-	•Units 13 and 131 are valid for add-on bear licenses.					
•	Units 11 and 211 are not. See page 66.					
	12, =23, =24	Either	E-E-012-O1-M	A		
12		Cow	E-F-012-O1-M	В		
	•23 N of White River;	••••••	£	٨		
	12, 13, 23, 24, 33 private land only	Either	E-E-012-P1-M	A		
	privace rand only	Cow Either	E-F-012-P1-M E-E-011-O1-M	B A		
	11, 13, 131, 211	Cow	E-F-011-O1-M	В		
13	Units 13 and 131 are valid for add-on bear licenses.					
	Units 13 and 131 are not. See page 66.					
•	12, 13, 23, 24, 33	Either	E-E-012-P1-M	A		
	private land only	Cow	E-F-012-P1-M	В		
14	14 214	Either	E-E-014-O1-M	А		
	14, 214	Cow	E-F-014-O1-M	A		
15		Either	E-E-015-O1-M	A		
نفقه	15, 27	Cow	E-F-015-O1-M	В		
16		COW		U		
	see unit 6					
17 :	see unit 6					
18		Either	E-E-018-O1-M	A		
	18, 181	Cow	E-F-018-O1-M	В		
10	coo unit 7	COW		U		
19	see unit 7	Bull	E-M-020-O1-M	A		
20	20	Cow	E-M-020-O1-M E-F-020-O1-M	A		
21						
(فغ)	21, 22, 30, 31, 32	Either	E-E-021-O1-M	A		
*	21,22,30,31,32	Cow	E-F-021-O1-M	В		

UNIT	VALID GMUs	SEX	HUNT CODE	LIST		
22	see unit 21					
	12, =23, =24	Either	E-E-012-O1-M	A		
23		Cow	E-F-012-O1-M	В		
	•23 N of White River;		T			
	12, 13, 23, 24, 33 private land only	Either	E-E-012-P1-M E-F-012-P1-M	A B		
-	private rand only	Cow Either	E-E-033-O1-M	A		
	■ 23, ■ 24, 33	Cow	E-F-033-O1-M	В		
	■23 S of White River;	24 S of north	fork of White River.			
24	see unit 23					
25		Either	E-E-025-O1-M	A		
:	25, 26, 34, 231	Cow	E-F-025-O1-M	В		
26	see unit 25					
	See unit 25		-			
27	see unit 15					
28		Either	E-E-028-O1-M	A		
1	28, 37, 371	Cow	E-F-028-O1-M	В		
		Bull	E-M-029-O1-M	A		
29	29	Cow	E-F-029-O1-M	A		
30	see unit 21					
31	see unit 21					
32 •	see unit 21					
	12, 13, 23, 24, 33	Either	E-E-012-P1-M	A		
33	private land only	Cow	E-F-012-P1-M	В		
	■23, ■ 24, 33	Either	E-E-033-O1-M	A B		
	Cow E-F-033-O1-M					
34	=23 S of White River; see unit 25	24 3 01 1101 (1	TIOIR OF WHILE RIVEL			
35	35, 36, 361	Bull	E-M-035-O1-M	A		
		Cow	E-F-035-O1-M	A		
36	see unit 35					
37	see unit 28					
38	38	Bull	E-M-038-O1-M	A		
		Cow	E-F-038-O1-M	В		
39	■39	Bull	E-M-039-O1-M	A		
		Cow	E-F-039-O1-M	Α		
	•39 See "Land Closures & Use Restrictions," page 68.					

e full lis	t of bear hunts bro	oken out b	y unit and hunt co	ode.	
UNIT	VALID GMUs	SEX	HUNT CODE	LIST	
40	= 40	Either	E-E-040-O1-M	A	
40	-TU	Cow	E-F-040-O1-M	В	
-	■40 Landowner pern		visable before apply-		
	<i>ing. Most land is private.</i> 41, 42, 52, 411, p.,				
41 نفغه	421, 521	Bull	E-M-041-O1-M	A	
	41, 42, 52, 411, 421	Cow	E-F-041-O1-M	В	
42			<u>.</u>		
: 4	see unit 41				
		Bull	E-M-043-O1-M	A	
	■ 43, 471	Cow	E-F-043-O1-M	В	
43	43 Advance reservat	tion camping	permit required for		
	some areas in the Ma More information: fs	roon Bells-Sn	owmass Wilderness.		
		Bull	E-M-044-O1-M	A	
44	44, 45, 47, 444	Cow	E-F-044-O1-M	A	
45	see unit 44		-		
46	■ 46	Bull	E-M-046-O1-M	Α	
-		Cow	E-F-046-O1-M	Α	
-	-46 See "Land Closure	es & Use Resti	rictions," page 68.		
47	see unit 44				
48	48	Bull	E-M-048-O1-M	A	
		Cow	E-F-048-O1-M	A	
49	49	Bull	E-M-049-O1-M	A	
50		Cow	E-F-049-O1-M	A	
	50	Bull	E-M-050-O1-M	A	
~		Cow	E-F-050-O1-M	В	
51 نفغ	51	Bull	E-M-051-O1-M	A	
*		Cow	E-F-051-O1-M	A	
52	see unit 41				
53	53	Bull	E-M-053-O1-M	A	
	-	Cow	E-F-053-O1-M	A	
54	54	Bull	E-M-054-O1-M	A	
54	۲U	Cow	E-F-054-O1-M	A	
55	55	Bull	E-M-055-O1-M	A	
	-	Cow	E-F-055-O1-M	A	
56	56	Bull	E-M-056-O1-M	A	
		Cow	E-F-056-O1-M	A	
57	57, 58	Bull	E-M-057-O1-M	A A	
58	see unit 57	Cow	E-F-057-O1-M	А	
		Bull	E-M-059-O1-M	A	
59	59, 511, 581, 591	Cow	E-F-059-O1-M	A	
60		Bull	E-M-060-O1-M	A	
	60	Cow	E-F-060-O1-M	A	
		Bull +	E-M-061-O1-M		
61	61	Cow	E-M-061-01-M	A A	
67					
62 (ف ف ف	62	Bull	E-M-062-O1-M	A	
~		Cow	E-F-062-O1-M	A	

MUZZLELOADER — LIMITED LICENSES

SEASON DATES: SEPT. 10-18

Add-on over-the-counter bear licenses are available for units with this symbol! See page 66 of the "Bear" section for the available hunts and their hunt codes, and go to cpw.state.co.us/bearhunts for the full list of bear hunts broken out by unit and hunt code.

See page 66 of the "Bear" section for the availab					
UNIT	VALID GMUs	SEX	HUNT CODE	LIST	
63 (10)	63	Bull	E-M-063-O1-M	A	
		Cow	E-F-063-O1-M	А	
64	64, 65	Bull	E-M-064-O1-M	A	
		Cow	E-F-064-O1-M	А	
65	see unit 64				
		Bull	E-M-066-O1-M	A	
66	66	Cow	E-F-066-O1-M	A	
67	67	Bull	E-M-067-O1-M	A	
		Cow	E-F-067-O1-M	A	
68	68, 681	Bull Cow	E-M-068-O1-M E-F-068-O1-M	A A	
		Bull	E-M-069-O1-M	A	
69	69, 84	Cow	E-F-069-O1-M	A	
70		Bull	E-M-070-O1-M	A	
	70	Cow	E-F-070-O1-M	A	
71		Bull	E-M-071-O1-M	A	
وففق	71, 72, 73, 711	Cow	E-F-071-O1-M	A	
72		COW	L-1-071-01-M	л	
*	see unit 71				
73	see unit 71				
74		Bull	E-M-074-O1-M	А	
	74, 741	Cow	E-F-074-O1-M	A	
75		Bull	E-M-075-O1-M	А	
	75, 751	Cow	E-F-075-O1-M	A	
		Bull +	E-M-076-O1-M	А	
76	76	Cow	E-F-076-O1-M	A	
77		Bull	E-M-077-O1-M	А	
	77, 78, 771	Cow	E-F-077-O1-M	A	
78	see unit 77	-	-		
	-70	Bull	E-M-079-O1-M	A	
	• 79	Cow	E-F-079-O1-M	A	
79	•79 N and W of Colo.	r	t		
	• 79, • 82, 682, 791	Cow	E-F-682-O1-M	В	
	•79 S and E of Colo.	112, 82 Priva Bull	te land only. E-M-080-O1-M	A	
80	80, 81	Cow	E-F-080-O1-M	A	
81	see unit 80				
	-97	Either	E-E-082-O1-M	A	
	= 82	Cow	E-F-082-O1-M	В	
82	-82 Public lands only				
	=79, =82, 682, 791	Cow	E-F-682-O1-M	В	
	•79 S and E of Colo.	12, 82 Priva	ice Iuliu Olliy.		

UNIT	VALID GMUs	SEX	HUNT CODE	LIS			
07	02	Either	E-E-083-O1-M	A			
83	83	Cow	E-F-083-O1-M	A			
84	see unit 69						
	85, 140, 851	Either	E-E-085-O1-M	A			
85	Except Bosque del Oso SWA	Cow	E-F-085-O1-M	В			
	USU SWA	Either	E-E-086-O1-M	A			
86	86, 691, 861	Cow	E-E-086-O1-M	B			
		Bull	E-M-104-O1-M	A			
104	= 104	Cow	E-F-104-O1-M	A			
Plains	■104 Landowner pel		1	~			
	applying. Most land i						
	■128 Either E-E-128-O1-M						
128 Plains	-128 Landowner permission is advisable before						
	applying. Most land	is private.					
131 🍅	see unit 11						
133	122 124 141 142	Either	E-E-133-O1-M	A			
Plains	133, 134, 141, 142	Cow	E-F-133-O1-M	В			
134	see unit 133						
140	see unit 85						
141	see unit 133						
142	see unit 133	•					
161	see unit 6						
171	see unit 6		•				
181 🍟	see unit 18						
191	see unit 7						
		Bull +	E-M-201-O1-M	A			
201	201	Cow	E-F-201-O1-M	В			
211	see unit 11	<u>.</u>	<u>.</u>				
214	see unit 14						
231	see unit 25						
301	see unit 3						
361	see unit 35						
371	see unit 28						
	201	Bull	E-M-391-O1-M	A			
391	■ 391	Cow	E-F-391-O1-M	A			
	-391 Landowner permission is advisable before applying. Most land is private.						
411							
	see unit 41						
421	see unit 41						
	JCC UIIIC + I						

UNIT	St of bear nunts brook values	SEX	HUNT CODE	LIST			
441	VALID GMOS	JEN	HUNICODE	LIJI			
***	see unit 4						
444	see unit 44						
461	= 461	Bull	E-M-461-O1-M	A			
401		Cow	E-F-461-O1-M	А			
		•461 Landowner permission is advisable before applying. Most land is private.					
471	see unit 43	-					
481	481	Bull	E-M-481-O1-M	A			
		Cow	E-F-481-O1-M	A			
500	= 500	Bull	E-M-500-O1-M	A			
	-500	Cow	E-F-500-O1-M	В			
	=500 See "Land Closu	ıres & Use Re:	strictions," page 68.				
		Bull	E-M-501-O1-M	A			
501	= 501	Cow	E-F-501-O1-M	В			
8	F01 (//		1	D			
	=501 See "Land Closu	ires & Use Re	strictions," page 68.				
511	see unit 59						
	41, 42, 52, 411, 421, 521	Bull	E-M-041-O1-M	А			
521	421, 321						
	521	Cow	E-F-521-O1-M	А			
	521	COW	E-F-521-01-M	A			
E E 1	FF1	Bull	E-M-551-O1-M	A			
551	551	Cow	E-F-551-O1-M	A			
561	561	Bull	E-M-561-O1-M	A			
501	501	Cow	E-F-561-O1-M	A			
581	see unit 59		.				
591	see unit 59						
681	see unit 68	C	F F (0) O1 H	0			
682	■79, ■82, 682, 791	1	E-F-682-O1-M	В			
601	■ 79 S and E of Colo. 1	112, 82 Priva	ne iana oniy.				
691 711	see unit 86	-					
*	see unit 71						
741	see unit 74						
-							
751	see unit 75						
771	see unit 77						
*	see unit / /						
791	see unit 682						
	85, 140, 851 Except Bosque del	Either	E-E-085-O1-M	A			
051	Oso SWA	Cow	E-F-085-O1-M	В			
851	851	Bull +	E-M-851-O1-M	A			
	Bosque del Oso SWA only	Cow	E-F-851-O1-M	В			
861	see unit 86		L				

UNIT	VALID GMUs	DATES	SEX	HUNT CODE	LIST
		Oct. 1—11 <i>Early</i>	Either +	E-E-001-E1-R	A
		0ct. 15–19	Cow	E-F-001-O1-R	В
	1	Oct. 29–Nov. 6	Cow	E-F-001-O2-R	В
		Nov. 12–18	Cow	E-F-001-O3-R	В
1		Nov. 23–27	Cow	E-F-001-O4-R	В
	1 private land only	Aug. 15—Jan. 15 <i>Late</i>	Cow	E-F-001-P5-R	В
	1	Dec. 1–31 <i>Late</i>	Cow	E-F-001-L1-R	В
	2	0ct. 1—11 <i>Early</i>	Either +	E-E-002-E1-R	A
	■2, ■3, ■11	Aug. 15– Oct. 31 <i>Early</i>	Cow	E-F-003-E1-R	C
		huntable area bo			
2		, 21, 19 and Yamp Mile Gulch, Yampo 6			
	cho y o unu u	o. 0ct. 15–19	Cow	E-F-002-O1-R	В
		Oct. 29–Nov. 6	Cow	E-F-002-O1-R	B
	2	Nov. 12–18	Cow	E-F-002-O2-R E-F-002-O3-R	B
		Nov. 12–18 Nov. 23–27	Cow	E-F-002-O3-R	B
	2, 201	Dec. 1–31 Late	Cow	E-F-002-L1-R	B
	■2, ■3, ■11	Aug. 15– Oct. 31 <i>Early</i>	Cow	E-F-003-E1-R	C
	•2, 3 and 11 huntable area bounded on N by Moffat CR 4; on E by CRs 7, 21, 19 and Yampa River; on S by U.S. 40; on W by Twelve Mile Gulch, Yampa River, Little Snake River, CRs 75 and 66.				
	3, 4, 5, 301, 441	0ct. 15–19	Either	E-E-003-O1-R	A
	3, 4, 5, 214, 301, 441	0ct. 15–19	Cow	E-F-003-O1-R	В
	-	Oct. 29–Nov. 6	Cow	E-F-003-O2-R	В
3	3, 301	Nov. 12–18	Cow	E-F-003-O3-R	В
		Nov. 23–27	Either	E-E-003-O4-R	A
	3, 4, 5, 301, 441	Nov. 23–27	Cow	E-F-003-O4-R	В
	3, 4, 5, 214, 301, 441 private land only	0ct. 15–19	Either	E-E-003-P1-R	A
	3, 4, 5, 301, 441	Oct. 29– Dec. 31	Cow	E-F-003-P5-R	В
	private land only	Late			
	11 L	Late Dec. 1–31 Late	Cow	E-F-003-L1-R	В
	only	Dec. 1–31	Cow Either	E-F-003-L1-R E-E-003-O1-R	B A
	only 3, 301 <mark>3, 4, 5, 301,</mark>	Dec. 1–31 Late			
	only 3, 301 3, 4, 5, 301, 441 3, 4, 5, 214,	Dec. 1–31 <i>Late</i> Oct. 15–19 Oct. 15–19 Nov. 23–27	Either Cow Cow	E-E-003-O1-R	A
	only 3, 301 3, 4, 5, 301, 441 3, 4, 5, 214, 301, 441 3, 4, 5, 301,	Dec. 1–31 Late Oct. 15–19 Oct. 15–19	Either Cow Cow Cow	E-E-003-O1-R E-F-003-O1-R E-F-003-O4-R E-F-004-O2-R	A B
A	only 3, 301 3, 4, 5, 301, 441 3, 4, 5, 214, 301, 441 3, 4, 5, 301,	Dec. 1–31 Late Oct. 15–19 Oct. 15–19 Nov. 23–27 Oct. 29–Nov. 6 Nov. 12–18	Either Cow Cow	E-E-003-O1-R E-F-003-O1-R E-F-003-O4-R	A B B
4	only 3, 301 3, 4, 5, 301, 441 3, 4, 5, 214, 301, 441 3, 4, 5, 301, 441	Dec. 1–31 <i>Late</i> Oct. 15–19 Oct. 15–19 Nov. 23–27 Oct. 29–Nov. 6	Either Cow Cow Cow	E-E-003-O1-R E-F-003-O1-R E-F-003-O4-R E-F-004-O2-R	A B B B
4	only 3, 301 3, 4, 5, 301, 441 3, 4, 5, 214, 301, 441 3, 4, 5, 301, 441	Dec. 1–31 Late Oct. 15–19 Oct. 15–19 Nov. 23–27 Oct. 29–Nov. 6 Nov. 12–18	Either Cow Cow Cow Cow	E-E-003-O1-R E-F-003-O1-R E-F-003-O4-R E-F-004-O2-R E-F-004-O3-R E-E-004-O4-R	A B B B B

UNIT	VALID GMUs	DATES	SEX	HUNT CODE	LIST		
	3, 4, 5, 301, 441	0ct. 15–19	Either	E-E-003-O1-R	A		
	3, 4, 5, 214, 301, 441	0ct. 15–19	Cow	E-F-003-O1-R	В		
	3, 4, 5, 301, 441	Nov. 23–27	Cow	E-F-003-O4-R	В		
	5	Oct. 29–Nov. 6	Cow	E-F-005-O2-R	В		
5		Nov. 12–18	Cow	E-F-005-O3-R	В		
	3, 4, 5, 214, 301, 441 private land only	Nov. 23–27 Oct. 15–19	Either Either	E-E-005-O4-R E-E-003-P1-R	A A		
	3, 4, 5, 301, 441 private land only	Oct. 29– Dec. 31 <i>Late</i>	Cow	E-F-003-P5-R	В		
	6, 16, 17,	0ct. 15–19	Either	E-E-006-O1-R	A		
	161, 171		Cow	E-F-006-O1-R	B		
		Oct. 29–Nov. 6	Cow	E-F-006-O2-R	B		
	6	Nov. 12–18	Cow Either	E-F-006-O3-R E-E-006-O4-R	B A		
6		Nov. 23–27	Cow	E-F-006-O4-R	В		
	6, 16, 17,	0ct. 15–19	Either	E-E-006-P1-R	A		
	161, 171 private land only	Aug. 15— <mark>NEW</mark> Jan. 31 <i>Early</i>	Cow	E-F-006-P5-R	В		
		0ct. 15–19	Bull	E-M-007-O1-R	A		
		Oct. 29–Nov. 6	Bull	E-M-007-O2-R	A		
			Cow	E-F-007-O2-R	A		
	7,8	Nov. 12–18	Bull Cow	E-M-007-O3-R	A A		
7			Bull	E-F-007-O3-R E-M-007-O4-R	A		
ľ		Nov. 23–27	Cow	E-F-007-O4-R	A		
	7, 8 private land only	Sept. 1— Jan. 31 <i>Late</i>	Cow	E-F-007-P5-R	В		
	7,8	Dec. 3–14 * <i>Late</i>	Cow	E-F-007-L1-R	A		
8	see unit 7						
		0ct. 15–19	Bull	E-M-009-O1-R	A		
	= 9	Oct. 29–Nov. 6		E-M-009-O2-R	A		
		Nov. 12–18 Nov. 23–27	Bull Bull	E-M-009-O3-R E-M-009-O4-R	A A		
9	9 private land only	Sept. 1–	Cow	E-F-009-P5-R	В		
	= 9	Sept. 1— Nov. 30 <i>Late</i>	Cow	E-F-009-L1-R	В		
	•9 Landowner permission is advisable before applying. Most land is private.						
		Oct. 1–11 <i>Early</i>	Either +	E-E-010-E1-R	A		
	10	Oct. 15–19	Cow	E-F-010-O1-R	B		
		Oct. 29–Nov. 6	Cow	E-F-010-O2-R	B		
10		Nov. 12—18 Nov. 23—27	Cow Cow	E-F-010-O3-R E-F-010-O4-R	B B		
	10 private land only	Aug. 15–	Cow	E-F-010-P5-R	B		
	<i>oniy</i> 10	Dec. 1–31 Late	Cow	E-F-010-L1-R	В		
		•		•			

_	MALIN		_		_
UNIT	VALID GMUs	DATES	SEX	HUNT CODE	LIST
	■2, ■3, ■11	Aug. 15– Oct. 31 <i>Early</i>	Cow	E-F-003-E1-R	C
	on E by CRs 7	huntable area bo , 21, 19 and Yamp Mile Gulch, Yampo 6.	a River; o	n S by U.S. 40; on	
	11, 12, 13, 23, 24, 25, 26, 33, 34, 131, 211, 231	Oct. 15-19	Bull	E-M-011-O1-R	A
	11, 12, 13, 23, 24, 33, 131, 211, 231	0ct. 15–19	Cow	E-F-011-O1-R	В
11	-	Oct. 29–Nov. 6	Cow	E-F-011-O2-R	В
11	11, 211	Nov. 12–18	Cow	E-F-011-O3-R	В
		Nov. 23–27	Bull	E-M-011-O4-R	A
	11, 12, 13, 23, 24, 211	Nov. 23–27	Cow	E-F-011-O4-R	В
	11, 12, 13, 23, 24, 25, 26, 33, 34, 131, 211, 231 private land only	Oct. 15–19	Either	E-E-011-P1-R	A
	11, 12, 13, 23, 24, 211 private land only	Oct. 1—Nov. 30 <i>Late</i>	Cow	E-F-011-P5-R	В
	11	Dec. 1–31 <i>Late</i>	Cow	E-F-011-L1-R	В
	11, 12, 13, 23, 24, 25, 26, 33, 34, 131, 211, 231	0ct. 15–19	Bull	E-M-011-O1-R	A
	11, 12, 13, 23, 24, 33, 131, 211, 231	0ct. 15–19	Cow	E-F-011-O1-R	В
	11, 12, 13, 23, 24, 211	Nov. 23–27	Cow	E-F-011-O4-R	В
	12 12	Oct. 29–Nov. 6	Cow	E-F-012-O2-R	В
12	12, 13, 23, 24	Nov. 12–18	Cow	E-F-012-O3-R	В
		Nov. 23–27	Bull	E-M-012-O4-R	A
	11, 12, 13, 23, 24, 25, 26, 33, 34, 131, 211, 231 private land only	Oct. 15–19	Either	E-E-011-P1-R	A
	11, 12, 13, 23, 24, 211 private land only	Oct. 1—Nov. 30 <i>Late</i>	Cow	E-F-011-P5-R	В

UNIT	VALID	DATES	SEX	HUNT CODE	LIST
	GMUs 11, 12, 13,				
	23, 24, 25, 26, 33, 34, 131, 211, 231	0ct. 15–19	Bull	E-M-011-O1-R	A
	11, 12, 13, 23, 24, 33, 131, 211, 231	0ct. 15–19	Cow	E-F-011-O1-R	В
	11, 12, 13, 23, 24, 211	Nov. 23–27	Cow	E-F-011-O4-R	В
	12, 13,	Oct. 29–Nov. 6	Cow	E-F-012-O2-R	В
12	23, 24	Nov. 12–18	Cow	E-F-012-O3-R	В
13		Nov. 23–27	Bull	E-M-012-O4-R	A
	11, 12, 13, 23, 24, 25, 26, 33, 34, 131, 211, 231 private land only	0ct. 15–19	Either	E-E-011-P1-R	A
	11, 12, 13, 23, 24, 211 private land only	Oct. 1–Nov. 30 <i>Late</i>	Cow	E-F-011-P5-R	В
	13	Dec. 1–31 <i>Late</i>	Cow	E-F-013-L1-R	В
		0ct. 15–19	Bull	E-M-014-O1-R	Α
			Cow	E-F-014-O1-R	Α
	14	Oct. 29–Nov. 6	Cow	E-F-014-O2-R	Α
14		Nov. 12–18	Cow	E-F-014-O3-R	A
14		Nov. 23–27	Bull	E-M-014-O4-R	A
	14, 214 private land only	Dec. 1—31 <i>Late</i>	Cow	E-F-014-O4-R E-F-014-P5-R	A B
		0ct. 15–19	Either	E-E-015-O1-R	Α
		UCL. 13-19	Cow	E-F-015-O1-R	В
	15	Oct. 29–Nov. 6	Cow	E-F-015-O2-R	В
	15	Nov. 12–18	Cow	E-F-015-O3-R	В
		Nov. 23–27	Either	E-E-015-O4-R	A
15			Cow	E-F-015-O4-R	В
IJ		Oct. 15–19	Either	E-E-015-P1-R	A
	15	Oct. 29–Nov. 6	Either	E-E-015-P2-R	A
	15 private land	Nov. 12–18	Either	E-E-015-P3-R	A
	only	Nov. 23—27 Sept. 1—Jan. 31 <i>Late</i>	Either Cow	E-E-015-P4-R E-F-015-P5-R	A B
	C 1C 17		Either	E-E-006-O1-R	Α
	6, 16, 17, 161, 171	0ct. 15–19	Cow	E-F-006-O1-R	В
		Oct. 29–Nov. 6	Cow	E-F-006-O2-R	В
		Nov. 12–18	Cow	E-F-016-O3-R	В
16	16	Nov. 23–27	Either	E-E-016-O4-R	A
			Cow	E-F-016-O4-R	В
	6, 16, 17, 161, 171	Oct. 15–19	Either	E-E-006-P1-R	Α
	private land only	Aug. 15— NEW Jan. 31 Early	Cow	E-F-006-P5-R	В
	6, 16, 17,	0ct. 15–19	Either	E-E-006-O1-R	A
	161, 171		Cow	E-F-006-O1-R	В
		Oct. 29–Nov. 6	Cow	E-F-006-O2-R	В
	17, 171	Nov. 12–18	Cow	E-F-017-O3-R	В
17		Nov. 23–27	Cow	E-F-017-O4-R	В
	17	Nov. 23-27	Either	E-E-017-O4-R	A
	6, 16, 17,	Oct. 15–19	Either	E-E-006-P1-R	A
	161, 171 private land only	Aug. 15— NEW Jan. 31 Early	Cow	E-F-006-P5-R	В

UNIT	VALID GMUs	DATES	SEX	HUNT CODE	LIST	
		0ct 15 10	Either	E-E-018-O1-R	А	
	18, 181	000. 15-19	Cow	E-F-018-O1-R	В	
		Nov. 23–27	Either	E-E-018-O4-R	A	
	10				В	
	18	Nov. 12-18			B	
	18, 181	1		5	B	
8	private land	0ct. 15–19	Either	E-E-018-P1-K	A	
	only	Nov. 23–27	Either	E-E-018-P4-R	Α	
	18 private land only	Sept. 1–Jan. 31 <i>Late</i>	Cow	E-F-018-P5-R	В	
	18	Dec. 3–11 Late	Cow	E-F-018-L1-R	В	
		0ct. 15–19	Either E-E-018-O1-R Cow E-F-018-O1-R F-018-O1-R ov. 23-27 Either F-018-O1-R cw E-F-018-O1-R ov. 23-27 Either F-018-O1-R ov. 23-27 Cow E-F-018-O2-R ov. 23-27 Cow E-F-018-O4-R ct. 15-19 Either E-F-018-O4-R ct. 15-19 Either E-F-018-O4-R ov. 23-27 Cow E-F-018-P4-R ov. 23-27 Either E-E-018-P1-R ov. 23-27 Either E-F-018-P5-R ept. 1-Jan. 31 Cow E-F-019-O1-R ec. 3-11 Cow E-F-019-O2-R ct. 15-19 Bull E-M-019-O2-R ov. 12-18 Bull E-M-019-O2-R ov. 12-18 Bull E-M-019-O2-R ov. 12-18 Cow E-F-019-O4-R ec. 3-14* Cow E-F-019-O4-R ec. 3-14* Cow E-F-019-O2-R dow E-F-019-O2-R Eow Eow ec. 10-21 Bull E-M-	А		
			Bull	E-M-019-O2-R	Α	
		0(1.29-1000.0			A	
	19	Nov. 12–18			A	
	-	101.12 10			A	
9		Nov. 23–27			A A	
	19 private land only	Sept. 1–Jan. 31 <i>Late</i>			В	
	19	Dec. 3–14* Late	Cow	E-F-019-L1-R	A	
		0ct. 15–19	Bull	E-M-020-O1-R	Α	
					Α	
		000.27 1100.0			A	
	20	Nov. 12–18			A	
					A A	
		Nov. 23–27			A	
	20 private land only	Sept. 1–Jan. 31 <i>Late</i>			В	
		Dec. 10-21	Bull	E-M-020-L1-R	Α	
	20	Late	Cow	E-F-020-L1-R	Α	
	20	Jan. 7—18 <i>Late</i>	Bull	E-M-020-L2-R	А	
20	= 20	Aug. 15— Jan. 31 <i>Late</i>	Cow	E-F-020-L3-R	C	
	permission is strongly advisable before applying. Valid in area bounded on N by Little Thompson River; on E by U.S. 287; on S by Boulder CRs 34 (Niwot and Neva rds.), U.S. 36 and 94 (Lefthand Canyon Dr.); on W by Greer Can- yon Dr., Boulder Co. Trails Wapiti, Ponderosa Loop (western					

loop), Wild Turkey and Picture Rock, Red Gulch Rd., Boulder CRs 84 (Old St. Vrain Rd.), Colo. 7, U.S. 36, Boulder CR 71N (Blue Mountain Rd.), Larimer CR 37E, Lonestar Rd., then Stagecoach Trail N at the intersection of Lonestar Rd. and

Stagecoach Trail.

NIT	VALID GMUs	DATES	SEX	HUNT CODE	LIST
	21, 22, 30,	0ct. 15–19	Bull	E-M-021-O1-R	A
	31, 32	UCL. 13-19	Cow	E-F-021-O1-R	В
	51, 52	Nov. 23–27	Bull	E-M-021-O4-R	Α
		Oct. 29–Nov. 6	Cow	E-F-021-O2-R	В
1	21, 30	Nov. 12–18	Cow	E-F-021-O3-R	В
		Nov. 23–27	Cow	E-F-021-O4-R	В
	21, 22, 30, 31, 32 private land only	0ct. 15—19	Either	E-E-021-P1-R	A
	21 22 20	0-+ 15 10	Bull	E-M-021-O1-R	Α
	21, 22, 30,	0ct. 15–19	Cow	E-F-021-O1-R	В
	31, 32	Nov. 23–27	Bull	E-M-021-O4-R	Α
		Oct. 29–Nov. 6	Cow	E-F-022-O2-R	В
1	22	Nov. 12–18	Cow	E-F-022-O3-R	B
		Nov. 23–27	Cow	E-F-022-O4-R	В
2	21, 22, 30, 31, 32 private land only	0ct. 15–19	Either	E-E-021-P1-R	A
	22, 31, 32 private land only	Oct. 15–Dec. 30 <i>Late</i>	Cow	E-F-022-P5-R	В
	22	Dec. 1—31 <i>Late</i>	Cow	E-F-022-L1-R	В
	11, 12, 13, 23, 24, 25, 26, 33, 34, 131, 211, 231	0ct. 15–19	Bull	E-M-011-O1-R	A
	11, 12, 13, 23, 24, 33, 131, 211, 231	0ct. 15–19	Cow	E-F-011-O1-R	В
	11, 12, 13, 23, 24, 211	Nov. 23–27	Cow	E-F-011-O4-R	В
3		Oct. 29–Nov. 6	Cow	E-F-012-O2-R	В
	12, 13,	Nov. 12–18	Cow	E-F-012-O3-R	В
,	23, 24	Nov. 23–27	Bull	E-M-012-O4-R	Ā
	11, 12, 13, 23, 24, 25, 26, 33, 34, 131, 211, 231 private land only	Oct. 15–19	Either	E-E-011-P1-R	A
	11, 12, 13, 23, 24, 211 private land only	Oct. 1–Nov. 30 <i>Late</i>	Cow	E-F-011-P5-R	В
	23, 24 private land only	Dec. 1—31 <i>Late</i>	Cow	E-F-023-P5-R	В

PRESERVE. CONSERVE. ENJOY. LEAVE NO TRACE!

The LEAVE NO TRACE PRINCIPLES are the best way to minimize your impact while hunting:

PLAN AHEAD AND PREPARE: Get permission to hunt private land, respect road closures, leave gates as found.



► TRAVEL AND CAMP ON DURABLE SURFACES: Good campsites are found, not made. Use existing sites whenever possible.

U

2

2

- ► DISPOSE OF WASTE PROPERLY: Pack it in, pack it out. All trash including food scraps and toilet paper.
- ► LEAVE WHAT YOU FIND: Sight-in firearms away from hunting areas, do not use signs for target practice. Clean all gear between trips.
- ► MINIMIZE CAMPFIRE IMPACTS: Use an established fire ring or fire pan, and don't put trash or food in the fire pit.
- ▶ RESPECT WILDLIFE: Never feed wild animals; store your camp food and trash securely.
- BE CONSIDERATE TO OTHER VISITORS: Be aware of the direction you shoot and be courteous and welcoming to others you see.

The LNT Center respects the tradition of hunting on public lands, expects hunters to abide by state game and hunting laws, and encourages all hunters to put Leave No Trace skills and ethics into action on every hunt. This copyrighted information was reprinted under partnership with the Leave No Trace Center for Outdoor Ethics. For more information, visit: **LNT.org**

UNIT	VALID GMUs	DATES	SEX	HUNT CODE	LIST
	11, 12, 13, 23, 24, 25, 26, 33, 34, 131, 211, 231	0ct. 15–19	Bull	E-M-011-O1-R	A
	11, 12, 13, 23, 24, 33, 131, 211, 231	0ct. 15–19	Cow	E-F-011-O1-R	В
	11, 12, 13, 23, 24, 211	Nov. 23—27	Cow	E-F-011-O4-R	В
	12, 13,	Oct. 29-Nov. 6	Cow	E-F-012-O2-R	В
	23, 24	Nov. 12–18	Cow Bull	E-F-012-O3-R	B
24	11, 12, 13, 23, 24, 25, 26, 33, 34, 131, 211, 231 private land only	Nov. 23–27 Oct. 15–19	Either	E-M-012-O4-R E-E-011-P1-R	A
	11, 12, 13, 23, 24, 211 private land only	Oct. 1–Nov. 30 Late	Cow	E-F-011-P5-R	В
	23, 24 private land only	Dec. 1—31 <i>Late</i>	Cow	E-F-023-P5-R	В
	11, 12, 13, 23, 24, 25, 26, 33, 34, 131, 211, 231	0ct. 15–19	Bull	E-M-011-O1-R	A
	25, 26, 34	0ct. 15–19	Cow	E-F-025-O1-R	В
		Oct. 29–Nov. 6	Cow	E-F-025-O2-R	В
	25, 26	Nov. 12–18 Nov. 23–27	Cow Cow	E-F-025-O3-R E-F-025-O4-R	B B
25	25	Nov. 23–27 Nov. 23–27	Bull	E-M-025-O4-R	A
23	11, 12, 13, 23, 24, 25, 26, 33, 34, 131, 211, 231 private land only	Oct. 15–19	Either	E-E-011-P1-R	A
	25, 26, 231 private land only	Aug. 15– Jan. 15 <i>Late</i>	Cow	E-F-025-P5-R	В
	11, 12, 13, 23, 24, 25, 26, 33, 34, 131, 211, 231	Oct. 15–19	Bull	E-M-011-O1-R	A
	25, 26, 34	Oct. 15-19	Cow	E-F-025-O1-R	B
	25, 26	Oct. 29–Nov. 6 Nov. 12–18	Cow Cow	E-F-025-O2-R E-F-025-O3-R	B B
	-,	Nov. 23–27	Cow	E-F-025-O4-R	B
	26	Nov. 23–27	Bull	E-M-026-O4-R	A
26	11, 12, 13, 23, 24, 25, 26, 33, 34, 131, 211, 231 private land only	0ct. 15–19	Either	E-E-011-P1-R	A
	25, 26, 231 private land only	Aug. 15— Jan. 15 <i>Late</i>	Cow	E-F-025-P5-R	В
	26	Dec. 1—Jan. 15 <i>Late</i>	Cow	E-F-026-L1-R	В

UNIT	VALID GMUs	DATES	SEX	HUNT CODE	LIST
		0ct. 15–19	Either	E-E-027-O1-R	A
			Cow	E-F-027-O1-R	В
	27	Oct. 29–Nov. 6	Cow	E-F-027-O2-R	B
		Nov. 12–18	Cow	E-F-027-O3-R	B
		Nov. 23–27	Either	E-E-027-O4-R	A
		0.05.00	Cow	E-F-027-O4-R	B
27		0ct. 15–19	Either	E-E-027-P1-R	A
	27	Nov. 23–27	Either	E-E-027-P4-R	Α
	private land	Sept. 1–			
	only	Jan. 31	Cow	E-F-027-P5-R	В
		Late			
	27	Dec. 3–11	Cow	E-F-027-L1-R	В
		Late	Either	E-E-028-O1-R	A
		0ct. 15–19	Cow	E-F-028-O1-R	B
		Oct. 29–Nov. 6	Cow	E-F-028-O2-R	B
	28, 37	Nov. 12–18	Cow	E-F-028-O3-R	В
		Nov. 23–27	Either	E-E-028-O4-R	Α
			Cow	E-F-028-O4-R	В
28		0ct. 15–19	Either	E-E-028-P1-R	A
	28, 37	Nov. 23–27	Either	E-E-028-P4-R	A
	private land only	Sept. 1— Jan. 31	Cow	E-F-028-P5-R	В
	only	Late	COW	L I 020-FJ-N	U
	70 77	Dec. 3–11	6		D
	28, 37	Late	Cow	E-F-028-L1-R	В
		0ct. 15–19	Bull	E-M-029-O1-R	Α
		UCL. 15-19	Cow	E-F-029-O1-R	Α
		Oct. 29–Nov. 6	Bull	E-M-029-O2-R	A
	29		Cow	E-F-029-O2-R	A
29		Nov. 12–18	Bull	E-M-029-O3-R	A
29			Cow Bull	E-F-029-O3-R E-M-029-O4-R	A A
		Nov. 23–27	Cow	E-F-029-O4-R	A
	29	Sept. 1—		21 025 011	
	private land		Cow	E-F-029-P5-R	В
	only	Late			
	21, 22, 30,	0ct. 15–19	Bull	E-M-021-O1-R	A
	31, 32	New 22, 27	Cow	E-F-021-O1-R	B
		Nov. 23-27	Bull	E-M-021-O4-R	A
	21, 30	Oct. 29–Nov. 6 Nov. 12–18	Cow Cow	E-F-021-O2-R E-F-021-O3-R	B B
	21, 50	Nov. 23–27	Cow	E-F-021-O4-R	B
30	21, 22, 30,				
	31, 32	0ct. 15–19	Either	E-E-021-P1-R	Α
	private land	000.15 15	LIUICI		л
	only	Doc 15			
	30	Dec. 15– Jan 15	Cow	E-F-030-L1-R	В
	50	Late	2011	2. 000 LT I	
		0ct. 15–19	Bull	E-M-021-O1-R	A
	21, 22, 30, 31, 32		Cow	E-F-021-O1-R	В
	51, 52	Nov. 23–27	Bull		Α
	21	Oct. 29–Nov. 6	Cow	E-F-031-O2-R	B
	31	Nov. 12–18	Cow	E-F-031-O3-R	B
	21, 22, 30,	Nov. 23–27	Cow	E-F-031-O4-R	В
31	31, 32	0 . 15 10	E.U.	F F 434 D4 D	
	private land	0ct. 15–19	Either	E-E-021-P1-R	A
	only				
	22, 31, 32	Oct. 15–Dec.	C		n
	private land	Lata	Cow	E-F-022-P5-R	В
	only	<i>Late</i> Dec. 15–Jan. 15	<i>,</i>	F F 634 1 4 5	
	31	Late	Cow	E-F-031-L1-R	В
	21, 22, 30,	0ct. 15–19	Bull	E-M-021-O1-R	Α
	31, 32		Cow	E-F-021-O1-R	B
		Nov. 23-27	Bull		A
	32	Oct. 29-Nov. 6		E-F-032-O2-R	B R
	52	Nov. 12–18 Nov. 23–27	Cow Cow	E-F-032-O3-R E-F-032-O4-R	B B
32	21, 22, 30,		2011	2. 332 OT II	
	31, 32	Oct 15, 10	Fithor	F_F_021 D1 D	٨
	private land	0ct. 15–19	Either	E-E-021-P1-R	A
	only	0++ 15 D			
	22, 31, 32 private land	Oct. 15–Dec.	(0)4	E-F-022-P5-R	В
	11 L	su Late		с-г-022-го-к	D
					1

	VALID				
UNIT	GMUs	DATES	SEX	HUNT CODE	LIST
	11, 12, 13, 23, 24, 25, 26, 33, 34, 131, 211, 231	Oct. 15-19	Bull	E-M-011-O1-R	A
	11, 12, 13, 23, 24, 33, 131, 211, 231	0ct. 15-19	Cow	E-F-011-O1-R	В
		Oct. 29–Nov. 6	Cow	E-F-033-O2-R	В
22	33	Nov. 12–18	Cow	E-F-033-O3-R	B
33		Nov. 23–27	Bull Cow	E-M-033-O4-R E-F-033-O4-R	A B
	11, 12, 13, 23, 24, 25, 26, 33, 34, 131, 211, 231 private land only	0ct. 15–19	Either	E-E-011-P1-R	A
	33	Nov. 23–27	Either	E-E-033-P4-R	Α
	private land	Dec. 1–Jan. 31	Cow	E-F-033-P5-R	В
	only 11, 12, 13, 23, 24, 25, 26, 33, 34, 131, 211, 231	<i>Late</i> Oct. 15–19	Bull	E-M-011-O1-R	A
	25, 26, 34	0ct. 15–19	Cow	E-F-025-O1-R	В
		Oct. 29–Nov. 6	Cow	E-F-034-O2-R	В
	34	Nov. 12–18	Cow	E-F-034-O3-R	B
24		Nov. 23–27	Bull Cow	E-M-034-O4-R E-F-034-O4-R	A B
34	11, 12, 13, 23, 24, 25, 26, 33, 34, 131, 211, 231 private land only	0ct. 15–19	Either	E-E-011-P1-R	A
	34 private land only	Aug. 15— Jan. 15 <i>Late</i>	Cow	E-F-034-P5-R	В
	35, 36, 361	0ct. 15–19	Either	E-E-035-O1-R	A
	,,		Cow	E-F-035-O1-R	A
		Oct. 29–Nov. 6 Nov. 12–18	Cow Cow	E-F-035-O2-R E-F-035-O3-R	A A
	35		Either	E-E-035-O4-R	A
		Nov. 23–27	Cow	E-F-035-O4-R	A
35	35, 36, 361 private land only		Either	E-E-035-P1-R	A
	35 private land only	Aug. 15– Jan. 15 Late	Cow	E-F-035-P5-R	В
	35, 36	Nov. 26—Dec. 4 <i>Late</i> Dec. 15—Jan. 15 <i>Late</i>	Cow	E-F-035-L1-R	A
	35, 36, 361	0ct. 15–19	Either	E-E-035-O1-R	A
			Cow Cow	E-F-035-O1-R	A A
		Oct. 29–Nov. 6 Nov. 12–18	Cow	E-F-036-O2-R E-F-036-O3-R	A
	36, 361		Either	E-E-036-O4-R	A
36	35, 36, 361 private land	Nov. 23–27 Oct. 15–19	Cow Either	E-F-036-O4-R E-E-035-P1-R	A A
	only 36, 361 private land only	Aug. 15— Jan. 15 <i>Late</i>	Cow	E-F-036-P5-R	В
	35, 36	Nov. 26–Dec. 4 <i>Late</i> Dec. 15–Jan. 15 <i>Late</i>	Cow	E-F-035-L1-R	A
37	see unit 28				

ELK

UNIT	VALID GMUs	DATES	SEX	HUNT CODE	LIST
		0ct. 15–19	Bull	E-M-038-O1-R	А
		UCL. 15-19	Cow	E-F-038-O1-R	В
		Oct. 29–Nov. 6	Cow	E-F-038-O2-R	В
	38	Nov. 12–18	Cow	E-F-038-O3-R	В
			Bull	E-M-038-O4-R	A
		Nov. 23–27			
	20		Cow	E-F-038-O4-R	В
38	38 private land only	Sept. 1—Jan. 31 <i>Late</i>	Cow	E-F-038-P5-R	В
	■38 Jefferson Co. portion only	Sept. 1—Jan. 31 <i>Late</i>	Cow	E-F-038-L1-R	В
	=38 Landow	ner permission is a	dvisable b	efore applying.	
	Most land is p	nivale.	Bull	E M 020 O1 D	٨
		0ct. 15–19		E-M-039-O1-R	A
			Cow	E-F-039-O1-R	A
	-	Oct. 29-Nov. 6	Bull	E-M-039-O2-R	A
	- 39		Cow	E-F-039-O2-R	A
		Nov. 12–18	Bull	E-M-039-O3-R	A
		1107.12-10	Cow	E-F-039-O3-R	Α
		N 22 27	Bull	E-M-039-O4-R	Α
		Nov. 23–27	Cow	E-F-039-O4-R	A
39	39 See "Lan	d Closures & Use Re			
33	39			, -y	
	private land only	Sept. 1–Jan. 31 <i>Late</i>	Cow	E-F-039-P5-R	В
	■39, ■391 private land only	Sept. 1—Jan. 31 <i>Late</i>	Cow	E-F-391-P5-R	C
	* *	vate land only in J	efferson (n nortion of 39	
		and only in 391. L			
	advisable be	fore applying.	unuownei	permission is	
	uuvisuoie oei	ore applying.	Fithor ⊥	E-E-040-O1-R	٨
		0ct. 15–19			A
			Cow	E-F-040-O1-R	B
	■ 40	Oct. 29-Nov. 6	Either	E-E-040-O2-R	A
			Cow	E-F-040-O2-R	В
		Nov. 12–18	Either	E-E-040-O3-R	Α
		1100.12-10	Cow	E-F-040-O3-R	В
40			Either	E-E-040-O4-R	Α
	1	Nov. 23–27	Cow	E-F-040-O4-R	В
	-40 Landow	ner permission is a			
	Most land is		uvisubie l	eiore appryring.	
	40				
	private land only	Sept. 1– Nov. 30 <i>Late</i>	Cow	E-F-040-P5-R	В
	41, 42, 52,	0ct. 15–19	Bull	E-M-041-O1-R	А
	411, 421,				
	521	Nov. 23–27	Bull	E-M-041-O4-R	A
	41, 42, 52,	0ct. 15–19	Cow	E-F-041-O1-R	В
	411, 421		_		_
		Oct. 29–Nov. 6	Cow	E-F-041-O2-R	В
	41	Nov. 12–18	Cow	E-F-041-O3-R	В
41		Nov. 23–27	Cow	E-F-041-O4-R	В
	41, 42, 52, 411, 421, 521	0ct. 15–19	Either	E-E-041-P1-R	A
	private land only	Nov. 23–27	Either	E-E-041-P4-R	A
	41 private land only	Sept. 1—Jan. 31 <i>Late</i>	Cow	E-F-041-P5-R	В
	41, 42, 52,	0ct. 15–19	Bull	E-M-041-O1-R	A
	411, 421,	Nov. 23–27	Bull	E-M-041-O4-R	A
	521	1101.25 27	Duii		
	41, 42, 52,	0ct. 15–19	Cow	E-F-041-O1-R	В
	411, 421				
		Oct. 29–Nov. 6	Cow	E-F-042-O2-R	В
	42	Nov. 12–18	Cow	E-F-042-O3-R	В
42		Nov. 23–27	Cow	E-F-042-O4-R	В
42	41, 42, 52, 411, 421, 521	0ct. 15–19	Either	E-E-041-P1-R	A
	private land only	Nov. 23–27	Either	E-E-041-P4-R	A
	42 private land only	Dec. 1—Jan. 31 <i>Late</i>	Cow	E-F-042-P5-R	В
		. <u>.</u>	<u>.</u>		

charactering 43, 471O.C. 15-19Effer (GWEF-043-01-R (GWA B (GW43-43Nov. 12-18CowEF-043-02-R (GWB EF-043-03-RB B (GW43, 471 private land 0h/O.C. 15-19Either (GWEF-043-03-R EF-043-03-RA B B (GWA GW43Aug. 15- private land and 1315 acteCowEF-043-04-R EF-043-04-RA B B A (GWA GWA EF-043-04-RA B B A CW44Aug. 15- private land and 1315 acteCowEF-043-04-R CWA CWA CW44Aug. 15- private land and 12-ECowEF-044-01-R CWA CWA CW44O.C. 15-19 O.C. 29-Nov. 6GWEF-044-01-R CWA CWA CW44Nov. 23-27GWEF-044-01-R CWA CWA CW44Nov. 23-27GWEF-044-01-R CWA CWA CW45Nov. 23-27GWEF-044-01-R CWA CWA CW45Nov. 23-27GWEF-044-01-R CWA CWA CW46Nov. 23-27GWEF-044-01-R CWA CWA CW46Nov. 23-27BullE-M-040-02-R CWA CWA CW46Nov. 23-27BullE-M-040-01-R CWA CWA CW47Nov. 23-27BullE-M-040-01-R CWA CWA CW46Nov. 12-18	UNIT	VALID	DATES	SEX	HUNT CODE	LIST
 e43, 471 OCL, 15-19 OW EF-043-O1-R B A3, 471 OV. 12-18 OW EF-043-O2-R B Either EF-043-O4-R B Either EF-043-O4-R B Either EF-043-O4-R B B Either EF-043-O4-R A A3, 471 Ord, 15-19 Either EF-043-P1-R A Aug, 15- private land Jan, 15 Cow EF-043-P5-R B E-M-044-O1-R A Oct, 15-19 Cow EF-044-O1-R A Oct, 29-Nov, 6 Buil EM-046-O1-R A Oct, 29-Nov, 6 B	onin	GMUs				
430ct. 29-Nov. 6CowEF-043-02-RBNov. 23-27EitherEF-043-03-RB13, 43, 471ordCouEF-043-04-RA1443, 471ordCouEF-043-04-RA15cowEF-043-P1-RA16advanceservation camping permit required for someareasing servation camping permit required for some16advanceservation camping permit required for someareasing servation camping permit required for some17advanceservation camping permit required for someareasing servation camping permit required for some18advanceservation camping permit required for someareasing servation camping permit required for some18advanceservation camping permit required for someareasing servation camping permit required for some18advanceservation camping permit required for someareasing servation camping permit required for some18advanceservation camping permit required for someareasing servation camping permit required for some18advanceservation camping permit required for someareasing servation camping permit required for some18advanceservation camping permit required for someareasing servation camping permit required for some18advanceservation camping permit required for someareasing servation camping servation c		■ 43, 471	0ct. 15–19			
+43Nov. 12-18CowE-F-043-O3-RRA3, 471 onlyov. 23-27EitherE-E-043-O4-RAA3, 471 onlyov. 15-19 Jn. 15EitherE-E-043-P1-RAA3Aug. 15- Jn. 15CowE-F-043-P5-RB-43 Advanceeservation cames/mss/mideless. More informations fs. uscale.gov/whiter/verA44AdvanceServation cames/mss/mideless. More informations fs. uscale.gov/whiter/verA44AdvanceCu: 29-Nov. 6CowE-F-044-O1-RAAdvanceCu: 29-Nov. 6CowE-F-044-O1-RAAdvanceNov. 23-27BullE-M-046-O1-RANov. 12-18CowE-F-046-O1-RANov. 12-18CowE-F-046-O1-RAAdvanceSept.1-Jan. 31 CowCowE-F-046-O2-RANov. 12-18CowE-F-044-O1-RAAdvanceSept.1-Jan. 31 CowCowE-F-044-O2-RAAdvanceSept.1-Jan. 31 CowCowE-F-044-O2-RAAdvanceSept.1-Jan. 31 CowCowE-F			Oct 29-Nov 6			
443			÷			
A3Mov. 23-2/CowE-F-043-O4-RBA3, 471 private land onlyOct. 15-19 Jan. 15 LateEitherE-E-043-P1-RAA3Aug. 15- private land ad3 Advance reservation camping permit required for some areas in the Maroon Bells-Snowmass Wilderness. More information: fs.uscla.gov/whiterver GowE-F-043-P5-RBA4Aug. 15- private land areas in the Maroon Bells-Snowmass Wilderness. More information: fs.uscla.gov/whiterver MovAA4Oct. 15-19 Nov. 23-27BullE-M-044-O1-RAA4Nov. 23-27BullE-M-044-O1-RANov. 23-27BullE-M-044-O1-RAA4Nov. 23-27BullE-M-044-O1-RANov. 12-18CowE-F-044-O1-RANov. 23-27GowE-F-044-O1-RANov. 23-27BullE-M-045-O1-RANov. 12-18CowE-F-046-O1-RANov. 12-18CowE-F-046-O1-RANov. 12-18GowE-F-046-O1-RANov. 12-18GowE-F-046-O1-RANov. 12-18BullE-M-046-O2-RANov. 12-18GowE-F-046-O1-RANov. 23-27BullE-M-046-O1-RANov. 12-18GowE-F-046-O1-RANov. 12-18GowE-F-046-O1-RANov. 23-27BullE-M-046-O1-RANov. 23-27BullE-M-046-O1-RANov. 12-18GowE-F-046-O1-R <td></td> <td>=43</td> <td>1107.12-10</td> <td></td> <td></td> <td></td>		= 43	1107.12-10			
4343,471 private land onlyOct. 15–19 lan. 15 lan. 16 lan. 15 lan. 15 lan. 15 lan. 16 lan. 16			Nov. 23–27			
yrivate land onlyOct. 15–19 LateEither EitherE-E-043-P1-R E-F-043-P5-RA B B B E-F-043-P5-RB B B B B B B B CowE-F-043-P5-R E-F-044-O1-R A CowB E-F-044-O1-R A CowB E-F-044-O1-R A CowB E-F-044-O1-R A<		12 171		COW	L-1-043-04-N	D
private land onlyJan. 15 LateCowE-F-043-P5-RB-43 Advance reservations permit required for some information: fs.uscla.gov/witerver44A4,45,47, 444Oct. 15-19BullE-M-044-O1-RAA4,45,47, 444Oct. 12-18CowE-F-044-O2-RAA4Nov. 23-27BullE-M-044-O1-RAA4,45,47, 444Oct. 15-19BullE-M-044-O2-RAA5Nov. 23-27BullE-M-044-O2-RANov. 23-27CowE-F-044-O2-RANov. 23-27CowE-F-044-O2-RANov. 23-27BullE-M-045-O4-RANov. 23-27BullE-M-045-O4-RANov. 23-27BullE-M-045-O4-RANov. 23-27BullE-M-046-O1-RAOct. 15-19BullE-M-046-O1-RANov. 23-27BullE-M-046-O1-RANov. 23-27BullE-M-046-O1-R	43	private land	0ct. 15–19	Either	E-E-043-P1-R	A
areasin the Maroon Bells-Snowmäss Wilderiness. More information: fs.usda.gov/whiteriver Bull E-M-044-O1-R A 44 0.ct. 15-19 Cow E-F-044-O2-R A 0.dt. 129-Nov. 6 Cow E-F-044-O2-R A 0.dt. 29-Nov. 6 Cow E-F-044-O2-R A 44 Nov. 23-27 Cow E-F-044-O1-R A 44 Nov. 23-27 Bull E-M-044-O1-R A 44 Nov. 23-27 Bull E-M-044-O1-R A 0.dt. 15-19 Bull E-M-044-O1-R A Nov. 12-18 Cow E-F-044-O2-R A Nov. 23-27 Bull E-M-046-O1-R A Nov. 23-27 Bull E-M-046-O1-R A 0.dt. 15-19 Bull E-M-046-O1-R A 0.dt. 29-Nov. 6 Cow E-F-046-O1-R A Nov. 23-27 Bull E-M-046-O1-R A 0.dt. 29-Nov. 6 Bull E-M-046-O1-R A 0.dt. 29-Nov.6 Bull E-M-046-O1-R		private land	Jan. 15	Cow	E-F-043-P5-R	В
440ct. 15-19BullF-M-044-O1-RA0ct. 29-Nov. 6CowE-F-044-O2-RANov. 12-18CowE-F-044-O3-RANov. 23-27CowE-F-044-O3-RA44Nov. 23-27BullE-M-044-O4-RA44Nov. 23-27BullE-M-044-O4-RA44Nov. 23-27BullE-M-044-O4-RA44Nov. 23-27BullE-M-044-O4-RA44Nov. 23-27CowE-F-044-O3-RANov. 12-18CowE-F-044-O1-RANov. 23-27BullE-M-045-O4-RANov. 23-27BullE-M-046-O1-RANov. 23-27BullE-M-046-O1-RANov. 12-18BullE-M-046-O2-RANov. 12-18BullE-M-046-O2-RANov. 12-18BullE-M-046-O3-RANov. 23-27BullE-M-046-O3-RANov. 23-27BullE-M-046-O3-RANov. 23-27BullE-M-046-O3-RANov. 23-27CowE-F-044-O3-RANov. 23-27CowE-F-044-O3-RANov. 23-27CowE-F-044-O1-RANov. 23-27CowE-F-044-O1-RANov. 23-27CowE-F-044-O1-RANov. 23-27CowE-F-044-O1-RANov. 23-27CowE-F-044-O1-RANov. 23-27CowE-F-044-O1-RANov. 23-27Cow <t< td=""><td></td><td>areas in the N</td><td>1aroon Bells-Snow</td><td>mass Wild</td><td>lerness. More</td><td></td></t<>		areas in the N	1aroon Bells-Snow	mass Wild	lerness. More	
44,45,47, 4440ct.15-19cowE-F-044-O.1-RANov. 12-18CowE-F-044-O.2-RANov. 23-27CowE-F-044-O.3-RAAuNov. 23-27BullE-M-044-O.1-RAAuNov. 23-27BullE-M-044-O.1-RAAuOct. 15-19BullE-M-044-O.1-RANov. 12-18CowE-F-044-O.1-RANov. 23-27CowE-F-044-O.1-RANov. 23-27BullE-M-045-O.1-RANov. 23-27BullE-M-046-O.1-RAOct. 15-19CowE-F-046-O.1-RAOct. 15-19CowE-F-046-O.1-RAOct. 29-Nov. 6CowE-F-046-O.1-RAOct. 29-Nov. 6CowE-F-046-O.1-RAOct. 12-18BullE-M-046-O.2-RANov. 12-18BullE-M-046-O.2-RANov. 23-27BullE-M-046-O.2-RANov. 23-27BullE-M-046-O.1-RANov. 23-27BullE-M-046-O.1-RANov. 23-27BullE-M-046-O.1-RANov. 23-27BullE-M-046-O.1-RANov. 23-27BullE-M-046-O.1-RANov. 23-27BullE-M-046-O.1-RANov. 23-27BullE-M-046-O.1-RANov. 23-27CowE-F-046-O.1-RANov. 23-27CowE-F-046-O.1-RANov. 23-27CowE-F-046-O.1-RANov.						Α
44.44,45,47, (4440ct. 29-Nov. 6 Nov. 23-27CowEF-044-O2-R E-044-O1-RA A A44Nov. 23-27BullE-M-044-O1-R CowA EF-044-O1-RA A Ct. 29-Nov. 6CowEF-044-O1-R A CowA A A A Ct. 29-Nov. 6CowEF-044-O1-R A A Ct. 29-Nov. 6A CowA Ct. 29-Nov. 6CowEF-044-O1-R A A A Ct. 29-Nov. 6A CowEF-044-O1-R A A A Ct. 29-Nov. 6A CowEF-044-O1-R A A A CowA A A A A Ct. 15-19A BullE-M-045-O1-R A A CowA A CowA Cow46Nov. 23-27BullE-M-046-O1-R CowA CowA CowA CowA Cow46Nov. 12-18BullE-M-046-O1-R CowA CowA CowA CowA Cow47A A CovSept. 1-Jan. 31 CowCowE-F-046-O3-R CowA CowA CowA Cow47A 			0ct. 15–19			
44Nov. 12-18CowE-F-044-O3-RANov. 23-27CowE-F-044-O4-RA44Nov. 23-27BullE-M-044-O4-RA44Nov. 23-27BullE-M-044-O1-RA44Oct. 15-19BullE-M-044-O1-RA0ct. 29-Nov. 6CowE-F-044-O3-RANov. 23-27CowE-F-044-O3-RANov. 23-27CowE-F-044-O3-RA45Nov. 23-27BullE-M-045-O4-RACowE-F-046-O1-RACowE-F-046-O1-RA0ct. 15-19BullE-M-046-O1-RAA0ct. 29-Nov. 6BullE-M-046-O1-RA0ct. 29-Nov. 6BullE-M-046-O1-RA0ct. 29-Nov. 6BullE-M-046-O1-RANov. 12-18BullE-M-046-O1-RANov. 23-27BullE-M-046-O1-RANov. 23-27BullE-M-046-O1-RA100Sept. 1-Jan. 31 CowE-F-046-O1-RA144Sept. 1-Jan. 31 CowCowE-F-044-O1-RA144Sept. 1-Jan. 31 CowCowE-F-044-O1-RA144Sept. 1-Jan. 31 CowCowE-F-044-O1-RA144Sept. 1-Jan. 31 CowCowE-F-044-O1-RA144Sept. 1-Jan. 31 CowCowE-F-044-O1-RA144Sept. 1-Jan. 31 CowCowE-F-044-O1-RA144Sept. 1-Jan. 31 CowCow	44		Oct. 29-Nov. 6			A
Image in the image. The image is the image in the image. The image in the image. The image in the image. T	44	-444				
44Nov. 23-27BullE-M-044-O4-RAA 44,45,47, 444Oct. 15-19BullE-M-044-O1-RAOct. 12-18CowE-F-044-O2-RANov. 23-27CowE-F-044-O3-RANov. 23-27CowE-F-044-O3-RAANov. 23-27BullE-M-045-O4-RAASov. 23-27BullE-M-046-O1-RAAOct. 15-19BullE-M-046-O2-RAOct. 29-Nov. 6CowE-F-046-O3-RAOct. 29-Nov. 6BullE-M-046-O3-RAOct. 29-Nov. 6BullE-M-046-O3-RAOct. 29-Nov. 6BullE-M-046-O3-RAOct. 29-Nov. 6BullE-M-046-O3-RAOv. 23-27BullE-M-046-O3-RAOv. 23-27BullE-M-046-O3-RAOv. 23-27BullE-M-046-O1-RAOv. 23-27CowE-F-046-O3-RAOv. 23-27CowE-F-046-O3-RAOv. 23-27CowE-F-044-O1-RAOv. 23-27CowE-F-044-O3-RAOv. 23-27CowE-F-044-O3-RAOv. 23-27CowE-F-046-O3-RAOv. 23-27CowE-F-046-O3-RAOv. 23-27CowE-F-046-O3-RAOv. 23-27GowE-F-046-O3-RAOv. 23-27BullE-M-046-O3-RAOv. 23-27BullE-M-046-O3-RAOv. 23-27Bu						
A5Bull (ch. 15-19)Bull (ch. 29-Nov. 6)E-H-044-O1-R (ch. 29-Nov. 6)A (ch. 29-Nov. 6)Com (ch. 29-Nov. 6)45Nov. 23-27Com (ch. 29-Nov. 6)E-F-044-O3-R (ch. 23-27)A (ch. 23-27)45Nov. 23-27Bull (ch. 15-19)E-M-045-O4-R (ch. 29-Nov. 6)A (ch. 29-Nov. 6)46Oct. 15-19Bull (ch. 29-Nov. 6)Bull (ch. 29-Nov. 6)E-F-046-O1-R (ch. 29-Nov. 6)A (ch. 29-Nov. 6)46Oct. 29-Nov. 6)Bull (ch. 29-Nov. 6)Bull (ch. 29-Nov. 6)E-H-046-O2-R (ch. 29-Nov. 6)A (ch. 29-Nov. 6)46Nov. 12-18Bull (ch. 29-Nov. 6)Bull (ch. 29-Nov. 6)E-H-046-O3-R (ch. 21-14)A (ch. 21-14)47Nov. 23-27Bull (ch. 29-Nov. 6)E-H-046-O1-R (ch. 29-Nov. 6)A (ch. 29-Nov. 6)A (ch. 29-Nov. 6)A (ch. 29-Nov. 6)A (ch. 29-Nov. 6)A (ch. 29-Nov. 6)A (ch. 21-14)A (ch. 21		44				
44,45,47, 4440ct. 15–190cwE-F-044-O1-RA0ct. 22–Nov. 6CowE-F-044-O2-RANov. 12–18CowE-F-044-O3-RANov. 23–27GowE-F-044-O3-RA45Nov. 23–27BullE-M-045-O4-RAACowE-F-046-O1-RAAOct. 15–19BullE-M-046-O1-RAOct. 29–Nov. 6BullE-M-046-O2-RAOct. 29–Nov. 6BullE-M-046-O3-RAOct. 29–Nov. 6BullE-M-046-O3-RANov. 12–18BullE-M-046-O3-RANov. 23–27BullE-M-046-O3-RAA-66 See "Land Closures & Use Restrictions" page 68.A46private land nly.Sept. 1–Jan. 31 lateCowE-F-046-O3-RAAOct. 15–19BullE-M-044-O1-RANov. 23–27CowE-F-044-O3-RANov. 23–27CowE-F-044-O3-RANov. 23–27CowE-F-044-O3-RANov. 23–27CowE-F-044-O3-RANov. 23–27CowE-F-044-O3-RANov. 23–27GowE-F-044-O3-RANov. 23–27CowE-F-044-O3-RANov. 23–27GowE-F-044-O3-RANov. 23–27GowE-F-044-O3-RANov. 23–27GowE-F-044-O3-RANov. 23–27BullE-M-048-O3-RAQC1.29-Nov.6BullE-M-			1101. 2J 2/			
4544,45,47, 444Oct. 29–Nov. 6CowE-F-044-O2-RA A Nov. 23–27K SomK Som45Nov. 23–27GowE-F-044-O3-RA A SomA45Nov. 23–27BullE-M-045-O4-RA CowA SomA Som46Oct. 15–19BullE-M-046-O1-RA CowA CowE-F-046-O2-RA Som46Oct. 29–Nov. 6BullE-M-046-O2-RA CowA CowE-F-046-O3-RA Som46Nov. 12–18BullE-M-046-O3-RA CowE-F-046-O3-RA Som47A Seet. 1–Jan. 31 ateCowE-F-046-O4-R CowA SomA Som47Oct. 15–19BullE-M-044-O1-RA SomA Som47Nov. 23–27CowE-F-046-O3-RA SomA Som47Nov. 23–27GowE-F-046-O1-RA SomA Som47Nov. 23–27GowE-F-044-O1-RA Som48A SomComE-F-044-O1-RA Som49A A Oct. 15–19BullE-M-048-O1-RA Cow49A A Oct. 29–Nov. 6GowE-F-044-O2-RA Cow49A A Oct. 29–Nov. 6GowE-F-044-O2-RA Cow49A Oct. 29–Nov. 6GowE-F-044-O2-RA Cow49A Oct. 29–Nov. 6BullE-M-048-O1-RA Cow49A Oct. 29–Nov. 6Bul			0ct. 15–19	÷		
45 444 Nov. 12-18 Cow E-F-044-O3-R A Nov. 23-27 Cow E-F-044-O4-R A 45 Nov. 23-27 Bull E-M-045-O4-R A 45 Nov. 23-27 Bull E-M-046-O1-R A 0ct. 15-19 Bull E-M-046-O2-R A 0ct. 29-Nov. 6 Bull E-M-046-O3-R A 0ct. 29-Nov. 6 Bull E-M-046-O3-R A Nov. 23-27 Bull E-M-046-O3-R A Nov. 23-27 Bull E-M-046-O3-R A 46 frivate land Sept. 1-Jan. 31 Cow E-F-046-O3-R A 46 frivate land Sept. 1-Jan. 31 Cow E-F-044-O1-R A 44, 45, 47, Oct. 15-19 Bull E-M-044-O1-R A Nov. 23-27 Cow E-F-044-O3-R A Nov. 23-27 Gow E-F-044-O3-R A Nov. 23-27 Bull E-M-047-O4-R A Nov. 23-27 Bul	45		Oct 29_Nov 6			
Nov. 23-27CowE-F-044-O4-RA45Nov. 23-27BullE-M-045-O4-RAAOct. 15-19BullE-M-046-O1-RAOct. 15-19BullE-M-046-O2-RAOct. 29-Nov. 6BullE-M-046-O2-RAOct. 29-Nov. 6BullE-M-046-O3-RAOv. 12-18BullE-M-046-O3-RANov. 12-18BullE-M-046-O3-RAOv. 23-27BullE-M-046-O4-RA-46 See "Land Closures & Use Restrictions," page 68.A46private land private land onlySept. 1-Jan. 31 lateCowE-F-046-P5-RB44, 45, 47, 444Oct. 15-19BullE-M-044-O1-RANov. 23-27CowE-F-044-O3-RANov. 23-27CowE-F-044-O3-RANov. 23-27CowE-F-044-O3-RANov. 23-27GowE-F-044-O3-RANov. 23-27GowE-F-044-O3-RANov. 23-27GowE-F-044-O3-RANov. 23-27GowE-F-048-O3-RANov. 23-27BullE-M-048-O3-RANov. 23-27BullE-M-048-O3-RANov. 23-27BullE-M-048-O3-RANov. 23-27BullE-M-048-O3-RANov. 23-27BullE-M-048-O3-RANov. 23-27BullE-M-048-O3-RANov. 23-27BullE-M-048-O3-RAQC1.5-19Bull </td <td>45</td> <td>444</td> <td>*</td> <td></td> <td></td> <td></td>	45	444	*			
45Nov. 23-27BullE-M-045-O4-RA0ct. 15-19BullE-M-046-O1-RA0ct. 15-19BullE-M-046-O1-RA0ct. 29-Nov. 6BullE-M-046-O2-RA0ct. 29-Nov. 6BullE-M-046-O2-RA0cv. 12-18BullE-M-046-O3-RANov. 12-18BullE-M-046-O3-RA0cv. 23-27BullE-M-046-O4-RA-46 See "Land Closures & Use Restrictions," page 68.GovE-F-046-O5-R46Sept. 1-Jan. 31CowE-F-046-O1-RA44, 45, 47,Oct. 15-19BullE-M-044-O1-RA0ct. 129-Nov. 6CowE-F-044-O2-RANov. 23-27CowE-F-044-O3-RANov. 23-27CowE-F-044-O3-RANov. 23-27BullE-M-047-O4-RANov. 23-27CowE-F-044-O3-RANov. 23-27BullE-M-048-O2-RAOct. 29-Nov. 6CowE-F-048-O3-RAOct. 29-Nov. 6BullE-M-048-O2-RAOct. 29-Nov. 6BullE-M-048-O3-RAOv. 23-27BullE-M-048-O3-RAOv. 23-27BullE-M-048-O3-RAOv. 23-27BullE-M-048-O3-RAOv. 23-27BullE-M-048-O3-RAOv. 23-27BullE-M-048-O3-RAOv. 23-27BullE-M-048-O3-RAOv. 23-27BullE-M-048-O3-RA						
46 0.t. 15–19 Bull E.M-046-0.1-R A 0.t. 29–Nov. 6 0.t. 29–Nov. 6 Bull E.M-046-0.2-R A Nov. 12–18 Bull E.M-046-0.3-R A 0.t. 23–27 Bull E.M-046-0.4-R A -46 See "Land Cosures & Use Restrictions," page 68. A A 46 private land only Sept. 1–Jan. 31 Cow E.F-046-01-R A 44, 45, 47, 444 Oct. 15–19 Bull E.M-044-01-R A Nov. 12–18 Gow E.F-046-03-R A Nov. 23–27 Gow E.F-044-03-R A <td></td> <td>A E</td> <td></td> <td></td> <td></td> <td></td>		A E				
46 0ct. 15–19 Cow E-F-046-01-R A 0ct. 29–Nov. 6 Bull E-M-046-02-R A 0ct. 29–Nov. 6 Cow E-F-046-02-R A Nov. 12–18 Bull E-M-046-02-R A Nov. 23–27 Bull E-M-046-03-R A -46 See "Land Closures & Use Restrictions," page 68. A Cow E-F-046-04-R A 46 private land only Sept. 1–Jan. 31 late Cow E-F-046-04-R A 44, 45, 47, 444 Oct. 15–19 Bull E-M-044-01-R A Nov. 23–27 Gow E-F-044-02-R A Nov. 12–18 Cow E-F-044-02-R A Nov. 23–27 Gou E-F-044-02-R A Nov. 23–27 Gou E-F-044-02-R A Nov. 23–27 Bull E-M-047-04-R A Qct. 15–19 Bull E-M-048-01-R A Qct. 29–Nov. 6 Cow E-F-044-02-R A Qct. 29–Nov. 6 Bull E-M-048-01-R		45	NOV. 23-27			
46 Bull E-M-046-O2-R A 0ct. 29-Nov. 6 Cow E-F-046-O2-R A Nov. 12-18 Bull E-M-046-O3-R A Nov. 23-27 Bull E-M-046-O3-R A -46 See "Land Courses & Use Restrictions," page 68. A A 46 private land only Sept. 1-Jan. 31 late Cow E-F-046-O5-R A 46 private land only Oct. 15-19 Bull E-M-044-O1-R A 44, 45, 47, 444 Oct. 29-Nov. 6 Cow E-F-044-O2-R A Nov. 12-18 Cow E-F-044-O1-R A Nov. 23-27 Bull E-M-048-O1-R A Nov. 23-27 Bull E-M-048-O1-R A Nov. 12-18 Bull E-M-048-O1-R A		-	0ct. 15–19			
46 0ct. 29-Nov. 6 Nov. 12-18 Cow E-F-046-O2-R A Nov. 12-18 Bull E-M-046-O3-R A Nov. 23-27 Bull E-M-046-O3-R A -46 See "Land Closures & Use Restrictions," page 68. Cow E-F-046-O4-R A 46 private land only Sept. 1-Jan. 31 late Cow E-F-046-P5-R B 47 Oct. 15-19 Bull E-M-044-O1-R A Nov. 23-27 Cow E-F-046-P5-R B 47 Oct. 15-19 Bull E-M-044-O1-R A Nov. 12-18 Cow E-F-046-P5-R B B 47 Nov. 23-27 Bull E-M-044-O1-R A Nov. 23-27 Cow E-F-044-O2-R A 0ct. 15-19 Bull E-M-048-O1-R A 0ct. 29-Nov. 6 Cow E-F-044-O2-R A 0ct. 29-Nov. 6 Bull E-M-048-O1-R A 0ct. 29-Nov. 6 Bull E-M-048-O1-R A 0ct. 29-Nov. 6 Cow						
•46 Nov. 12–18 Bull E-M-046-O3-R A 46 Nov. 23–27 Bull E-M-046-O3-R A •46 See "Land Closures & Use Restrictions," page 68. Gow E-F-046-O4-R A 46 private land only Sept. 1–Jan. 31 at Gow E-F-046-P5-R B 47 Oct. 15–19 Bull E-M-044-O1-R A 0ct. 29–Nov. 6 Gow E-F-046-P5-R B 47 Nov. 23–27 Bull E-M-044-O1-R A Nov. 12–18 Gow E-F-046-P5-R B A 44, 45, 47, 444 Oct. 15–19 Bull E-M-044-O1-R A Nov. 23–27 Gow E-F-044-O3-R A Nov. 23–27 Bull E-M-047-O4-R A Nov. 23–27 Bull E-M-048-O1-R A Nov. 23–27 Bull E-M-048-O1-R A Nov. 12–18 Bull E-M-048-O1-R A Nov. 12–18 Bull E-M-048-O1-R A Cow E-F-048-O2-R			Oct. 29–Nov. 6			
46 Nov. 12–18 Cow E-F-046-C3-R A Nov. 23–27 Bull E-M-046-C04-R A -46 See "Land Closures & Use Restrictions," page 68. Gow E-F-046-C04-R A 46 private land only Sept. 1–Jan. 31 late Cow E-F-046-P5-R B 47 Oct. 15–19 Bull E-M-044-O1-R A 0ct. 29–Nov. 6 Cow E-F-046-P5-R A 47 Nov. 23–27 Cow E-F-044-O1-R A Nov. 23–27 Cow E-F-044-O2-R A Nov. 23–27 Bull E-M-044-O1-R A Nov. 23–27 Bull E-M-044-O1-R A Nov. 23–27 Bull E-M-048-O1-R A Nov. 23–27 Bull E-M-048-O1-R A Nov. 23–27 Bull E-M-048-O1-R A Nov. 12–18 Bull E-M-048-O1-R A Nov. 12–18 Bull E-M-048-O1-R A Nov. 12–18 Bull E-M-048-O1-R A <t< td=""><td></td><td rowspan="5"></td><td></td><td></td><td></td><td></td></t<>						
40 Nov. 23–27 Bull E-M-046-O4-R A -46 See "Land Closures & Use Restrictions," page 68. Gow E-F-046-O4-R A 46 private land only Sept. 1–Jan. 31 Late Gow E-F-046-P5-R B 47 Oct. 15–19 Bull E-M-044-O1-R A 0ct. 29–Nov. 6 Gow E-F-046-P5-R R 44, 45, 47, 444 Oct. 15–19 Bull E-M-044-O1-R A 0x. 12–18 Gow E-F-046-P5-R R A 47 Nov. 23–27 Gou E-F-044-O1-R A 47 Nov. 23–27 Bull E-M-048-O1-R A 0ct. 15–19 Bull E-M-048-O1-R A 0ct. 29–Nov. 6 Gow E-F-048-O2-R A Nov. 23–27 Bull E-M-048-O1-R A 0ct. 29–Nov. 6 Bull E-M-048-O2-R A Nov. 12–18 Bull E-M-048-O2-R A 0ct. 29–Nov. 6 Gow E-F-048-O2-R A 0ct. 29–Nov. 6			Nov. 12–18			
Nov. 23-27 Cow E-F-046-C04-R A 46 See "Land Closures & Use Restrictions," page 68. 46 1	46					
Image 68.			Nov. 23–27			
46 private land only Sept. 1–Jan. 31 Late Cow E-F-046-P5-R B 44, 45, 47, 444 Oct. 15–19 Bull E-H-044-O1-R A 0ct. 29–Nov. 6 Cow E-F-044-O1-R A Nov. 12–18 Cow E-F-044-O1-R A Nov. 23–27 Cow E-F-044-O1-R A Nov. 23–27 Cow E-F-044-O1-R A Nov. 23–27 Cow E-F-044-O1-R A Oct. 15–19 Bull E-M-048-O1-R A Oct. 29–Nov. 6 Gow E-F-048-O2-R A Nov. 23–27 Bull E-M-048-O1-R A Nov. 23–27 Bull E-M-048-O1-R A Nov. 23–27 Bull E-M-048-O1-R A Nov. 23–27 Bull E-M-049-O1-R A Nov. 12–18 Bull				:		A
private land only Sept. 1-Jan. 31 Late Cow E-F-046-P5-R B 44, 45, 47, 444 Oct. 15-19 Bull E-M-044-O1-R A 0ct. 29-Nov.6 Cow E-F-044-O1-R A Nov. 12-18 Cow E-F-044-O1-R A Nov. 23-27 Cow E-F-044-O1-R A Af Nov. 23-27 Bull E-M-048-O1-R A Af Nov. 23-27 Bull E-M-048-O1-R A Af Oct. 15-19 Bull E-M-048-O1-R A Nov. 12-18 Bull E-M-048-O1-R A Nov. 23-27 Bull E-M-048-O1-R A Qct. 29-Nov. 6 Bull E-M-048-O1-R A Qot. 29-Nov. 6 Bull E-M-049-O1-R A Qot. 29-Nov. 6 Bull E-M-049-O1-R A		÷	d Closures & Use Re	strictions,	" page 68.	
47 Bull E-M-044-O1-R A 44, 45, 47, 444 Oct. 15-19 Gow E-F-044-O1-R A Oct. 29-Nov. 6 Gow E-F-044-O1-R A Nov. 12-18 Gow E-F-044-O2-R A Nov. 23-27 Gow E-F-044-O2-R A 47 Nov. 23-27 Gow E-F-044-O4-R A 47 Nov. 23-27 Bull E-M-047-O4-R A 47 Nov. 23-27 Bull E-M-048-O1-R A 47 Nov. 23-27 Bull E-M-048-O2-R A 0ct. 15-19 Bull E-M-048-O2-R A 0ct. 29-Nov.6 Bull E-M-048-O2-R A Nov. 12-18 Bull E-M-048-O3-R A Nov. 23-27 Bull E-M-049-O1-R A Nov. 12-18		private land		Cow	E-F-046-P5-R	В
44, 45, 47, 444 0ct. 29–Nov. 6 Nov. 12–18 Cow E-F-044-C1-R A 0ct. 29–Nov. 6 Cow E-F-044-O2-R A Nov. 12–18 Cow E-F-044-O3-R A Nov. 23–27 Cow E-F-044-O3-R A 47 Nov. 23–27 Bull E-M-047-O4-R A A Ocv. 23–27 Bull E-M-048-O1-R A A Ocv. 23–27 Bull E-M-048-O1-R A A Ocv. 23–27 Bull E-M-048-O1-R A A Oct. 15–19 Bull E-M-048-O3-R A Nov. 12–18 Bull E-M-048-O3-R A Nov. 23–27 Bull E-M-048-O3-R A Nov. 23–27 Bull E-M-048-O3-R A Qct. 29–Nov. 6 Bull E-M-049-O3-R A Qot. 29–Nov. 6 Bull E-M-049-O3-R A Qov. 12–18 Bull E-M-049-O3-R A Qov. 23–27 Bull E-M-049-O3-R A			0 + 15 10	Bull	E-M-044-O1-R	Α
47 444 0ct. 29–Nov. 6 Nov. 12–18 Cow E-F-044-O2-R A A Nov. 12–18 Cow E-F-044-O3-R A Nov. 23–27 Gou E-F-044-O4-R A 47 Nov. 23–27 Guu E-F-044-O4-R A 47 Nov. 23–27 Bull E-M-048-O1-R A 0ct. 15–19 Bull E-M-048-O1-R A 0ct. 29–Nov. 6 Bull E-M-048-O2-R A 0ct. 29–Nov. 6 Bull E-M-048-O3-R A Nov. 23–27 Bull E-M-049-O3-R A Qct. 29–Nov. 6 Bull E-M-049-O2-R A Qot. 29–Nov. 6 Bull E-M-049-O3-R A Qot. 29–Nov. 6 Bull E-M-049-O3-R A Qot. 29–Nov. 6 Bull E-M-049-O3-R A Nov. 23–27			UCL. 15-19	Cow	E-F-044-O1-R	А
Nov. 12–18 Cow E-F-044-O3-R A Nov. 23–27 Cow E-F-044-O4-R A 47 Nov. 23–27 Bull E-M-047-O4-R A 47 Nov. 23–27 Bull E-M-047-O4-R A 47 Nov. 23–27 Bull E-M-048-O1-R A 0ct. 15–19 Bull E-M-048-O2-R A 0ct. 29–Nov. 6 Bull E-M-048-O2-R A 0ct. 29–Nov. 6 Bull E-M-048-O3-R A Nov. 12–18 Bull E-M-048-O3-R A Nov. 23–27 Bull E-M-048-O3-R A Nov. 23–27 Bull E-M-048-O3-R A Nov. 23–27 Bull E-M-049-O1-R A Qct. 29–Nov. 6 Bull E-M-049-O1-R A Qct. 29–Nov. 6 Bull E-M-049-O2-R A Qv. 12–18 Bull E-M-049-O3-R A Nov. 12–18 Bull E-M-049-O3-R A Qu. 23–27 Bull E-M-049-O3-R<	47		Oct. 29–Nov. 6	Cow	E-F-044-O2-R	Α
Nov. 23-27 Cow E-F-044-O4-R A 47 Nov. 23-27 Bull E-M-047-O4-R A 47 Nov. 23-27 Bull E-M-047-O4-R A 0ct. 15-19 Bull E-M-048-O1-R A 0ct. 29-Nov. 6 Bull E-M-048-O2-R A 0ct. 29-Nov. 6 Bull E-M-048-O2-R A 0cv. 29-Nov. 6 Bull E-M-048-O3-R A Nov. 12-18 Bull E-M-048-O3-R A Nov. 23-27 Bull E-M-048-O3-R A Nov. 23-27 Bull E-M-048-O3-R A Qct. 29-Nov. 6 Bull E-M-049-O1-R A Qct. 29-Nov. 6 Bull E-M-049-O2-R A Qot. 29-Nov. 6 Bull E-M-049-O3-R A Qot. 29-Nov. 6 Bull E-M-049-O3-R A Qot. 29-Nov. 6 Bull E-M-049-O3-R A Qov. 23-27 Bull E-M-049-O3-R A Que P-O49-O3-R A	4/	111	Nov. 12–18	Cow	E-F-044-O3-R	А
47 Nov. 23-27 Bull E-M-047-O4-R A 48 Oct. 15-19 Bull E-M-048-O1-R A 0ct. 29-Nov. 6 Bull E-M-048-O2-R A 0ct. 29-Nov. 6 Bull E-M-048-O2-R A 0ct. 29-Nov. 6 Bull E-M-048-O2-R A 0cv. 29-Nov. 6 Bull E-M-048-O2-R A 0cv. 12-18 Bull E-M-048-O3-R A Nov. 23-27 Bull E-M-048-O3-R A Nov. 23-27 Bull E-M-048-O3-R A Qct. 15-19 Bull E-M-049-O1-R A Qct. 29-Nov. 6 Bull E-M-049-O2-R A Qct. 29-Nov. 6 Bull E-M-049-O3-R A Qov. 12-18 Bull E-M-049-O3-R A Qov. 23-27 Bull E-M-049-O3-R A Qov. 23-27 Bull E-M-049-O3-R A Qov. 23-27 Bull E-M-049-O4-R A Qov. 23-27 Bull E-M-049-O4-R			Nov. 23–27	Cow	E-F-044-O4-R	Α
48 0ct. 15-19 Bull E-M-048-O1-R A 0ct. 29-Not. 6 Bull E-M-048-O2-R A 0ct. 29-Not. 6 Gow E-F-048-O2-R A Nov. 12-18 Bull E-M-048-O3-R A Nov. 23-27 Bull E-M-048-O3-R A Nov. 23-27 Bull E-M-048-O3-R A Nov. 23-27 Bull E-M-048-O3-R A Oct. 15-19 Bull E-M-048-O3-R A Oct. 29-Nov. 6 Bull E-M-049-O1-R A Oct. 29-Nov. 6 Bull E-M-049-O3-R A Avor. 12-18 Bull E-M-049-O3-R A Nov. 23-27 Bull E-M-049-O3-R A Avor. 23-27 Bull E-M-049-O3-R A Avor. 23-27 Bull E-M-049-O4-R A Ag9 Cat. 29-Nov. 6 Cow E-F-049-O3-R A Ag9 Cat. 29-Nov. 6 Cow E-F-049-S3-R A Ag9 Nov. 12-18		47	4,45,47,47,47,47,47,47,47,47,47,47,47,47,47,	Bull	E-M-047-O4-R	Α
48 0ct. 29–Noc. 6 (cw) Bull (cw) E-M-048-O2-R (cw) A Nov. 12–18 Bull E-M-048-O3-R (cw) A Nov. 12–18 Bull E-M-048-O3-R (cw) A Nov. 23–27 Bull E-M-048-O3-R (cw) A Nov. 23–27 Bull E-M-048-O3-R (cw) A Nov. 23–27 Bull E-M-048-O3-R (cw) A Qct. 15–19 Bull E-M-049-O1-R (cw) A Qct. 29–Nov. 6 (ct. 29–Nov. 6 (cw) Bull E-M-049-O3-R (cw) A Anov. 12–18 Bull E-M-049-O3-R (cw) A Anov. 23–27 Bull E-M-049-O3-R (cw) A Anov. 23–27 Bull E-M-049-O3-R (cw) A Ag9 Lake Co. portion Act 29–Nov. 6 (cw) Cow E-F-049-S3-R (cw) A			******	Bull	E-M-048-O1-R	Α
48 0ct. 29–Nov. 6 Nov. 12–18 Cow E-F-048-O2-R A 48 Nov. 12–18 Bull E-M-048-O3-R A Nov. 23–27 Bull E-M-048-O3-R A Nov. 23–27 Bull E-M-048-O4-R A Oct. 15–19 Bull E-M-049-O1-R A Oct. 29–Nov. 6 Bull E-M-049-O2-R A Oct. 29–Nov. 6 Bull E-M-049-O3-R A Oct. 29–Nov. 6 Bull E-M-049-O3-R A Nov. 12–18 Bull E-M-049-O3-R A A Nov. 23–27 Bull E-M-049-O3-R A A Nov. 23–27 Bull E-M-049-O3-R A A Nov. 23–27 Bull E-M-049-O4-R A A Q Ct. 29–Nov. 6 Cow E-F-049-O4-R A A A Nov. 12–18 Cow E-F-049-S3-R A				Bull	E-M-048-O2-R	Α
48 48 Nov. 12–18 Bull E-M-048-O3-R A Cow E-F-048-O3-R A Nov. 23–27 Bull E-M-048-O3-R A Nov. 23–27 Bull E-M-048-O3-R A Cow E-F-048-O3-R A Nov. 23–27 Bull E-M-048-O4-R A Cow E-F-048-O4-R A Cow E-F-049-O1-R A Oct. 15–19 Bull E-M-049-O1-R A Oct. 29–Nov.6 Bull E-M-049-O2-R A Nov. 12–18 Bull E-M-049-O3-R A Nov. 23–27 Bull E-M-049-O3-R A Ag9 Oct. 29–Nov.6 Gow E-F-049-O3-R A Ag9 Oct. 29–Nov.6 Gow E-F-049-O3-R A Ag9 Oct. 29–Nov.6 Gow E-F-049-O3-R A Ag9 Nov. 12–18 Gow E-F-049-S3-R A				Cow		
Nov. 12-18 Cow E-F-048-CO3-R A Nov. 23-27 Bull E-M-048-CO4-R A Cow E-F-048-CO4-R A Cow E-F-049-CO4-R A Oct. 15-19 Bull E-M-049-O1-R A Oct. 29-Nov.6 Bull E-M-049-O2-R A A9 Nov. 12-18 Bull E-M-049-O3-R A Nov. 23-27 Bull E-M-049-O4-R A A9 Nov. 23-27 Bull E-M-049-O4-R A A9 Lake Co. Nov. 12-18 Cow E-F-049-S3-R A	48	48		Bull	E-M-048-O3-R	А
Nov. 23–27 Bull E-M-048-O4-R A Cow E-F-048-O4-R A Cow E-F-048-O4-R A Oct. 15–19 Bull E-M-049-O1-R A Oct. 29–Nov. 6 Bull E-M-049-O2-R A Mov. 12–18 Bull E-M-049-O3-R A Mov. 23–27 Bull E-M-049-O4-R A 49 Oct. 29–Nov. 6 Cow E-F-049-O4-R A 49 Lake Co. Nov. 12–18 Cow E-F-049-S3-R A			INOV. 12–18			
Nov. 23-27 Cow E-F-048-C04-R A 0ct. 15-19 Bull E-M-049-O1-R A 0ct. 29-Nov. 6 Bull E-M-049-O2-R A 49 Oct. 29-Nov. 6 Bull E-M-049-O2-R A 49 Nov. 12-18 Bull E-M-049-O3-R A 600 E-F-049-O3-R A A 100 Cow E-F-049-O3-R A 100 Cow E-F-049-O3-R A 100 Cow E-F-049-O3-R A 100 Cow E-F-049-O3-R A 100 Cow E-F-049-O4-R A 100 Cow E-F-049-O4-R A 100 Cow E-F-049-O4-R A 100 Cow E-F-049-S2-R A 100 Lake Co. Nov. 12-18 Cow E-F-049-S3-R A			N 22 57			
49 Oct. 15–19 Bull E-M-049-O1-R A 49 Oct. 29–Nov. 6 Bull E-M-049-O2-R A 49 Nov. 12–18 Bull E-M-049-O2-R A 49 Nov. 23–27 Bull E-M-049-O3-R A 49 Nov. 23–27 Bull E-M-049-O3-R A 49 Oct. 29–Nov. 6 Cow E-F-049-O3-R A 49 Oct. 29–Nov. 6 Cow E-F-049-O3-R A 49 Oct. 29–Nov. 6 Cow E-F-049-O3-R A 49 Nov. 12–18 Cow E-F-049-S3-R A			Nov. 23–27			
49 Oct. 29–Nov. 6 (ow) Bull Cow) E-M-049-O2-R (ow) A E-F-049-O2-R (ow) A E-M-049-O3-R (ow) A E-M-049-O3-R (o			0ct. 15–19			
49 Oct. 29–Nov. 6 Cow E-F-049-O2-R A 49 Nov. 12–18 Bull E-M-049-O3-R A 49 Nov. 23–27 Bull E-M-049-O3-R A 49 Nov. 23–27 Bull E-M-049-O3-R A 49 Oct. 29–Nov. 6 Cow E-F-049-O3-R A 49 Nov. 12–18 Cow E-F-049-O3-R A 49 Nov. 12–18 Cow E-F-049-S3-R A						
49 Nov. 12–18 Bull E-M-049-O3-R A 49 Nov. 12–18 Cow E-F-049-O3-R A Nov. 23–27 Bull E-M-049-O3-R A 49 Nov. 23–27 Cow E-F-049-O4-R A 49 Oct. 29–Nov. 6 Cow E-F-049-O3-R A 49 Nov. 12–18 Cow E-F-049-S3-R A			Oct. 29–Nov. 6			
Nov. 12–18 Cow E-F-049-O3-R A 49 Nov. 23–27 Bull E-M-049-O4-R A 49 Oct. 29–Nov. 6 Cow E-F-049-O3-R A 49 Oct. 29–Nov. 6 Cow E-F-049-O3-R A 49 Nov. 12–18 Cow E-F-049-S3-R A		49				
49 Nov. 23–27 Bull E-M-049-O4-R A 49 Oct. 29–Nov. 6 Cow E-F-049-O4-R A 49 Oct. 29–Nov. 6 Cow E-F-049-S2-R A Lake Co. portion Nov. 12–18 Cow E-F-049-S3-R A			Nov. 12–18			
Nov. 23–27 Cow E-F-049-O4-R A 49 Oct. 29–Nov. 6 Cow E-F-049-S2-R A Lake Co. portion Nov. 12–18 Cow E-F-049-S3-R A	40					
49 Oct. 29–Nov. 6 Cow E-F-049-S2-R A Lake Co. portion Nov. 12–18 Cow E-F-049-S3-R A	49		Nov. 23–27			
Lake Co. portion Nov. 12–18 Cow E-F-049-53-R A			0.1.20.1			
portion NOV. 12–18 COW E-F-049-53-K A		1	Uct. 29–Nov. 6	Cow	E-F-049-S2-R	A
			Nov. 12–18	Cow	E-F-049-S3-R	А
Nov 73-77 (ow EFE-040-54-P A		21 L		-		
100.23 21 COW L-1-049-34-N A		July	Nov. 23–27	Cow	E-F-049-S4-R	A

UNIT	VALID GMUs	DATES	SEX	HUNT CODE	LIS
		0ct. 15–19	Bull	E-M-050-O1-R	Α
		Oct. 29–Nov. 6	Bull	E-M-050-O2-R	Α
		0(1.27-1107.0	Cow	E-F-050-O2-R	В
	50	Nov. 12–18	Bull	E-M-050-O3-R	Α
		INOV. 12-18	Cow	E-F-050-O3-R	В
50			Bull	E-M-050-O4-R	Α
		Nov. 23–27	Cow	E-F-050-O4-R	В
	50 private land only	Sept. 1—Jan. 31 <i>Late</i>	Cow	E-F-050-P5-R	В
	50	Dec. 17–25 Late	Cow	E-F-050-L1-R	В
		0ct. 15–19	Bull	E-M-051-O1-R	А
		000.15-15	Cow	E-F-051-O1-R	Α
			Bull	E-M-051-O2-R	Α
	51	Oct. 29–Nov. 6	Cow	E-F-051-O2-R	Α
	51	Nov 12 10	Bull	E-M-051-O3-R	А
51		Nov. 12–18	Cow	E-F-051-O3-R	А
			Bull	E-M-051-O4-R	A
		Nov. 23–27	Cow	E-F-051-O4-R	A
	51 private land	Sept. 1—Jan. 31 <i>Late</i>	Cow	E-F-051-P5-R	В
	only	0 . 45 . 40		F 11 A/2 OZ -	
	41, 42, 52, 411, 421,	0ct. 15–19	Bull	E-M-041-O1-R	A
	521 41, 42, 52,	Nov. 23–27	Bull	E-M-041-O4-R	A
	411, 421	0ct. 15–19	Cow	E-F-041-O1-R	В
		Oct. 29–Nov. 6	Cow	E-F-052-O2-R	В
	52	Nov. 12–18	Cow	E-F-052-O3-R	В
52		Nov. 23–27	Cow	E-F-052-O4-R	В
	41, 42, 52, 411, 421, 521	0ct. 15–19	Either	E-E-041-P1-R	A
	private land only	Nov. 23–27	Either	E-E-041-P4-R	A
	52 private land only	Dec. 1—Jan. 31 <i>Late</i>	Cow	E-F-052-P5-R	В
		Oct 15 10	Bull	E-M-053-O1-R	Α
		0ct. 15–19	Cow	E-F-053-O1-R	Α
	52	Oct. 29–Nov. 6	Cow	E-F-053-O2-R	А
	53	Nov. 12–18	Cow	E-F-053-O3-R	Α
			Bull	E-M-053-O4-R	Α
		Nov. 23–27	Cow	E-F-053-O4-R	A
53	53, 63	0ct. 15–19	Either	E-E-053-P1-R	A
	private land				
	only 53, = 63	Nov. 23–27 Dec. 1–Jan. 31	Either	E-E-053-P4-R	A
	private land only	Late	Cow	E-F-053-P5-R	В
	=63 in Delta	co. only.	Dull	E M 054 04 2	
		0ct. 15–19	Bull	E-M-054-O1-R	A
			Cow	E-F-054-O1-R	A
	54	Oct. 29–Nov. 6	Cow	E-F-054-O2-R	A
		Nov. 12–18	Cow	E-F-054-O3-R	A
		Nov. 23–27	Bull	E-M-054-O4-R	A A
54	■54 private land only	Aug. 31– Nov. 18	Cow Cow	E-F-054-O4-R E-F-054-P5-R	A B
	=54 S of S Ca Gulch; W of C	stle Creek, CR 730, olo. 135; N of U.S.	50; E of G	unnison River,	
	Ameiope Cree	ek, CR 818, CR 727		:	٨
		0ct. 15–19	Bull	E-M-055-O1-R	A
		0 + 20 N	Cow	E-F-055-O1-R	A
55	55	Oct. 29–Nov. 6	Cow	E-F-055-O2-R	A
55	55		~		
55	55	Nov. 12–18	Cow Bull	E-F-055-O3-R E-M-055-O4-R	A A

2022 COLORADO BIG GAME HUNTING: ELK

UNIT	VALID GMUs	DATES	SEX	HUNT CODE	LIST
	GINOS	0ct. 15–19	Bull	E-M-056-O1-R	A
			Bull	E-M-056-O2-R	Α
		Oct. 29–Nov. 6	Cow	E-F-056-O2-R	Α
	56	Nov. 12–18	Bull	E-M-056-O3-R	Α
56		NOV. 12-18	Cow	E-F-056-O3-R	Α
		Nov. 23–27	Bull	E-M-056-O4-R	Α
		1000. 25-27	Cow	E-F-056-O4-R	Α
	56 private land only	Sept. 1—Jan. 31 <i>Late</i>	Cow	E-F-056-P5-R	В
		0ct. 15–19	Bull Cow	E-M-057-O1-R E-F-057-O1-R	A A
			Bull	E-M-057-O2-R	A
		Oct. 29–Nov. 6	Cow	E-F-057-O2-R	A
	57, 58		Bull	E-M-057-O3-R	A
57		Nov. 12–18	Cow	E-F-057-O3-R	A
			Bull	E-M-057-O4-R	Α
		Nov. 23–27	Cow	E-F-057-O4-R	A
	57, 58 private land only	Sept. 1—Jan. 31 <i>Late</i>	Cow	E-F-057-P5-R	В
58	see unit 57				
		0ct. 15–19	Bull	E-M-059-O1-R	A
		0.1.20.11	Cow	E-F-059-O1-R	A
	59, 581	Oct. 29–Nov. 6 Nov. 12–18	Cow	E-F-059-O2-R	A
59		NOV. 12-18	Cow Bull	E-F-059-O3-R	A
		Nov. 23–27	Cow	E-M-059-O4-R E-F-059-O4-R	A A
	59 private land only	Sept. 1— Jan. 31 Late	Cow	E-F-059-P5-R	B
[0ct. 15–19	Bull	E-M-060-O1-R	Α
		0((, 1)-19	Cow	E-F-060-O1-R	Α
	60	Oct. 29–Nov. 6	Cow	E-F-060-O2-R	Α
	00	Nov. 12–18	Cow	E-F-060-O3-R	Α
60		Nov. 23–27	Either	E-E-060-O4-R	Α
			Cow	E-F-060-O4-R	A
	60	0ct. 15–19	Either	E-E-060-P1-R	A
	private land	Nov. 23–27	Either	E-E-060-P4-R	A
	only	Sept. 1–Dec. 31 Late	Cow	E-F-060-P5-R	В
		0ct. 1–7* <i>Early</i>	Either	E-E-061-E1-R	A
	-	0ct. 15–19	Bull +	E-M-061-O1-R	A
			Cow	E-F-061-O1-R	A
	61	Oct. 29–Nov. 6	Bull +	E-M-061-O2-R	A
			Cow	E-F-061-O2-R	A
61	-	Nov. 12–18	Bull +	E-M-061-O3-R	A
			Cow	E-F-061-O3-R	A
		Nov. 23–27	Bull + Cow	E-M-061-O4-R E-F-061-O4-R	A A
	61 private land only	Dec. 15—Jan. 15 <i>Late</i>	Cow	E-F-061-P5-R	B
		0ct. 15–19	Bull	E-M-062-O1-R	Α
			Cow	E-F-062-O1-R	A
	62	Oct. 29–Nov. 6	Cow	E-F-062-O2-R	A
		Nov. 12–18	Cow	E-F-062-O3-R	A
		Nov. 23–27	Either	E-E-062-O4-R	A
62			Cow	E-F-062-O4-R	A
		Oct. 15–19	Either	E-E-062-P1-R	A
	62 privato land	Oct. 29–Nov. 6	Cow	E-F-062-P2-R	B
	private land only	Nov. 12–18	Cow	E-F-062-P3-R	B
	5111	Nov. 23–27	Either	E-E-062-P4-R	A
			Cow	E-F-062-P4-R	В

UNIT	VALID GMUs	DATES	SEX	HUNT CODE	LIST
		0 + 15 10	Bull	E-M-063-O1-R	А
		0ct. 15–19	Cow	E-F-063-O1-R	Α
		Oct. 29–Nov. 6	Cow	E-F-063-O2-R	Α
	63	Nov. 12–18	Cow	E-F-063-O3-R	A
		1101.12 10	Bull	E-M-063-O4-R	A
		Nov. 23–27	Cow	E-F-063-O4-R	A
	52 (2				
	53, 63	0ct. 15–19	Either	E-E-053-P1-R	Α
63	private land only	Nov. 23–27	Either	E-E-053-P4-R	Α
	53, =63 private land only	Dec. 1—Jan. 31 <i>Late</i>	Cow	E-F-053-P5-R	В
	•63 in Delta	co. onny.			
	63 private land only W of Hwy. 92	Aug. 15– Nov. 27	Cow	E-F-063-P5-R	В
		Oct 15 10	Either	E-E-064-O1-R	Α
		0ct. 15–19	Cow	E-F-064-O1-R	Α
		Oct. 29–Nov. 6	Cow	E-F-064-O2-R	А
	64, 65	Nov. 12–18	Cow	E-F-064-O3-R	A
			Either	E-E-064-O4-R	A
		Nov. 23–27	Cow	E-F-064-O4-R	A
64		0ct. 15–19	Either	E-E-064-P1-R	A
04	64, 65		Cow	E-F-064-P1-R	В
	private land	Oct. 29–Nov. 6	Cow	E-F-064-P2-R	В
	only	Nov. 12–18	Cow	E-F-064-P3-R	В
	0)	N 22, 27	Either	E-E-064-P4-R	Α
		Nov. 23–27	Cow	E-F-064-P4-R	В
	64 private land only	Dec. 1—31 Late	Cow	E-F-064-P5-R	В
65	see unit 64			÷	
		0ct. 15–19	Bull	E-M-066-O1-R	Α
		UCI. 13-19	Cow	E-F-066-O1-R	Α
			Bull	E-M-066-O2-R	Α
		Oct. 29–Nov. 6	Cow	E-F-066-O2-R	Α
66	66		Bull	E-M-066-O3-R	А
		Nov. 12–18	Cow	E-F-066-O3-R	A
			Bull	E-M-066-O4-R	
		Nov. 23–27			A
			Cow	E-F-066-O4-R	A
		0ct. 15–19	Bull	E-M-067-O1-R	A
	-		Cow	E-F-067-O1-R	Α
		Oct 20 Nov 6	Bull	E-M-067-O2-R	Α
0	(7	Oct. 29–Nov. 6	Cow	E-F-067-O2-R	Α
67	67		Bull	E-M-067-O3-R	A
		Nov. 12–18	Cow	E-F-067-O3-R	A
			Bull	E-M-067-O4-R	A
		Nov. 23–27			
		0 ct 15 10	Cow	E-F-067-O4-R	A
	68, 681	Oct. 15–19	Bull	E-M-068-O1-R	A
		Nov. 23–27	Bull	E-M-068-O4-R	A
		Oct. 29–Nov. 6	Cow	E-F-068-O2-R	A
68	68	Nov. 12–18	Cow	E-F-068-O3-R	A
		Nov. 23–27	Cow	E-F-068-O4-R	Α
	68 private land only	Sept. 1–Dec. 31 <i>Late</i>	Cow	E-F-068-P5-R	В
		0ct. 15–19	Bull	E-M-069-O1-R	Α
			Bull	E-M-069-O2-R	А
		Oct. 29–Nov. 6	Cow	E-F-069-O2-R	Α
	69, 84		Bull	E-M-069-O3-R	A
	22,01	Nov. 12–18	_		
69			Cow	E-F-069-O3-R	A
	-	Nov. 23–27	Bull	E-M-069-O4-R	A
			Cow	E-F-069-O4-R	A
	69, 84 private land only	Sept. 1—Jan. 31 <i>Late</i>	Cow	E-F-069-P5-R	В

UNIT	VALID	DATES	SEX	HUNT CODE	LIST
	GMUs	DAILS			
		0ct. 15–19	Bull	E-M-070-O1-R	A
		Oct. 29–Nov. 6	Cow Cow	E-F-070-O1-R E-F-070-O2-R	A A
	70	Nov. 12–18	Cow	E-F-070-O3-R	A
			Bull	E-M-070-O4-R	A
70		Nov. 23–27	Cow	E-F-070-O4-R	A
		0ct. 15–19	Either	E-E-070-P1-R	Α
		Oct. 29–Nov. 6	Cow	E-F-070-P2-R	В
	70	Nov. 12–18	Cow	E-F-070-P3-R	В
	private land only	Nov. 23–27	Either	E-E-070-P4-R	Α
	Ully		Cow	E-F-070-P4-R	В
		Dec. 1–15 Late	Cow	E-F-070-P5-R	В
	71, 72, 73,	0ct. 15–19	Bull	E-M-071-O1-R	A
	711	Nov. 23–27	Cow Bull	E-F-071-O1-R E-M-071-O4-R	A A
	-	Oct. 29–Nov. 6	Cow	E-F-071-O2-R	A
	71	Nov. 12–18	Cow	E-F-071-O2-R	A
71		Nov. 23–27	Cow	E-F-071-O4-R	A
	71, 72, 73,		Bull	E-M-071-P1-R	A
	71,72,73,711	0ct. 15–19	Cow	E-F-071-P1-R	В
	private land	Nov 22 27	Bull	E-M-071-P4-R	Α
	only	Nov. 23–27	Cow	E-F-071-P4-R	В
	71, 72, 73,	0ct. 15–19	Bull	E-M-071-O1-R	A
	711		Cow	E-F-071-O1-R	A
		Nov. 23–27	Bull	E-M-071-O4-R	A
	72	Oct. 29-Nov. 6	Cow	E-F-072-O2-R	A
		Nov. 12–18	Cow Cow	E-F-072-O3-R	A A
		Nov. 23–27	Bull	E-F-072-O4-R E-M-071-P1-R	A
72	71, 72, 73, 711	0ct. 15–19	Cow	E-W-071-P1-R E-F-071-P1-R	B
	private land		Bull	E-M-071-P4-R	A
	only	Nov. 23–27	Cow	E-F-071-P4-R	В
	72, = 711 private land only	Sept. 1—30 <i>Early</i>	Cow	E-F-072-P5-R	В
	-711 S and V	N of Dolores River,			
	71, 72, 73, 711	0ct. 15–19		E-M-071-O1-R	A
			Cow	E-F-071-O1-R	A
		Nov. 23–27	Bull	E-M-071-O4-R	A
	73	Oct. 29–Nov. 6 Nov. 12–18	Cow Cow	E-F-073-O2-R E-F-073-O3-R	A
73		Nov. 12–18 Nov. 23–27	Cow	E-F-073-O3-R	A
	71 72 72		Bull	E-M-071-P1-R	A
	71, 72, 73, 711	0ct. 15–19	Cow	E-F-071-P1-R	В
	private land	New 22, 27	Bull	E-M-071-P4-R	A
	only	Nov. 23–27	Cow	E-F-071-P4-R	В
		0ct. 15–19	Bull	E-M-074-O1-R	A
	74, 741		Cow	E-F-074-O1-R	A
		Nov. 23–27	Bull	E-M-074-O4-R	A
	74	Oct. 29–Nov. 6	Cow	E-F-074-O2-R	A
74	74	Nov. 12–18	Cow	E-F-074-O3-R	A
		Nov. 23–27	Cow	E-F-074-O4-R	A
	74, 741	0ct. 15–19	Bull Cow	E-M-074-P1-R E-F-074-P1-R	A B
	private land		Bull	E-M-074-P4-R	A
	only	Nov. 23–27	Cow	E-F-074-P4-R	В
	,		Bull	E-M-075-O1-R	A
			~	E-F-075-O1-R	А
		0ct. 15–19	Cow		
	75 751	Oct. 29–Nov. 6	Cow Cow	E-F-075-O2-R	A
	75, 751				
75	75, 751	Oct. 29–Nov. 6 Nov. 12–18	Cow Cow Bull	E-F-075-O2-R E-F-075-O3-R E-M-075-O4-R	A A A
75		Oct. 29–Nov. 6	Cow Cow	E-F-075-O2-R E-F-075-O3-R	A A
75	75, 751 75, 751 private land	Oct. 29–Nov. 6 Nov. 12–18 Nov. 23–27	Cow Cow Bull	E-F-075-O2-R E-F-075-O3-R E-M-075-O4-R	A A A

CPW.STATE.CO.US

ELK

NIT	VALID GMUs	DATES	SEX	HUNT CODE	LIST
		0ct. 1–7 Farly	Bull	E-M-076-E1-R	A
		<i>Early</i> Oct. 15–19	Bull	E-M-076-O1-R	A
_			Bull	E-M-076-O2-R	A
6	76	Oct. 29–Nov. 6	Cow	E-F-076-O2-R	А
		Nov. 12–18	Bull	E-M-076-O3-R	A
	-		Cow	E-F-076-O3-R	A
		Nov. 23–27	Cow	E-F-076-O4-R	A
		0ct. 15–19	Bull	E-M-077-O1-R	A
		Oct. 29–Nov. 6	Cow Cow	E-F-077-O1-R E-F-077-O2-R	A A
	77, 78, 771	Nov. 12–18	Cow	E-F-077-O3-R	A
			Bull	E-M-077-O4-R	A
		Nov. 23–27	Cow		A
		0+15 10	Bull	E-M-077-P1-R	А
	77, 78, 771 private land	0ct. 15–19	Cow	E-F-077-P1-R	В
	only	Nov. 23–27	Bull	E-M-077-P4-R	А
		1100.25-27	Cow	E-F-077-P4-R	В
}	see unit 77		D	E 14 650 5 1	÷
		0ct. 15–19	Bull	E-M-079-O1-R	A
			Cow	E-F-079-O1-R	A
	-70	Oct. 29–Nov. 6	Bull	E-M-079-O2-R	A
	■ 79		Cow		A
		Nov. 12–18	Bull Cow	E-M-079-O3-R E-F-079-O3-R	A A
		Nov. 23–27		E-F-079-O3-R	A
	•79 N and W	of Colo. 112.	COW	: 1 0/ 9-04-1	А
		Oct. 15–19	Bull	E-M-080-O1-R	А
	80, 81	Nov. 23–27		E-M-080-O4-R	
		Oct. 29–Nov. 6	Cow	E-F-080-O2-R	A
	80	Nov. 12–18	Cow	E-F-080-O3-R	A
		Nov. 12–18 Nov. 23–27	Cow	E-F-080-O4-R	A
	80 private land only	Sept. 1–Jan. 31 <i>Late</i>	Cow	E-F-080-P5-R	В
		0ct. 15–19	Bull	E-M-080-O1-R	А
	80, 81	Nov. 23–27	Bull	E-M-080-O4-R	A
		Oct. 29–Nov. 6	Cow		
	81	Nov. 12–18	Cow	E-F-081-O3-R	A
		Nov. 23–27	Cow	E-F-081-O4-R	A
	81 private land only	Sept. 1—Jan. 31 <i>Late</i>		E-F-081-P5-R	В
	,	0	Either	E-E-082-O1-R	А
		0ct. 15–19	Cow	E-F-082-O1-R	В
	_01	Oct. 29–Nov. 6	Cow	E-F-082-O2-R	В
	■ 82	Nov. 12–18	Cow	E-F-082-O3-R	В
		Nov. 23–27	Either	E-E-082-O4-R	Α
			Cow	E-F-082-O4-R	В
	=82 Public la				
		Oct. 15–19	Either	E-E-083-O1-R	A
	03	Oct. 29–Nov. 6	Either	E-E-083-O2-R	A
	83	Nov. 12–18	Either	E-E-083-O3-R	A
		Nov. 23–27	Either	E-E-083-O4-R	A
	sao unit 60		Cow	E-F-083-O4-R	A
	see unit 69	Oct 15_10	Either		٨
	85, = 140,	Oct. 15–19 Oct. 29–Nov. 6	Cow	E-E-085-O1-R E-F-085-O2-R	A B
	851 Except	Nov. 12–18	Cow	E-F-085-O2-R E-F-085-O3-R	B
	Bosque del		Either	E-E-085-O3-R	A
	Oso SWA	Nov. 23–27	Cow	E-F-085-O4-R	В
	=140 See pu John SWA on		trictions		
		0ct. 15–19	Either	E-E-085-P1-R	А
		Oct. 15–Nov. 30	Cow	E-F-085-P5-R	В
		Late	2011	005 I 5 II	
	only 85, 140, 851	Dec. 1–31 <i>Late</i>	Cow	E-F-085-P6-R	В
	Except Bosque del	Dec. 15—31 <i>Late</i>	Cow	E-F-085-L1-R	В

UNIT	VALID GMUs	DATES	SEX	HUNT CODE	LIST
	GINOS	0ct. 15–19	Either	E-E-086-O1-R	A
		Oct. 29–Nov. 6	Cow	E-F-086-O2-R	В
	86, 691, 861	Nov. 12–18	Cow	E-F-086-O3-R	В
			Either	E-E-086-O4-R	Α
86		Nov. 23–27	Cow	E-F-086-O4-R	В
	86, 691, 861	0ct. 15–19	Either	E-E-086-P1-R	Α
	private land only	Sept. 1—Jan. 31 <i>Late</i>	Cow	E-F-086-P5-R	В
		0ct. 15–19	Bull	E-M-104-O1-R	Α
		Oct. 29–Nov. 6	Bull	E-M-104-O2-R	Α
	104	Nov. 12–18	Bull	E-M-104-O3-R	Α
104 Plains		Nov. 23–27	Bull	E-M-104-O4-R	A
	■104 private land only	Sept. 1—Jan. 31 <i>Late</i>	Cow	E-F-104-P5-R	В
		vner permission is	advisable	before applying.	
	Most land is p				
120	1 28	Sept. 1–Jan. 31	Cow	E-F-128-L1-R	С
128	-170 / andou	Late	advicable	hoforo annluina	
Plains	Most land is p	vner permission is private.	uuvisüüle	vervre apprynig.	
	11, 12, 13,				
	23, 24, 25, 26, 33, 34, 131, 211, 231	0ct. 15–19	Bull	E-M-011-O1-R	A
	11, 12, 13, 23, 24, 33, 131, 211, 231	0ct. 15–19	Cow	E-F-011-O1-R	В
		Oct. 29–Nov. 6	Cow	E-F-131-O2-R	В
	131	Nov. 12–18	Cow	E-F-131-O3-R	В
			Bull	E-M-131-O4-R	A
131		Nov. 23–27	Cow	E-F-131-O4-R	В
	11, 12, 13, 23, 24, 25, 26, 33, 34, 131, 211, 231 private land only	0ct. 15-19	Either	E-E-011-P1-R	A
		Oct. 29–Nov. 6	Cow	E-F-131-P2-R	В
	131	Nov. 12–18	Cow	E-F-131-P3-R	В
	private land	Nov. 23–27	Cow	E-F-131-P4-R	В
	only	Nov. 28–Jan. 31 <i>Late</i>	Cow	E-F-131-P5-R	В
133	133, 134, 141, 142	Nov. 23–27	Bull	E-M-133-O4-R	A
Plains	133, 134, 141	Oct. 15–Jan. 31 <i>Late</i>	Cow	E-F-133-L1-R	В
134	133, 134, 141, 142	Nov. 23–27	Bull	E-M-133-O4-R	A
Plains	133, 134, 141	Oct. 15—Jan. 31 <i>Late</i>	Cow	E-F-133-L1-R	В
		0ct. 15–19	Either	E-E-085-O1-R	Α
	85, =140,				
	85, = 140, 851	Oct. 29–Nov. 6	Cow	E-F-085-O2-R	B
	851 Except		Cow Cow	E-F-085-O2-R E-F-085-O3-R	
	851 Except Bosque del	Oct. 29–Nov. 6 Nov. 12–18			В
	851 Except Bosque del Oso SWA	Oct. 29–Nov. 6 Nov. 12–18 Nov. 23–27	Cow Either Cow	E-F-085-O3-R E-E-085-O4-R E-F-085-O4-R	B B
	851 Except Bosque del Oso SWA	Oct. 29–Nov. 6 Nov. 12–18 Nov. 23–27 blic land access res	Cow Either Cow strictions	E-F-085-O3-R E-E-085-O4-R E-F-085-O4-R	B B A
140	851 Except Bosque del Oso SWA •140 See put John SWA on	Oct. 29–Nov. 6 Nov. 12–18 Nov. 23–27 <i>blic land access respage 68.</i> Oct. 15–19	Cow Either Cow	E-F-085-O3-R E-E-085-O4-R E-F-085-O4-R	B B A
140	851 Except Bosque del Oso SWA •140 See pui John SWA on 85, 140, 851 private land	Oct. 29–Nov. 6 Nov. 12–18 Nov. 23–27 blic land access res page 68.	Cow Either Cow strictions	E-F-085-O3-R E-E-085-O4-R E-F-085-O4-R for James M.	B A B
140	851 Except Bosque del Oso SWA •140 See pui John SWA on 85, 140, 851	Oct. 29–Nov. 6 Nov. 12–18 Nov. 23–27 blic land access respage 68. Oct. 15–19 Oct. 15–Nov. 30 Late Dec. 1–31	Cow Either Cow strictions Either Cow	E-F-085-O3-R E-E-085-O4-R E-F-085-O4-R for James M. E-E-085-P1-R	B A B
140	851 Except Bosque del Oso SWA •140 See pui John SWA on 85, 140, 851 private land	Oct. 29–Nov. 6 Nov. 12–18 Nov. 23–27 blic land access res page 68. Oct. 15–19 Oct. 15–Nov. 30 Late	Cow Either Cow strictions Either Cow	E-F-085-O3-R E-E-085-O4-R E-F-085-O4-R for James M. E-E-085-P1-R E-F-085-P5-R	B A B A B
140	851 Except Bosque del Oso SWA •140 See pur John SWA on 85, 140, 851 private land only 85, 140, 851 Except Bosque del	Oct. 29–Nov. 6 Nov. 12–18 Nov. 23–27 blic land access res page 68. Oct. 15–19 Oct. 15–Nov. 30 Late Dec. 1–31 Late Dec. 15–31	Cow Either Cow strictions Either Cow	E-F-085-O3-R E-E-085-O4-R E-F-085-O4-R for James M. E-E-085-P1-R E-F-085-P5-R E-F-085-P6-R	B A B A B B

					_
UNIT	VALID GMUs	DATES	SEX	HUNT CODE	LIST
142	133, 134, 141, 142	Nov. 23–27	Bull	E-M-133-O4-R	A
Plains	142	Oct. 15—Jan. 31 <i>Late</i>	Cow	E-F-142-L1-R	В
	6, 16, 17,	0ct. 15–19	Either	E-E-006-O1-R	Α
	161, 171	Oct. 29–Nov. 6	Cow Cow	E-F-006-O1-R E-F-006-O2-R	B B
		Nov. 12–18	Cow	E-F-161-O3-R	B
161	161	Nov. 23–27	Either	E-E-161-O4-R	Α
	(1(17		Cow Either	E-F-161-O4-R E-E-006-P1-R	B A
	6, 16, 17, 161, 171 private land only	Oct. 15—19 Aug. 15— <mark>NEW</mark> Jan. 31 <i>Early</i>	Cow	E-F-006-P5-R	B
	6, 16, 17,	0ct. 15–19	Either	E-E-006-O1-R	Α
	161, 171		Cow	E-F-006-O1-R	В
		Oct. 29–Nov. 6 Nov. 12–18	Cow Cow	E-F-006-O2-R E-F-017-O3-R	B B
171	17, 171	Nov. 23–27	Cow	E-F-017-O4-R	B
	171	Nov. 23–27	Either	E-E-171-O4-R	A
	6, 16, 17, 161, 171	Oct. 15—19 Aug. 15—	Either	E-E-006-P1-R	A
	private land only	NEW Jan. 31 Early	Cow	E-F-006-P5-R	В
	18, 181	0ct. 15–19	Either	E-E-018-O1-R	A
		Nov. 23–27	Cow Either	E-F-018-O1-R E-E-018-O4-R	B A
		Oct. 29–27	Cow	E-F-181-O2-R	В
	181	Nov. 12–18	Cow	E-F-181-O3-R	В
		Nov. 23–27	Cow	E-F-181-O4-R	В
181	18, 181 private land	0ct. 15–19	Either	E-E-018-P1-R	A
	only	Nov. 23–27	Either	E-E-018-P4-R	A
	181 private land only	Sept. 1–Jan. 31 <i>Late</i>	Cow	E-F-181-P5-R	В
	181	Dec. 3–11 <i>Late</i>	Cow	E-F-181-L1-R	В
		Oct. 15–19	Bull	E-M-191-O1-R	A
		Oct. 29–Nov. 6	Bull	E-M-191-O2-R	A
	101		Cow	E-F-191-O2-R	A
	191	Nov. 12–18	Bull Cow	E-M-191-O3-R E-F-191-O3-R	A A
191		Nov 22 27	Bull	E-M-191-O4-R	A
		Nov. 23–27	Cow	E-F-191-O4-R	А
	191 private land only	Sept. 1–Jan. 31 <i>Late</i>	Cow	E-F-191-P5-R	В
	191	Dec. 3—14 * <i>Late</i>	Cow	E-F-191-L1-R	A
		Oct. 1–11 <i>Early</i>	Either +		A
	201	Oct. 15–19 Oct. 29–Nov. 6	Cow	E-F-201-O1-R	B
201		Oct. 29–Nov. 6 Nov. 12–18	Cow Cow	E-F-201-O2-R E-F-201-O3-R	B B
		Nov. 23–27	Cow	E-F-201-O4-R	B
	2, 201	Dec. 1—31 <i>Late</i>	Cow	E-F-002-L1-R	В

	VALID						
UNIT	GMUs	DATES	SEX	HUNT CODE	LIST		
	11, 12, 13, 23, 24, 25, 26, 33, 34, 131, 211, 231	0ct. 15-19	Bull	E-M-011-O1-R	A		
	11, 12, 13, 23, 24, 33, 131, 211, 231	0ct. 15–19	Cow	E-F-011-O1-R	В		
		Oct. 29–Nov. 6	Cow	E-F-011-O2-R	В		
	11, 211	Nov. 12–18	Cow	E-F-011-O3-R	В		
		Nov. 23–27	Bull	E-M-011-O4-R	Α		
211	11, 12, 13, 23, 24, 211	Nov. 23–27	Cow	E-F-011-O4-R	В		
	11, 12, 13, 23, 24, 25, 26, 33, 34, 131, 211, 231 private land only	0ct. 15–19	Either	E-E-011-P1-R	A		
	11, 12, 13, 23, 24, 211 private land only	Oct. 1–Nov. 30 <i>Late</i>	Cow	E-F-011-P5-R	В		
	211	Dec. 1–31 <i>Late</i>	Cow	E-F-211-L1-R	В		
	3, 4, 5, 214, 301, 441	0ct. 15–19	Cow	E-F-003-O1-R	В		
		0ct. 15–19	Bull	E-M-214-O1-R	Α		
	-	Oct. 29–Nov. 6	Cow	E-F-214-O2-R	A		
	2 14	Nov. 12–18	Cow	E-F-214-O3-R	A		
		Nov. 23–27	Bull	E-M-214-O4-R	A		
	2441			E-F-214-O4-R	A		
214	•214 Landowner permission is advisable before applying. Most land is private.						
	3, 4, 5, 214, 301, 441 private land only	0ct. 15–19	Either	E-E-003-P1-R	A		
	14, 214 private land only	Dec. 1—31 <i>Late</i>	Cow	E-F-014-P5-R	В		
	11, 12, 13, 23, 24, 25, 26, 33, 34, 131, 211, 231	Oct. 15–19	Bull	E-M-011-O1-R	A		
	11, 12, 13, 23, 24, 33, 131, 211, 231	0ct. 15–19	Cow	E-F-011-O1-R	В		
		Oct. 29–Nov. 6	Cow	E-F-231-O2-R	В		
	231	Nov. 12–18	Cow	E-F-231-O3-R	B		
	-	Nov. 23–27	Bull	E-M-231-O4-R	A		
231	11, 12, 13,		Cow	E-F-231-O4-R	В		
	23, 24, 25, 26, 33, 34, 131, 211, 231 private land only	0ct. 15–19	Either	E-E-011-P1-R	A		
	23, 24, 25, 26, 33, 34, 131, 211, 231 private land	Aug. 15– Jan. 15 Late	Cow	E-F-025-P5-R	В		
	23, 24, 25, 26, 33, 34, 131, 211, 231 private land only 25, 26, 231 private land	Aug. 15— Jan. 15					

	VALID	DATEC	CEV		LICT
UNIT	GMUs	DATES	SEX	HUNT CODE	LIST
	3, 4, 5, 301, 441	0ct. 15–19	Either	E-E-003-O1-R	A
	3, 4, 5, 214, 301, 441	0ct. 15–19	Cow	E-F-003-O1-R	В
	3, 301	Oct. 29–Nov. 6 Nov. 12–18	Cow Cow	E-F-003-O2-R E-F-003-O3-R	B B
	3, 4, 5, 301,	Nov. 23–27	Either	E-E-003-O4-R	A
301	441	Nov. 23–27	Cow	E-F-003-O4-R	В
	3, 4, 5, 214, 301, 441 private land only	0ct. 15–19	Either	E-E-003-P1-R	A
	3, 4, 5, 301, 441 private land only	Oct. 29–Dec. 31 <i>Late</i>	Cow	E-F-003-P5-R	В
	3, 301	Dec. 1–31 Late	Cow	E-F-003-L1-R	В
	35, 36, 361	0ct. 15–19	Either	E-E-035-O1-R	Α
	55, 50, 501		Cow	E-F-035-O1-R	A
	36, 361	Oct. 29-Nov. 6	Cow Cow	E-F-036-O2-R E-F-036-O3-R	A A
		Nov. 12–18	Either	E-E-036-O4-R	A
		Nov. 23–27	Cow	E-F-036-O4-R	A
361	35, 36, 361 private land only	0ct. 15–19	Either	E-E-035-P1-R	A
	36, 361 private land only	Aug. 15— Jan. 15 <i>Late</i>	Cow	E-F-036-P5-R	В
	361	Dec. 3–11 <i>Late</i>	Cow	E-F-361-L1-R	A
		0ct. 15–19	Either	E-E-371-O1-R	A
		Oct. 29–Nov. 6	Cow Cow	E-F-371-O1-R E-F-371-O2-R	B B
	371	Nov. 12–18	Cow	E-F-371-O2-R	B
			Either	E-E-371-O4-R	A
371		Nov. 23–27	Cow	E-F-371-O4-R	В
	371	Oct. 15–19	Either	E-E-371-P1-R	A
	private land only	Nov. 23–27 Sept. 1–Jan. 31 <i>Late</i>	Either Cow	E-E-371-P4-R E-F-371-P5-R	A B
	371	Dec. 3–11 Late	Cow	E-F-371-L1-R	В
		0ct. 15–19	Bull	E-M-391-O1-R	Α
	- 391	Oct. 29–Nov. 6	Bull	E-M-391-O2-R	Α
		Nov. 12–18	Bull	E-M-391-O3-R	A
391	■39, ■391 private land only	Nov. 23—27 Sept. 1—Jan. 31 <i>Late</i>	Bull Cow	E-M-391-O4-R E-F-391-P5-R	A C
	=39, 391 Pri	vate land only in Jo Ind only in 391. La ore applying.			

TIPS FOR SAFELY HANDLING GAME MEAT

Most of the time, properly handled and prepared game meat poses no greater risk than domestic meat of causing or carrying disease that could make humans sick. Hunters are encouraged to contact their local public health department or CPW office for information on wildlife diseases where they plan to hunt. Public health officials recommend the following precautions when handling and preparing game meat:

- Do not handle animals that are obviously sick or found dead. Report sick or dead animals you find to a CPW office near you.
- 2. Keep game cool, clean and dry.
- 3. Do not eat, drink or smoke while dressing game.

- VALID GMUs UNIT DATES HUNT CODE LIST SEX 41, 42, 52, 0ct. 15-19 Bull E-M-041-O1-R Α 411, 421, Nov. 23-27 Bull E-M-041-O4-R А 521 41, 42, 52, 0ct. 15-19 Cow E-F-041-O1-R В 411, 421 Oct. 29-Nov. 6 В Cow E-F-411-O2-R 411 Nov. 12-18 E-F-411-O3-R В Cow Nov. 23-27 E-F-411-O4-R В Cow 411 41, 42, 52, E-E-041-P1-R 0ct. 15-19 Fither А 411, 421, 521 private land Nov. 23–27 Either E-E-041-P4-R А only 411 Dec. 1–Jan. 31 private land Cow E-F-411-P5-R В Late only 41, 42, 52, E-M-041-O1-R 0ct. 15-19 Bull A 411, 421, Nov. 23-27 E-M-041-O4-R Bull А 521 41, 42, 52, E-F-041-O1-R Oct. 15-19 Cow В 411, 421 E-F-421-O2-R Oct. 29-Nov. 6 В Cow E-F-421-O3-R 421 Nov. 12-18 Cow В 421 Nov. 23–27 Cow E-F-421-O4-R В 41, 42, 52, Oct. 15-19 Either E-E-041-P1-R А 411, 421, 521 private land Nov. 23-27 E-E-041-P4-R Either А onlv 421 Sept. 2–Jan. 1 private land Cow E-F-421-P5-R В l ate only 3, 4, 5, 301, 0ct. 15-19 Either E-E-003-O1-R A 441 3, 4, 5, 214, 0ct. 15-19 Cow E-F-003-O1-R В 301, 441 3, 4, 5, 301, Nov. 23–27 Cow E-F-003-O4-R В 441 Oct. 29-Nov. 6 Cow E-F-004-O2-R В 4, 441 E-F-004-O3-R Nov. 12–18 В Cow 441 Nov. 23-27 E-E-004-O4-R А Either 3, 4, 5, 214, 301, 441 Oct. 15-19 Either E-E-003-P1-R А private land only 3, 4, 5, 301, 441 Oct. 29-Dec. 31 E-F-003-P5-R В Cow private land Late only Bull E-M-044-O1-R А 0ct. 15-19 Cow E-F-044-O1-R А 44, 45, 47, Oct. 29-Nov. 6 Cow E-F-044-O2-R А 444 444 Nov. 12-18 Cow E-F-044-O3-R А E-F-044-O4-R Nov. 23-27 Cow A 444 Bull E-M-444-O4-R Nov. 23-27 A
- 4. Use disposable gloves when cleaning game.
- Wash your hands with soap and water or use alcohol wipes after dressing game.
- Clean all tools and surfaces immediately after use. Use hot soapy water, then disinfect with a 10 percent chlorine bleach solution.
- 7. Cook game meat to an internal temperature of at least 165° F to kill disease organisms and parasites. Juices from adequately cooked game meat should be clear.
- 8. Do not eat any raw portions of wild game.
- 9. Do not feed raw wild game to domestic pets.

ELK

UNIT	VALID GMUs	DATES	SEX	HUNT CODE	LIST			
	Ginos	0 -+ 15 10	Bull	E-M-461-O1-R	А			
		0ct. 15–19	Cow	E-F-461-O1-R	Α			
			Bull	E-M-461-O2-R	Α			
		Oct. 29–Nov. 6	Cow	E-F-461-O2-R	А			
	• 461		Bull	E-M-461-O3-R	A			
		Nov. 12–18	Cow	E-F-461-O3-R	A			
461			Bull	E-M-461-O4-R	A			
		Nov. 23–27	Cow	E-F-461-O4-R	A			
	•461 Landowner permission is advisable before applying. Most land is private.							
	, 461 private land only	Sept. 1–Jan. 31 <i>Late</i>	Cow	E-F-461-P5-R	с			
	• 43, 471	0ct. 15–19	Either	E-E-043-O1-R	Α			
	■43, 47 I	UCL. 13-19	Cow	E-F-043-O1-R	В			
		Oct. 29-Nov. 6	Cow	E-F-471-O2-R	В			
		Nov. 12–18	Cow	E-F-471-O3-R	В			
	471		Either	E-E-471-O4-R	A			
		Nov. 23–27	Cow	E-F-471-O4-R	В			
471	43, 471 private land only	0ct. 15–19	Either		A			
	471 private land only	Aug. 15— Jan. 15 <i>Late</i>	Cow	E-F-471-P5-R	В			
	areas in the N	•43 Advance reservation camping permit required for some areas in the Maroon Bells-Snowmass Wilderness. More information: fs.usda.gov/whiteriver						
		0ct. 15–19	Bull	E-M-481-O1-R	Α			
		Oct. 29–Nov. 6	Bull	E-M-481-O2-R	Α			
		000.27 100.0	Cow	E-F-481-O2-R	Α			
	481	Nov. 12–18	Bull	E-M-481-O3-R	А			
101		1100.12-10	Cow	E-F-481-O3-R	Α			
481								
			Bull	E-M-481-O4-R	Α			
		Nov. 23–27		÷	A A			
	481 private land only	Nov. 23–27 Sept. 1–Jan. 31 <i>Late</i>	Bull Cow Cow	E-M-481-O4-R E-F-481-O4-R E-F-481-P5-R				
		Sept. 1–Jan. 31 <i>Late</i>	Cow Cow	E-F-481-O4-R E-F-481-P5-R	A B			
	private land	Sept. 1—Jan. 31	Cow Cow Bull	E-F-481-O4-R E-F-481-P5-R E-M-500-O1-R	A B A			
	private land	Sept. 1–Jan. 31 <i>Late</i>	Cow Cow Bull Bull	E-F-481-O4-R E-F-481-P5-R E-M-500-O1-R E-M-500-O2-R	A B A A			
	private land only	Sept. 1–Jan. 31 <i>Late</i> Oct. 15–19	Cow Cow Bull Bull Cow	E-F-481-O4-R E-F-481-P5-R E-M-500-O1-R E-M-500-O2-R E-F-500-O2-R	A B A A B			
	private land	Sept. 1–Jan. 31 <i>Late</i> Oct. 15–19	Cow Cow Bull Bull Cow Bull	E-F-481-O4-R E-F-481-P5-R E-M-500-O1-R E-M-500-O2-R E-F-500-O2-R E-M-500-O3-R	A B A A B A			
	private land only	Sept. 1–Jan. 31 Late Oct. 15–19 Oct. 29–Nov. 6	Cow Cow Bull Bull Cow Bull Cow	E-F-481-O4-R E-F-481-P5-R E-M-500-O1-R E-M-500-O2-R E-F-500-O2-R E-M-500-O3-R E-F-500-O3-R	A B A A B A B			
500	private land only	Sept. 1–Jan. 31 Late Oct. 15–19 Oct. 29–Nov. 6	Cow Cow Bull Bull Cow Bull Cow Bull	E-F-481-O4-R E-F-481-P5-R E-M-500-O1-R E-M-500-O2-R E-F-500-O2-R E-M-500-O3-R E-F-500-O3-R E-M-500-O4-R	A B A A B A B A			
500	private land only =500 500 private land	Sept. 1–Jan. 31 Late Oct. 15–19 Oct. 29–Nov. 6 Nov. 12–18	Cow Cow Bull Bull Cow Bull Cow	E-F-481-O4-R E-F-481-P5-R E-M-500-O1-R E-M-500-O2-R E-F-500-O2-R E-M-500-O3-R E-F-500-O3-R	A B A A B A B			
500	<i>private land</i> <i>only</i> =500 500	Sept. 1–Jan. 31 Late Oct. 15–19 Oct. 29–Nov. 6 Nov. 12–18 Nov. 23–27 Sept. 1–Jan. 31	Cow Cow Bull Bull Cow Bull Cow	E-F-481-O4-R E-F-481-P5-R E-M-500-O1-R E-M-500-O2-R E-F-500-O2-R E-F-500-O3-R E-F-500-O3-R E-F-500-O4-R E-F-500-O4-R	A B A A B A B A B			
500	private land only =500 500 private land only =500	Sept. 1–Jan. 31 Late Oct. 15–19 Oct. 29–Nov. 6 Nov. 12–18 Nov. 23–27 Sept. 1–Jan. 31 Late Dec. 17–25	Cow Cow Bull Cow Bull Cow Bull Cow Cow	E-F-481-O4-R E-F-481-P5-R E-M-500-O1-R E-M-500-O2-R E-F-500-O2-R E-F-500-O3-R E-F-500-O3-R E-F-500-O4-R E-F-500-P5-R E-F-500-L1-R	A B A A B A B A B B B			
500	private land only =500 500 private land only =500	Sept. 1–Jan. 31 Late Oct. 15–19 Oct. 29–Nov. 6 Nov. 12–18 Nov. 23–27 Sept. 1–Jan. 31 Late Dec. 17–25 Late	Cow Cow Bull Cow Bull Cow Bull Cow Cow	E-F-481-O4-R E-F-481-P5-R E-M-500-O1-R E-M-500-O2-R E-F-500-O2-R E-F-500-O3-R E-F-500-O3-R E-F-500-O4-R E-F-500-P5-R E-F-500-L1-R	A B A A B A B A B B B			
500	private land only =500 500 private land only =500	Sept. 1–Jan. 31 Late Oct. 15–19 Oct. 29–Nov. 6 Nov. 12–18 Nov. 23–27 Sept. 1–Jan. 31 Late Dec. 17–25 Late Oct. 15–19	Cow Cow Bull Cow Bull Cow Bull Cow Cow Cow	E-F-481-O4-R E-F-481-P5-R E-M-500-O1-R E-M-500-O2-R E-F-500-O2-R E-F-500-O3-R E-F-500-O3-R E-F-500-O4-R E-F-500-O4-R E-F-500-P5-R E-F-500-L1-R s ^r page 68.	A B A A B A B B B B			
500	private land only =500 500 private land only =500	Sept. 1–Jan. 31 Late Oct. 15–19 Oct. 29–Nov. 6 Nov. 12–18 Nov. 23–27 Sept. 1–Jan. 31 Late Dec. 17–25 Late Ind Closures & Use Fi	Cow Bull Bull Cow Bull Cow Bull Cow Cow Cow Eestriction Bull Bull	E-F-481-O4-R E-F-481-P5-R E-M-500-O1-R E-M-500-O2-R E-F-500-O2-R E-F-500-O3-R E-F-500-O3-R E-F-500-O4-R E-F-500-O4-R E-F-500-P5-R E-F-500-L1-R s," page 68. E-M-501-O1-R	A B A A B A B B B B A			
500	private land only =500 500 private land only =500	Sept. 1–Jan. 31 Late Oct. 15–19 Oct. 29–Nov. 6 Nov. 12–18 Nov. 23–27 Sept. 1–Jan. 31 Late Dec. 17–25 Late Oct. 15–19 Oct. 15–19 Oct. 29–Nov. 6	Cow Bull Bull Cow Bull Cow Bull Cow Cow Cow Eestriction Bull Bull Cow	E-F-481-O4-R E-F-481-P5-R E-M-500-O1-R E-M-500-O2-R E-F-500-O3-R E-F-500-O3-R E-F-500-O3-R E-F-500-O4-R E-F-500-O4-R E-F-500-P5-R E-F-500-L1-R S ⁷ page 68. E-M-501-O1-R E-M-501-O2-R E-F-501-O2-R	A B A A B A B B B B B B A A A B			
500	private land only =500 500 private land only =500 =500 See "La	Sept. 1–Jan. 31 Late Oct. 15–19 Oct. 29–Nov. 6 Nov. 12–18 Nov. 23–27 Sept. 1–Jan. 31 Late Dec. 17–25 Late Oct. 15–19 Oct. 29–Nov. 6 Nov. 12–18	Cow Bull Bull Cow Bull Cow Bull Cow Cow Cow Extriction Bull Bull Cow Bull	E-F-481-O4-R E-F-481-P5-R E-M-500-O1-R E-M-500-O2-R E-F-500-O3-R E-F-500-O3-R E-F-500-O3-R E-F-500-O4-R E-F-500-O4-R E-F-500-P5-R E-F-500-L1-R E-F-500-L1-R E-M-501-O1-R E-M-501-O2-R E-F-501-O2-R E-F-501-O3-R	A B A A B A B B B B B B A A A A B A			
500	private land only =500 500 private land only =500 =500 See "La	Sept. 1–Jan. 31 Late Oct. 15–19 Oct. 29–Nov. 6 Nov. 12–18 Nov. 23–27 Sept. 1–Jan. 31 Late Dec. 17–25 Late Oct. 15–19 Oct. 15–19 Oct. 29–Nov. 6	Cow Bull Bull Cow Bull Cow Bull Cow Cow Bull Bull Cow Bull Cow	E-F-481-O4-R E-F-481-P5-R E-M-500-O1-R E-M-500-O2-R E-F-500-O2-R E-F-500-O3-R E-F-500-O3-R E-F-500-O4-R E-F-500-O4-R E-F-500-P5-R E-F-500-P5-R E-F-500-L1-R E-M-501-O1-R E-M-501-O2-R E-F-501-O3-R E-F-501-O3-R	A B A A B A B B B B B A A A B B A A B B			
	private land only =500 500 private land only =500 =500 See "La	Sept. 1–Jan. 31 Late Oct. 15–19 Oct. 29–Nov. 6 Nov. 12–18 Nov. 23–27 Sept. 1–Jan. 31 Late Dec. 17–25 Late Oct. 15–19 Oct. 29–Nov. 6 Nov. 12–18	Cow Bull Bull Cow Bull Cow Bull Cow Cow Cow Bull Bull Cow Bull Cow Bull	E-F-481-O4-R E-F-481-P5-R E-M-500-O1-R E-M-500-O2-R E-F-500-O2-R E-F-500-O3-R E-F-500-O3-R E-F-500-O4-R E-F-500-O4-R E-F-500-P5-R E-F-500-P5-R E-F-500-L1-R E-M-501-O1-R E-M-501-O2-R E-F-501-O3-R E-F-501-O3-R E-F-501-O3-R E-F-501-O3-R	A B A A B A B B B B B B A A A B A A A B A A			
	private land only =500 private land only =500 =500 =500 =500 =500 =500 =500 =500	Sept. 1–Jan. 31 Late Oct. 15–19 Oct. 29–Nov. 6 Nov. 12–18 Nov. 23–27 Sept. 1–Jan. 31 Late Dec. 17–25 Late Oct. 15–19 Oct. 29–Nov. 6 Nov. 12–18	Cow Bull Bull Cow Bull Cow Bull Cow Cow Bull Bull Cow Bull Cow	E-F-481-O4-R E-F-481-P5-R E-M-500-O1-R E-M-500-O2-R E-F-500-O2-R E-F-500-O3-R E-F-500-O3-R E-F-500-O4-R E-F-500-O4-R E-F-500-P5-R E-F-500-P5-R E-F-500-L1-R E-M-501-O1-R E-M-501-O2-R E-F-501-O3-R E-F-501-O3-R	A B A A B A B B B B B B A A A B B A A B B			
500	private land only =500 500 private land only =500 =500 See "La	Sept. 1–Jan. 31 Late Oct. 15–19 Oct. 29–Nov. 6 Nov. 12–18 Nov. 23–27 Sept. 1–Jan. 31 Late Dec. 17–25 Late Oct. 15–19 Oct. 29–Nov. 6 Nov. 12–18	Cow Bull Bull Cow Bull Cow Bull Cow Cow Cow Bull Bull Cow Bull Cow Bull	E-F-481-O4-R E-F-481-P5-R E-M-500-O1-R E-M-500-O2-R E-F-500-O2-R E-F-500-O3-R E-F-500-O3-R E-F-500-O4-R E-F-500-O4-R E-F-500-P5-R E-F-500-P5-R E-F-500-L1-R E-M-501-O1-R E-M-501-O2-R E-F-501-O3-R E-F-501-O3-R E-F-501-O3-R E-F-501-O3-R	A B A A B A B B B B B B A A A B A A A A			

UNIT	VALID GMUs	DATES	SEX	HUNT CODE	LIST
	dinos		Bull	E-M-511-O1-R	A
		0ct. 15–19	Cow	E-F-511-O1-R	A
	F 4 4	Oct. 29–Nov. 6	Cow	E-F-511-O2-R	A
	511	Nov. 12–18	Cow	E-F-511-O3-R	A
511		New 22, 27	Bull	E-M-511-O4-R	A
		Nov. 23–27	Cow	E-F-511-O4-R	Α
	511 private land only	Sept. 1—Jan. 31 <i>Late</i>	Cow	E-F-511-P5-R	В
	41, 42, 52,	0ct. 15–19	Bull	E-M-041-O1-R	A
	411, 421, 521	Nov. 23–27	Bull	E-M-041-O4-R	A
		0ct. 15–19	Cow	E-F-521-O1-R	Α
		Oct. 29–Nov. 6	-	E-F-521-O2-R	A
	= 521				
521	1	Nov. 12–18	Cow	E-F-521-O3-R	A
		Nov. 23–27	Cow	E-F-521-O4-R	A
	41, 42, 52, 411, 421, 521	0ct. 15–19	Either	E-E-041-P1-R	A
	private land only	Nov. 23–27	Either	E-E-041-P4-R	A
	July		Bull	E-M-551-O1-R	A
		0ct. 15–19	Cow	E-F-551-O1-R	A
E E 1	551	Oct. 29–Nov. 6		E-F-551-O2-R	А
551	551	Nov. 12–18	Cow	E-F-551-O3-R	Α
		Nov. 23–27	Bull	E-M-551-O4-R	Α
		1100.23-27	Cow	E-F-551-O4-R	A
		0ct. 15–19	Bull	E-M-561-O1-R	A
	561	Oct. 29–Nov. 6	Bull	E-M-561-O2-R	A
		0(1.29-1100.0		E-F-561-O2-R	A
561		Nov. 12–18	Bull	E-M-561-O3-R	A
		1101.12 10	Cow	E-F-561-O3-R	A
		Nov. 23–27	Bull	E-M-561-O4-R	A
			Cow	E-F-561-O4-R	A
		0ct. 15–19	Bull	E-M-059-O1-R	A
		Oct. 29–Nov. 6	Cow	E-F-059-O1-R E-F-059-O2-R	A A
	59, 581	Nov. 12–18	Cow	E-F-059-O2-R	A
581			Bull	E-M-059-O4-R	A
		Nov. 23–27	Cow	E-F-059-O4-R	A
	581 private land only	Sept. 1—Jan. 31 <i>Late</i>		E-F-581-P5-R	
	= 591	Oct. 1–Jan. 31	Cow	E-F-591-L1-R	A
591	Fort Carson =591 See spe	Late cial-use rules for c	losures in		
	look at "Closu	ires," page 68.			
	68, 681	0ct. 15–19	Bull	E-M-068-O1-R	Α
	30,001	Nov. 23–27	Bull	E-M-068-O4-R	Α
681		Oct. 29–Nov. 6	Cow	E-F-681-O2-R	Α
	681	Nov. 12–18	Cow	E-F-681-O3-R	A
<i>.</i>		Nov. 23–27	Cow	E-F-681-O4-R	A
691	see unit 86		D.II	E M 071 01 D	٨
	71, 72, 73,	0ct. 15–19	Bull	E-M-071-O1-R	A
	711	Nov 22 27	Cow	E-F-071-O1-R	A
		Nov. 23-27 Oct. 29-Nov. 6	Bull Cow	E-M-071-O4-R	A A
	711	Oct. 29–Nov. 6 Nov. 12–18	Cow	E-F-711-O2-R E-F-711-O3-R	A A
	/ 11	Nov. 12–18 Nov. 23–27	Cow	E-F-711-O3-R	A
		1101.23-21	Bull	E-M-071-P1-R	A
711	71, 72, 73, 711	0ct. 15–19	Cow	E-F-071-P1-R	B
	private land		Bull	E-M-071-P1-R	d A
	only	Nov. 23–27	Cow	E-F-071-P4-R	B
	, 72, = 711		2011		5
	private land only	Sept. 1–30 <i>Early</i>	Cow	E-F-072-P5-R	В

	VALID					
UNIT	GMUs	DATES	SEX	HUNT CODE	LIST	
		0+15-10	Bull	E-M-074-O1-R	А	
	74, 741	0ct. 15–19	Cow	E-F-074-O1-R	Α	
		Nov. 23–27	Bull	E-M-074-O4-R	Α	
		Oct. 29–Nov. 6	Cow	E-F-741-O2-R	Α	
	741	Nov. 12–18	Cow	E-F-741-O3-R	Α	
		Nov. 23–27	Cow	E-F-741-O4-R	Α	
741			Bull	E-M-074-P1-R	Α	
	74, 741	0ct. 15–19	Cow	E-F-074-P1-R	В	
	private land		Bull	E-M-074-P4-R	А	
	only	Nov. 23–27	Cow	E-F-074-P4-R	В	
	741 private land only	Sept. 1–Jan. 15 <i>Late</i>	Cow	E-F-741-P5-R	В	
		0+15 10	Bull	E-M-075-O1-R	Α	
		0ct. 15–19	Cow	E-F-075-O1-R	А	
	75 751	Oct. 29–Nov. 6	Cow	E-F-075-O2-R	Α	
	75, 751	Nov. 12–18	Cow	E-F-075-O3-R	Α	
			Bull	E-M-075-O4-R	Α	
		Nov. 23–27	Cow	E-F-075-O4-R	Α	
751	75, 751		Bull	E-M-075-P4-R	A	
	private land	Nov. 23–27				
	only		Cow	E-F-075-P4-R	В	
	■751 private land only	Dec. 1—Jan. 15 <i>Late</i>	Cow	E-F-751-P5-R	В	
771	•751 S of U.S	. 100.				
771	see unit 77	0 ct 15 10	Either		٨	
	85, ∎140,	Oct. 15–19	••••••	E-E-085-O1-R	A B	
	.851	Oct. 29–Nov. 6	Cow	E-F-085-O2-R		
	Except Bosque del	Nov. 12–18	Cow	E-F-085-O3-R	B	
	Oso SWA	Nov. 23–27	Either	E-E-085-O4-R	A	
	140 (hlisland assass w	Cow	E-F-085-O4-R	В	
	= 140 See public land access restrictions for James M. John SWA on page 68.					
	851 Bosque del	oct. 29–Nov. 6	Either	E-E-851-K2-R	A	
	Oso SWA youth only	Nov. 12–18	Either	E-E-851-K3-R	A	
	0.54	0ct. 15–19	Bull +		A	
	851 Rocaus del	Oct. 29–Nov. 6	Bull +	E-M-851-O2-R	Α	
	Bosque del Oso SWA	Nov. 12–18	Bull +	E-M-851-O3-R	Α	
054	only	1107.12-10	Cow	E-F-851-O3-R	В	
851		Nov. 23–27	Bull	E-M-851-O4-R	Α	
		0ct. 15–19	Either	E-E-085-P1-R	А	
	85, 140, 851 private land	Oct. 15—Nov. 30 <i>Late</i>	Cow	E-F-085-P5-R	В	
	only	Dec. 1–31 Late	Cow	E-F-085-P6-R	В	
	85, 140, 851 Except Bosque del Oso SWA	Dec. 15–31 <i>Late</i>	Cow	E-F-085-L1-R	В	
	851	Dec. 3–11 <i>Late</i>	Cow	E-F-851-L1-R	В	
	Bosque del Oso SWA	Dec. 17–25 Late	Cow	E-F-851-L2-R	В	
0/1	only	Dec. 31–Jan. 8 <i>Late</i>	Cow	E-F-851-L3-R	В	
861	see unit 86					

PRONGHORN

PRONGHORN

Archery buck and doe pronghorn licenses are available by draw and over the counter. All muzzleloader and rifle pronghorn licenses are limited, available through the draw only.

PRONGHORN SEASON DATES

► ARCHERY

AUG. 15-SEPT. 20*

MUZZLELOADER

SEPT. 21-29

► RIFLE

OCT. 1-9*

Check hunt code tables for early and late rifle season dates for certain hunts, pages 56-57.

*unless otherwise noted in the brochure tables

ATTENTION HUNTERS: MOST LAND IS PRIVATE EAST OF I-25, IN MANY

PRONGHORN HUNTING AREAS. Landowner permission is advisable before applying for the following units, as most land is private: 9, 104, 107, 110, 112, 113, 114, 115, 116, 120, 121, 128, 129, 130, 132, 136, 137 and 214.

NEED TO KNOW

- ▶ NEW GMU GROUPING 49, 50, 57, 58, 500, 501 & 581 HAS BEEN DIVIDED INTO TWO GMU GROUPINGS FOR MUZZLELOADER SEASON: There are new hunt codes for new GMU grouping 57, 58 and 581. GMU grouping 49, 50, 500 and 501 still has the same hunt codes as in previous years. See page 55.
- ► ARCHERY. Only legal hand-held bows are allowed in archery season. See page 14.
- ► MUZZLELOADING. Only legal muzzleloading rifles and smoothbore muskets are allowed in muzzleloader season. See page 14.

PREFERENCE POINTS

To apply for a point, enter **A-P-999-99-P** as your first-choice hunt code on your application.

You can gain a preference point as a first choice on your primary draw application to use another year. You can use your second through fourth choices on the same application to apply for a license. You may only submit one application per species, per draw, per year. Note that the secondary draw does not gain or use preference points.

All big game species, except for moose, Rocky Mountain bighorn sheep and mountain goat, do not have a preference point fee. The application fee, \$10.59 Habitat Stamp and qualifying license are nonrefundable. See page 9.

DEFINITIONS

- ► SPECIES IDENTIFICATION. See page 11.
- ► EITHER: A legal buck or doe.
- **BUCK:** A male animal with horns at least 5 inches long from skull to tip, excluding a prong or point between the base and tip. Bucks have a black cheek patch.
- ▶ DOE: A female has horns that are less than 5 inches and no black cheek patch. Young bucks do have a black cheek patch; those with horns less than 5 inches long are also in this category. Fawns of either sex are considered does.

LIST A, B & C: GET MORE THAN ONE PRONGHORN LICENSE

All big-game hunting licenses are either List A, B or C, as indicated in the last column of the hunt code tables (see table example below). The List types exist so that you know if you can get more than one license for the same species:

- List A: You can only get ONE List A license = A
- List B: If a hunt is List B, you can get up to TWO licenses: one List A license and one List B license, or two List B licenses = **A**+**B** or **B**+**B**
- List C: If a hunt is List C, you can get ANY number of List C licenses, as well as one List A license and one List B license, or two List B licenses = A+B+C+C+C, etc. or B+B+C+C+C, etc.

See below for your options of getting more than one pronghorn license!

MU	ZZLELOADER	— LIM	TED LICEN	SES
SEAS	ON DATES: SEPT	r. 21–29		
UNIT	VALID GMUs	SEX	HUNT CODE	LIST
1	1, 2, 201	Buck	A-M-001-O1-M	A
1	1, 201	Doe	A-F-001-01-M	Α
2	see unit 1			
2	2 201	Buck	A-M-003-O1-M	Α
3	3, 301	Doe	A-F-003-O1-M	Α

Sample muzzleloader pronghorn table, page 55

ATTENTION: You may submit ONLY ONE application for EACH SPECIES, PER DRAW, PER YEAR. Additional licenses for the same species must be obtained as leftovers, over the counter or special licenses issued by CPW.

GET 1 LICENSE LIST A	A	 Check the hunt tables for List A licenses. Available at CPW locations, online or by phone: Over-the-counter archery licenses (map, page 54)
GET UP TO 2 LIST B	A+B or B+B	 Private-land-only licenses Doe licenses for units: 105, 106, 107, 109, 110, 111, 112, 113, 114, 115, 116, 117, 118, 119, 120, 121, 122, 123, 124, 125, 126, 127, 128, 129, 130, 132, 133, 134, 135, 136, 137, 138, 139, 140, 141, 142, 143, 144, 145, 146 or 147 — except for Ranching for Wildlife licenses
GET ANY NUMBER LIST C IN ADDITION TO ANY LIST A OR B LICENSES	A+B+C+C/ B+B+C+C	 CPW auction or raffle licenses Game-damage, special population-management or disease-management licenses Youth outreach licenses Ranching for Wildlife licenses held for youth or hunters with mobility impairments One TIPs reward program license a year

HOW TO GET THEM:

- ► LIST A & B: You may purchase ONE List A and ONE List B license per year, OR TWO List B licenses per year. These licenses are available through the primary draw, secondary draw, as leftover licenses and over-thecounter as available.
- ► LIST C: You may purchase as many List C licenses per year that you'd like, in addition to any other licenses you hold. These are available through the primary draw, secondary draw, as leftover licenses and over-the-counter, as available.
- ► EXAMPLE: If you get a List B license in the primary draw, you can get either a List A or List B license in the secondary draw, and multiple List C licenses as leftover or over-the-counter licenses.



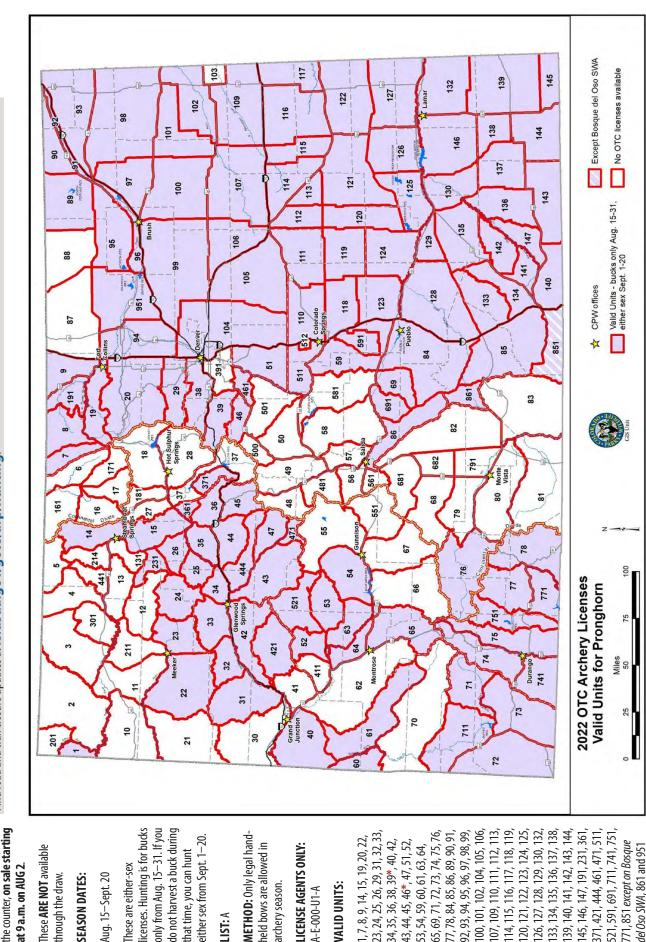
number and available over

at 9 a.m. on AUG 2.

Licenses are unlimited in

54

ATTENTION HUNTERS IN GMUS 8, 19, 20, 29, 38 & 191: Areas in these units were affected by the 2013 floods, including damage to motorized access routes Find road and trail closure updates at fs.usda.gov/goto/arp/hunting.



archery season.

LIST: A

VALID UNITS: A-E-000-U1-A

GAME MANAGEMENT UNIT MAP: These map boundaries are only approximate. Maps are provided as an aid for purchasing the correct license for a unit. They are NOT to be used in the field as an indicator of unit boundaries. See the unit descriptions on pages 69–72 for specific hunting boundaries.

*GMUs 39, 46: See "Land Dosures

& Use Restrictions," page 68, for hunting closure details.

through the draw. **SEASON DATES:**

These are either-sex Aug. 15–Sept. 20

LIMITED LICENSES

RANCHING FOR WILDLIFE — LIMITED LICENSES

COLORADO RESIDENTS ONLY. Hunting rules differ for every ranch. All legal methods of take are permitted, except when specifically restricted. Read ranch rules at **cpw.state.co.us/rfw** before applying.

nead function and constant control of the before app							
RANCH/HUNTS	DATES	SEX	HUNT CODE	LIST			
AGNER MOUNTAIN	Sept. 17–21	Buck	A-M-441-W1-R	A			
RANCH 4, 214, 301, 441	Sept. 21–25	Doe	A-F-441-W1-R	A			
BLUE SAGE	Sept. 24–0ct. 2	Buck	A-M-214-W2-R	A			
RANCH	Nov. 19–23	Doe	A-F-214-W2-R	A			
3, 4, 214, 301, 441	Nov. 26–30	Doe	A-F-214-W4-R	A			
BUCK MOUNTAIN	6 1 21 25	Buck	A-M-003-W1-R	A			
RANCH 3, 4, 301	Sept. 21–25	Doe	A-F-003-W1-R	A			
DEAKINS RANCH	0ct. 12–16	Buck	A-M-301-W1-R	A			
301	0(1, 12-10	Doe	A-F-301-W1-R	A	Į		

DATES	SEX	HUNT CODE	LIST
Aug 17 21	Buck	A-M-011-W2-R	A
Auy. 17-21	Doe	A-F-011-W2-R	A
Aug 27 21	Buck	A-M-004-W2-R	A
Aug. 27–31	Doe	A-F-004-W2-R	A
Oct. 10-16	Either	A-E-104-W1-R	A
	Doe	A-F-104-W1-R	A
Sept. 9–13	Buck	A-M-301-W2-R	A
Sept. 14—18	Doe	A-F-301-W2-R	A
Aur 20 24	Either	A-E-211-W1-R	A
Aug. 20–24	Doe	A-F-211-W1-R	A
	Sept. 9–13	Buck Aug. 17–21 Buck Aug. 27–31 Buck Oct. 10–16 Either Doe Doe Sept. 9–13 Buck Sept. 14–18 Doe Aug. 20–24 Either	Buck A-M-011-W2-R Aug. 17-21 Doe A-F-011-W2-R Joe A-F-011-W2-R Aug. 27-31 Buck A-M-004-W2-R Joe A-F-004-W2-R Oct. 10-016 Either A-E-104-W1-R Joe A-F-104-W1-R Sept. 9-13 Buck A-M-301-W2-R Sept. 14-18 Joe A-F-301-W2-R Aug. 20-24 Either A-E-211-W1-R

RANCH/HUNTS	DATES	SEX	HUNT CODE	LIST
PURGATOIRE RANCH	Aug. 15–24	Buck	A-M-136-W2-R	A
136, 143, 147 Plains	//ug. 15 21	Doe	A-F-136-W2-R	A
RIMROCK RANCH	Capt 24 20	Buck	A-M-140-W1-R	A
140, 143, 147	Sept. 24–28	Doe	A-F-140-W1-R	А
SILVER SPUR RANCH	Aug. 17–21	Either	A-E-006-W1-R	А
6, 16, 161, 171		Doe	A-F-006-W1-R	A
SNAKE RIVER RANCH	0ct. 22–26	Buck	A-M-005-W2-R	A
4, 5, 441	Oct. 28–Nov. 1	Doe	A-F-005-W2-R	А
THREE FORKS RANCH	1. 15. 24	Buck	A-M-005-W1-R	А
5	Aug. 15–26	Doe	A-F-005-W1-R	А
VISINTAINER	0ct. 1–5	Buck	A-M-004-W1-R	A
3, 4, 301	0ct. 5–9	Doe	A-F-004-W1-R	A

ARCHERY — LIMITED LICENSES

_	WALLIN		_		
UNIT	VALID GMUs	DATES	SEX	HUNT CODE	LIST
2	2, 201	Aug. 15—Sept. 20	Buck	A-M-201-O1-A	Α
3	3, 301	Aug. 15–Sept. 20 Sept. 1–20	Buck Doe	A-M-003-O1-A A-F-003-O1-A	A A
4	4, 5	Aug. 15–Sept. 20 Sept. 1–20	Buck Doe	A-M-004-O1-A A-F-004-O1-A	A A
5	see unit 4				
6	6, 16, 17, 161, 171	Aug. 15–Sept. 20 Sept. 1–20	Buck Doe	A-M-006-O1-A A-F-006-O1-A	A A
11	11	Aug. 15–Sept. 20 Sept. 1–20	Buck Doe	A-M-011-O1-A A-F-011-O1-A	A
12	12, 211	Aug. 15–Sept. 20 Sept. 1–20	Buck Doe	A-M-012-O1-A A-F-012-O1-A	A A
13	13	Aug. 15–Sept. 20 Sept. 1–20	Buck Doe	A-M-013-O1-A A-F-013-O1-A	A
16	see unit 6	4 .			
17	see unit 6				
18	18, 27, 28, 37, 181	Aug. 15–Sept. 20 Sept. 1–20	Buck Doe	A-M-018-O1-A A-F-018-O1-A	A A
27	see unit 18		•		
28 37	see unit 18				
48	48, 56,	Aug. 15—Sept. 20	Buck	A-M-048-O1-A	A
40	481	Sept. 1–20	Doe	A-F-048-O1-A	А
	49, 50, =500,	Aug. 15—Sept. 20	Buck	A-M-049-O1-A	A
49	= 501	Sept. 1–20	Doe Doctrict	A-F-049-O1-A	A
50	see unit 49	See "Land Closures & Us	e nestricti	uns, puge oo.	
30	SEC UIIIL 49				

	VALID	DATEC	CEV		LICT
UNIT	GMUs	DATES	SEX	HUNT CODE	LIST
55	55, 551	Aug. 15–Sept. 20	Buck	A-M-055-O1-A	A
56	see unit 48	******			
57	57, 58,	Aug. 15–Sept. 20	Buck	A-M-057-O1-A	A
	581	Sept. 1–20	Doe	A-F-057-O1-A	A
58	see unit 57				
66	66	Aug. 15-Sept. 20	Buck	A-M-066-O1-A	A
67	67	Aug. 15–Sept. 20	Buck	A-M-067-O1-A	A
	68, = 681, 682	Aug. 15—Sept. 20	Buck	A-M-068-O1-A	A
68	Saguache Cri	ntable only W of CR 46A) eek and Kerber Creek dra : e.co.us/maps			
79	79, 791	Aug. 15-Sept. 20	Buck	A-M-079-O1-A	Α
80	80	Aug. 15—Sept. 20		A-M-080-O1-A	A
81	81	Aug. 15–Sept. 20		A-M-081-O1-A	A
	1	Aug. 15—Sept. 20		A-M-082-O1-A	A
	82, ∎681	Sept. 1–20	Doe	A-F-082-O1-A	A
82	Saguache Cr	ntable only E of CR 46A/ reek and Kerber Creek di re.co.us/maps	A and E of	divide between	
83	83 private land only	Aug. 15–Sept. 20	Buck	A-M-083-P1-A	В
87	87	Aug. 15–Sept. 20	Buck	A-M-087-O1-A	Α
Plains	0/	Sept. 1–20	Doe	A-F-087-O1-A	Α
88	88	Aug. 15–Sept. 20	Buck	A-M-088-O1-A	Α
Plains	00	Sept. 1–20	Doe	A-F-088-O1-A	Α
121	101	Aug. 15–Sept. 20	Buck	A-M-131-O1-A	A
131	131	Sept. 1–20	Doe	A-F-131-O1-A	Α
161	see unit 6	*·····A		•••••••••••••••••••••••••••••••••••••••	

UNIT	VALID GMUs	DATES	SEX	HUNT CODE	LIST
171	see unit 6				
181	see unit 18				
201	2, 201 201	Aug. 15–Sept. 20 Sept. 1–20	Buck Doe		A A
211	see unit 12		••••••	•	
214	=214, 441 = 214 Land	Aug. 15–Sept. 20 Sept. 1–20 owner permission is ad	Doe	A-F-214-O1-A	A A
301	Most land is private.				
441	see unit 214				
481	see unit 48				
500	see unit 49	•••••••••••••••••••••••••••••••••••••••			
501	see unit 49				
551	see unit 55	•••••••••••••••••••••••••••••••••••••••			
581	see unit 57				
	68, = 681, 682	Aug. 15—Sept. 20	Buck	A-M-068-O1-A	A
681	82, =681	Aug. 15–Sept. 20 Sept. 1–20	Buck Doe		A A
	=681 is huntable only E of CR 46AA and E of divide between Saguache Creek and Kerber Creek drainages. Map online at: cpw.state.co.us/maps				
682	see unit 68				
791	see unit 79				

MUZZLELOADER — LIMITED LICENSES

SEAS	SEASON DATES: SEPT. 21–29					
UNIT	VALID GMUs	SEX	HUNT CODE	LIST		
1	1, 2, 201	Buck	A-M-001-O1-M	A		
•	1, 201	Doe	A-F-001-O1-M	Α		
2	see unit 1					
3	3, 301	Buck	A-M-003-O1-M	Α		
3	5,501	Doe	A-F-003-O1-M	Α		
4	4,5	Buck	A-M-004-O1-M	Α		
4	4, J	Doe	A-F-004-O1-M	Α		
5	see unit 4	•••••••••••••••••••••••••••••••••••••••				
6	6, 16, 17, 161, 171	Buck	A-M-006-O1-M	A		
U		Doe	A-F-006-O1-M	Α		
7	7.8	Buck	A-M-007-O1-M	Α		
'	7,0	Doe	A-F-007-O1-M	Α		
8	see unit 7	•				
	= 9, 191	Buck	A-M-009-O1-M	A		
9	=,,,,,,,,,,,,,,,,,,,,,,,,,,,,,,,,,,,,,,	Doe	A-F-009-O1-M	A		
-	9 Landowner permission is advisable before applying. Most land is private.					

UNIT	VALID GMUs	SEX	HUNT CODE	LIST	
11	11	Buck	A-M-011-O1-M	А	
	11	Doe	A-F-011-O1-M	A	
12	12.211	Buck	A-M-012-O1-M	Α	
12	12, 211	Doe	A-F-012-O1-M	Α	
13	13	Buck	A-M-013-O1-M	А	
15	ci	Doe	A-F-013-O1-M	Α	
16	see unit 6				
17	see unit 6				
18	18, 27, 28, 37, 181	Buck	A-M-018-O1-M	Α	
10	10, 27, 20, 37, 101	Doe	A-F-018-O1-M	Α	
27	see unit 18				
28	see unit 18				
37	see unit 18	•••••••••••••••••••••••••••••••••••••••			
48	48, 56, 481	Buck	A-M-048-O1-M	Α	
40	40, JU, 401	Doe	A-F-048-O1-M	Α	
	NEW 49, 50, =500, =501	Buck	A-M-049-O1-M	Α	
49		Doe	A-F-049-O1-M	Α	
	=500, 501 See "Land Closures & Use Restrictions," page 68.				

UNIT	VALID GMUs	SEX	HUNT CODE	LIST
50	see unit 49			
56	see unit 48	see unit 48		
57	NEW 57 50 501	Buck	A-M-057-O1-M	A
57	NEW 57, 58, 581	Doe	A-F-057-O1-M	A
58	see unit 57			
59	59, 591	Buck	A-M-059-O1-M	Α
22	29, 291	Doe	A-F-059-O1-M	Α
66	66	Buck	A-M-066-O1-M	Α
67	67	Buck	A-M-067-O1-M	Α
68	68, 79, 80, 81, 82, 83, 681, 682, 791	Buck	A-M-068-O1-M	A
~~	(0 04 05 0((01 0(1	Buck	A-M-069-O1-M	Α
69	69, 84, 85, 86, 691, 861	Doe	A-F-069-O1-M	Α
79	see unit 68			
80	see unit 68			
81	see unit 68			
82	see unit 68			

MUZZLELOADER — LIMITED LICENSES

SEASON DATES: SEPT. 21–29				
UNIT	VALID GMUs	SEX	HUNT CODE	LIST
83	see unit 68			
84	see unit 69	•		
85	see unit 69			
86	see unit 69			
87 Plains	87, 88, 89, 90, 95, 951	Buck Doe	A-M-087-O1-M A-F-087-O1-M	A A
88	see unit 87		-	
89	see unit 87	•		
90	see unit 87			
93 Plains	93, 97, 98, 101, 102	Buck	A-M-093-O1-M	A
95	see unit 87			
97	see unit 93			
98	see unit 93	••••	-	
99 Plains	99, 100	Buck Doe	A-M-099-O1-M A-F-099-O1-M	A A
100	see unit 99	-		
101	see unit 93			
102	see unit 93			
104	= 104, 105	Buck Doe	A-M-104-O1-M A-F-104-O1-M	A A
Plains	•104 Landowner permission is advisable before applying. Most land is private.			
105	see unit 104			
106 Plains	106, 107, 109	Buck Doe	A-M-106-O1-M A-F-106-O1-M	A B
107	see unit 106	•	•	
109	see unit 106			
110 Plains	110, 111, 118, 119, 123, 124	Buck Doe	A-M-110-O1-M A-F-110-O1-M	A B
111	see unit 110		-	
112	112, 113, 114, 115	Buck	A-M-112-O1-M	A
Plains		Doe	A-F-112-O1-M	В

UNIT	VALID GMUs	SEX	HUNT CODE	LIST		
113	see unit 112					
114	see unit 112					
115	see unit 112					
116	116, 117, 122, 127	Buck	A-M-116-O1-M	Α		
Plains	110, 117, 122, 127	Doe	A-F-116-O1-M	В		
117	see unit 116					
118	see unit 110					
119	see unit 110	•••••••				
120	120, 121, 125, 126	Buck	A-M-120-O1-M	Α		
Plains	120, 121, 123, 120	Doe	A-F-120-O1-M	В		
121	see unit 120					
122	see unit 116					
123	see unit 110					
124	see unit 110					
125	see unit 120					
126	see unit 120					
127	see unit 116		-			
	128 , 129 , 133, 134, 135,			A		
128	140, 141, 147	Doe	A-F-128-O1-M	В		
Plains	128, 129 Landowner permiss	sion is advis	able before applying.			
	Most land is private.					
129	see unit 128					
130	130, 136, 137, 138, 143,	Buck	A-M-130-O1-M	A		
Plains	144, 146	Doe	A-F-130-O1-M	В		
131	131		A-M-131-O1-M	A		
			A-F-131-O1-M	A		
132	132, 139, 145		A-M-132-O1-M	A		
Plains		Doe	A-F-132-O1-M	В		
133	see unit 128					
134	see unit 128					
135	see unit 128					
136	see unit 130					
137	see unit 130					
138	see unit 130			L		

UNIT	VALID GMUs	SEX	HUNT CODE	LIST
139	see unit 132			
140	see unit 128			
141	see unit 128			
142	140	Buck	A-M-142-O1-M	Α
Plains	142	Doe	A-F-142-O1-M	В
143	see unit 130	••••	-	
144	see unit 130	•••••••••••••••••••••••••••••••••••••••		•••••
145	see unit 132			•••••
146	see unit 130			
147	see unit 128			
161	see unit 6			
171	see unit 6			
181	see unit 18			
191	see unit 9			•••••
201	see unit 1			
211	see unit 12			
	= 214, 441		A-M-214-O1-M	Α
214	· · · · · · · · · · · · · · · · · · ·	Doe	A-F-214-O1-M	A
	=214 Landowner permission is	s advisable i	before applying.	
	Most land is private.			
301	see unit 3			
441	see unit 214			
481	see unit 48			
500	see unit 49			
501	see unit 49		-	
551	551	Buck	A-M-551-O1-M	A
581	see unit 57			
591	see unit 59			
681	see unit 68			
682	see unit 68			
691	see unit 69			
791	see unit 68			
861	see unit 69			
951	see unit 87			

RIFLE — LIMITED LICENSES

_	MALUS				_	
	VALID	DATEC	CEV			
UNIT 2	GMUs 2, 201	DATES Oct. 8–16	SEX Buck	HUNT CODE A-M-201-O1-R		
2			Buck	A-M-003-O1-R	A	
	3, 301	0ct. 1–9	Doe	A-F-003-O1-R	A	
3	3, 301		Buck	A-M-003-P5-R	В	
	private land	Sept. 24–0ct. 9	Doe	A-F-003-P5-R	В	
	only	Buck				
	4, 5	0ct. 1–9	Doe	A-M-004-O1-R A-F-004-O1-R	A	
4	4.5		Buck	A-M-004-P5-R	B	
	private land Sept. 24–Oct. 9	Sept. 24–0ct. 9				
_	only	<u>.</u>	Doe	A-F-004-P5-R	В	
5	see unit 4	-	Buck	A-M-006-O1-R	٨	
6	6	0ct. 1–9	Doe	A-M-006-O1-R A-F-006-O1-R	A	
	7	0+1.0	Buck	A-M-007-O1-R	A	
	7	0ct. 1–9	Doe	A-F-007-O1-R	Α	
7	7		Buck	A-M-007-P1-R	В	
	private land only	0ct. 1–9	Doe	A-F-007-P1-R	В	
		0ct. 1–9	Buck	A-M-008-O1-R	A	
	8		Doe	A-F-008-O1-R	A	
8	8	0ct. 1–9	Buck	A-M-008-P1-R	В	
	private land only		Doe	A-F-008-P1-R	В	
	9, 191		Buck	A-M-009-P1-R	В	
	private land	0ct. 1–9				
	only	N 4	Doe	A-F-009-P1-R	В	
9	■ 9, 191	Nov. 1– Jan. 31, 2023 <i>Late</i>	Doe	A-F-009-L1-R	A	
	•9 Landowner permission is advisable before applying. Most land is private.					
	10	0ct. 8–16	Buck	A-M-010-O1-R	A	
10	10 private land	Sept. 24–Oct. 9	Buck	A-M-010-P5-R	В	
	only	0.1.0	Buck	A-M-011-O1-R	A	
11	11	0ct. 1–9	Doe	A-F-011-O1-R	A	
	12, 211	0ct. 1–9	Buck	A-M-012-O1-R	A	
			Doe	A-F-012-O1-R	A	
12	12, 23 private land	Sent 24_Oct 9	Buck	A-M-012-P5-R	В	
	only	Sept. 24–0ct. 9	Doe	A-F-012-P5-R	В	

UNIT	VALID GMUs	DATES	SEX	HUNT CODE	LIST
	13	0ct. 1–9	Buck	A-M-013-O1-R	A
		otu i y	Doe	A-F-013-O1-R	A
13	13 private land	Sept. 24–Oct. 9	Buck	A-M-013-P5-R	В
	only	Sept. 24–0CL 9	Doe	A-F-013-P5-R	В
15	15, 26, 231	0ct. 1–9	Buck	A-M-015-O1-R	A
	, 20, 251	otu i y	Doe	A-F-015-O1-R	A
16	16, 17, 171	0ct. 1–9	Buck Doe	A-M-016-O1-R A-F-016-O1-R	A
17	see unit 16	<u>.</u>	Due	A-F-010-01-N	А
	18, 27, 28,		Buck	A-M-018-O1-R	A
	37, 181	0ct. 1–9	Doe	A-F-018-O1-R	A
18	18, 27, 28, 37, 181	Sept. 24–Oct. 9	Buck	A-M-018-P5-R	В
	private land only	separation of the second	Doe	A-F-018-P5-R	В
	12, 23		Buck	A-M-012-P5-R	В
23	private land only	Sept. 24–0ct. 9	Doe	A-F-012-P5-R	В
26	see unit 15				
27	see unit 18		.		
28	see unit 18	•	••••••		
37	see unit 18		Buck	A-M-048-O1-R	A
48	48, 56, 481	0ct. 1–9	Doe	A-F-048-O1-R	A
	49, 50, =500,	0.410	Buck	A-M-049-O1-R	A
49	=501	000.1-9	Doe	A-F-049-O1-R	Α
		"Land Closures & Use	Restriction	1 <i>s," page</i> 68.	
50	see unit 49	-			
56	see unit 48		Buck	A-M-057-O1-R	٨
57	57, 58, 581	0ct. 1–9	Виск Doe	A-M-057-01-R	A
58	see unit 57				
59	59, 591	0ct. 1–9	Buck Doe	A-M-059-O1-R A-F-059-O1-R	A
66	66	0ct. 1–9	Buck	A-H-066-O1-R	A
67	67	0ct. 1–9	Buck	A-M-067-O1-R	A
~~	68, = 681, 682	0ct. 1–9	Buck	A-M-068-O1-R	A
68	Saguache Creek	ble only W of CR 46AA and Kerber Creek drain w.state.co.us/r	nages.	livide between	

	VALID				
UNIT	GMUs	DATES	SEX	HUNT CODE	LIST
~	69, 84, 85,	0.10	Buck	A-M-069-O1-R	Α
69	86, 691, 861	0ct. 1–9	Doe	A-F-069-O1-R	A
	79, 791	0ct. 1–9	Buck	A-M-079-O1-R	Α
	• 79, 791		Duck		
79	private land	Aug. 15–Dec. 31	Doe	A-F-079-P5-R	В
	only =79 E of Rio G	rando Canal			
	80	Oct. 1–9	Buck	A-M-080-O1-R	A
	80	000.1-9	DUCK	A-101-000-01-h	A
80	private land	0ct. 1–9	Buck	A-M-080-P1-R	В
	only				
81	81	0ct. 1–9	Buck	A-M-081-O1-R	A
	82, =681	0ct. 1–9	Buck	A-M-082-O1-R A-F-082-O1-R	A
	82, =681		Doe	A-F-082-01-K	A
	private land	Sept. 15–30	Doe	A-F-082-P5-R	В
82	only	Early	000		R
		ble only E of CR 46AA		ivide between	
		k and Kerber Creek dra			
	83	w.state.co.us/r	naps		
83	private land	0ct. 1–9	Buck	A-M-083-P1-R	В
	only				
84	see unit 69			-	
85	see unit 69				
86	see unit 69		Buck	A-M-087-O1-R	٨
	87	0ct. 1–9	Doe	A-M-087-01-R	A
87	87	0ct. 1–9	Doe	A-F-087-P1-R	B
Plains	private land				
	only	Nov. 1–Dec. 31	Doe	A-F-087-P5-R	В
	88	0ct. 1–9	Buck		A
88			Doe	A-F-088-O1-R	A
Plains	88 private land	0ct. 1–9	Doe	A-F-088-P1-R	В
	only	Nov. 1–Dec. 31	Doe	A-F-088-P5-R	В
		0.1.0	Buck	A-M-089-O1-R	A
~	89	0ct. 1–9	Doe	A-F-089-O1-R	A
89 Plains	89				
riums	private land	Nov. 1–Dec. 31	Doe	A-F-089-P5-R	В
	only				
90 Diaina	90	0ct. 1–9	Buck	A-M-090-O1-R	A
Plains	<u>.</u>	<u>.</u>	Doe	A-F-090-O1-R	A

UNIT	VALID GMUs	DATES	SEX	HUNT CODE	LIST
93 Plains	93	0ct. 1–9	Buck	A-M-093-O1-R	A
riuiiis	- 95	0ct. 1–9	Buck	A-M-095-O1-R	A
95	95		Doe	A-F-095-O1-R	A
Plains	private land only	Nov. 1–Dec. 31	Doe	A-F-095-P5-R	В
97	97	Oct. 1–9 Dec. 1–14	Buck	A-M-097-O1-R	A
Plains 98		Late	Doe	A-F-097-L1-R	A
Plains 99	98	0ct. 1–9	Buck Buck	A-M-098-O1-R A-M-099-O1-R	A A
Plains	99	0ct. 1–9	Doe	A-F-099-O1-R	A
100 Plains	100	Oct. 1–9	Buck Doe	A-M-100-O1-R A-F-100-O1-R	A A
101 Plains	101	0ct. 1–9	Buck Doe	A-M-101-O1-R A-F-101-O1-R	A A
102	102	0ct. 1–9	Buck	A-M-102-O1-R	Α
Plains	= 104	0ct. 1–9	Doe Buck	A-F-102-O1-R A-M-104-O1-R	A A
104 Plains		vner permission is ad	Doe	A-F-104-O1-R	A
		rivate.			
105		0ct. 1–9	Buck Doe	A-M-105-O1-R A-F-105-O1-R	A B
Plains	105	Dec. 1–31 Late	Doe	A-F-105-L1-R	В
106	106	0ct. 1–9	Buck	A-M-106-O1-R	A
Plains 107			Doe Buck	A-F-106-O1-R A-M-107-O1-R	B A
Plains 109	107	0ct. 1–9	Doe Buck	A-F-107-O1-R A-M-109-O1-R	B A
Plains	109	0ct. 1–9	Doe	A-F-109-O1-R	В
110	110	0ct. 1–9	Buck Doe	A-M-110-O1-R A-F-110-O1-R	A B
Plains	110, 111, 118, 119,	Dec. 1–31 Late	Doe	A-F-110-L1-R	В
	123, 124	0ct. 1-9	Buck	A-M-111-01-R	A
111 Plains	111 Oct. 1–9 Doe A-F- 15 110, 111, 118, 119 Dec. 1–31 Doe A-F-	A-F-111-O1-R	В		
	118, 119, 123, 124	Late		A-F-110-L1-R	В
112	112, 113,	0ct. 1–9	Buck Doe	A-M-112-O1-R A-F-112-O1-R	A B
Plains	114, 115	Dec. 3–11 Late	Doe	A-F-112-L1-R	В
113	see unit 112	Luite		•	
Plains 114	see unit 112				
Plains 115					
Plains	see unit 112		Buck	A-M-116-O1-R	Δ
	∎116, 117,	0ct. 1–9	Doe	A-F-116-01-R	B
116 Plains	122, 127	Dec. 1–31 Late	Doe	A-F-116-L1-R	В
	=116 Landov Most land is p	, vner permission advis	able befo	re applying.	
117 Plains	see unit 116				
Plains	118	0ct. 1–9	Buck	A-M-118-O1-R	A
118 Plains	110, 111,		Doe	A-F-118-O1-R	В
Plains	118, 119, 123, 124	Dec. 1–31 Late	Doe	A-F-110-L1-R	В
	119	0ct. 1–9	Buck	A-M-119-O1-R	A
119 Plains	110, 111,	Dec. 1–31	Doe	A-F-119-O1-R	В
	118, 119, 123, 124	Late	Doe	A-F-110-L1-R	В
120		0ct. 1–9	Buck Doe	A-M-120-O1-R A-F-120-O1-R	A B
Plains	120, 121, 125, 126	Dec. 3–11	Doe	A-F-120-L1-R	B
121	see unit 120	Late			-
Plains 122					-
Plains	see unit 116		Buck	A-M-123-O1-R	٨
123	123	0ct. 1–9	Виск Doe	A-M-123-01-R A-F-123-01-R	A B
Plains	110, 111, 118, 119,	Dec. 1–31 Late	Doe	A-F-110-L1-R	В
	123, 124 124	0ct. 1–9	Buck	A-M-124-01-R	A
124	110, 111,		Doe	A-F-124-O1-R	В
Plains		Dec. 1–31			

	VALID						
UNIT	GMUs	DATES	SEX	HUNT CODE	LIS		
125 Plains	see unit 120						
126	see unit 120						
Plains 127							
Plains	see unit 116						
	= 128	0ct. 1–9	Buck Doe	A-M-128-O1-R A-F-128-O1-R	AB		
	= 128, = 129,		DUC	<u>. M 1 120 OT N</u>			
128	133, 134, 135, 140,	Dec. 1–5					
Plains	141, 147	Late	Doe	A-F-128-P5-R	B		
	private land						
	only =128.1291	ndowner permiss	ion advisabl	e before applying.			
		rivate.					
	■128, ■129,						
	133, 134, 135, 140,	Dec. 1–5	Dee		E		
	141, 147	Late	Doe	A-F-128-P5-R			
129	private land only						
Plains		128, 129 Landowner permission advisable before applying.					
	1	rivate.			ļ		
	129 private land	Oct 1_9	Buck	A-M-129-P1-R	B		
	only	001. 1-9	Doe	A-F-129-P1-R	E		
	130, 146	0ct. 1–9	Buck		A		
			Doe	A-F-130-O1-R A-M-130-P1-R	E		
130	130, 146	0ct. 1–9		A-F-130-P1-R	Ē		
Plains	private land only	Dec. 1–31	Doe	A-F-130-P5-R	B		
	· · · · ·	<i>Late</i> Dec. 1–31		A E 430 L4 D			
	130, 146	Late	Doe	A-F-130-L1-R	B		
131	131	0ct. 1–9	Buck	A-M-131-P1-R	B		
121	private land only		Doe	A-F-131-P1-R	E		
	132, 139,	0ct. 1–9	Buck	A-M-132-O1-R	A		
132	145 132, 139,		Doe Buck	A-F-132-O1-R A-M-132-P1-R	E		
Plains	145	0ct. 1–9	Doe		B		
	private land	Dec. 1–31	Doe	A-F-132-P5-R	B		
	only	Late	Buck	A-M-133-O1-R	A		
	133	0ct. 1–9	Doe	A-F-133-O1-R	E		
	■128, ■129, 133, 134,						
133	135, 140,	Dec. 1–5	Doe	A-F-128-P5-R	E		
Plains	141, 147 private land	Late	Doc	AT 12015 K			
	only						
		andowner permiss		e before applying.			
	1	rivate.	Buck	A-M-134-O1-R	ŀ		
	134	0ct. 1–9	Doe		E		
	■128, ■129, 133, 134,						
134	133, 134, 135, 140,	Dec. 1–5	Doe	A-F-128-P5-R	E		
Plains	141, 147 private land	Late	DUC	71 120 T J-IL	ľ		
	only						
		andowner permiss rivate	ion advisabl	e before applying.			
	Most land is pi	0ct. 1–9	Buck	A-M-135-O1-R	ļ		
	135	UCL. 1-9	Doe	A-F-135-O1-R	E		
	135 private land	0ct. 1–9	Buck	A-M-135-P1-R	E		
	only	JUL 1 - J	Doe	A-F-135-P1-R	E		
135 Plains	128, 129,						
	133, 134, 135, 140,	Dec. 1–5	D	A E 100 05 0			
	141, 147	Late	Doe	A-F-128-P5-R	E		
	private land only						
		ndowner permiss	ion advisabl	e before applying.			
		rivate.	.				
	136, 143	Oct. 1–9	Buck Doe	A-M-136-O1-R A-F-136-O1-R	/ E		
			Buck	A-M-136-P1-R	E		
136	136, 143	0ct. 1–9	Doe	A-F-136-P1-R	E		
Plains	private land only	Dec. 1–31	_				
	,	Late	Doe	A-F-136-P5-R	B		
		Dec. 1–31					

JNIT		DATES	SEX	HUNT CODE	LICT		
JMIL	GMUs		Buck		LIST		
	137, 138, 144	0ct. 1–9	Doe		B		
	427 420		Buck	A-M-137-P1-R	B		
37	137, 138, 144	0ct. 1–9	Doe	A-F-137-P1-R	B		
lains	private land	Dec. 1–31	DUC	A-1-13/-r 1-h	U		
	only	Late	Doe	A-F-137-P5-R	В		
	137, 138,	Dec. 1–31	Doe	A-F-137-L1-R	В		
	144	Late	Due	A-F-13/-L1-N	D		
38 Iains	see unit 137						
39	see unit 132		••••••				
lains			Ruck	A M 140 O1 P	٨		
	140, 147	0ct. 1–9		A-M-140-O1-R A-F-140-O1-R	B		
	128 , 129 ,						
	133, 134, 135, 140,	Dec. 1–5	-				
40	141, 147	Late	Doe	A-F-128-P5-R	В		
	private iuna						
	only 128, 129	Indowner permission	advisabl	: e hefore annlvina			
	Most land is p	rivate.					
	■128, ■129, 133, 134,						
	135, 140,	Dec. 1–5	Dee	A E 130 DC D	P		
	141, 147	Late	Doe	A-F-128-P5-R	В		
41	private land						
Plains	=128, 129 L	only 128, 129 Landowner permission advisable before applying.					
		rivate.					
	141 private land	0ct 1 0	Buck	A-M-141-P1-R	В		
	private lana only		Doe	A-F-141-P1-R	В		
42		0ct. 1–9		A-M-142-O1-R	A		
lains	142	0ct. 1–9		A-F-142-01-R	В		
43 lains	see unit 136						
44			••••••				
ains	see unit 137						
45 lains	see unit 132						
46	coo unit 120		••••••				
lains	see unit 130						
47 Iains	see unit 140						
61	161	0ct. 1–9			A		
		0(1, 1-2		A-F-161-O1-R	A		
71 81	see unit 16 see unit 18		••••••				
91	see unit 9						
01		Oct. 8–16 Oct. 8–16			A		
11		1	Buck	A-F-201-O1-R A-M-012-O1-R	A		
	12, 211	0ct. 1–9	Doe	A-F-012-O1-R	A		
	= 214, 441	0ct. 1–9	Buck	A-M-214-O1-R A-F-214-O1-R	A		
	= 214, 441		Buck	A-M-214-P5-R	B		
14	private land	Sept. 24–0ct. 9					
	only	mor normicaiaa a t	Doe	A-F-214-P5-R	В		
		=214 Landowner permission advisable before applying. Most land is private					
31	see unit 15	(rute					
01 41	see unit 3						
81	see unit 48						
00	see unit 49		•				
01 51	see unit 49 551	0ct. 1–9	Buck	A-M-551-01-R	Α		
81	see unit 57						
91	see unit 59	T	1				
	68, = 681, 682	0ct. 1–9	Buck	A-M-068-O1-R	Α		
	=681 is hunta	ble only W of CR 46AA		divide between			
		and Kerber Creek drai					
		ort. 1–9	Buck	A-M-082-O1-R	Α		
81	82, =681	ULL 1-9		A-F-082-01-R	A		
	82, = 681 private land	Sept. 15–30	Doe	A-F-082-P5-R	В		
	only	Early			D		
	=681 is hunta	ble only E of CR 46AA		livide between			
		k and Kerber Creek dra w.state.co.us/r					
		w.state.co.us/i					
82							
91	see unit 69						
82 91 91	see unit 79		••••••				
91 91	see unit 79 see unit 69	Oct 1 . 9	Buck		A		
91	see unit 79 see unit 69 951	0ct. 1–9	Buck Doe	A-M-951-O1-R A-F-951-O1-R	A A		
91 91 61	see unit 79 see unit 69	Oct. 1–9 Nov. 1–Dec. 31			A A B		

<u>MOOSE</u>



MOOSE SEASON DATES

► ARCHERY	SEPT. 10-30	
► MUZZLELOADER	SEPT. 10–18	
► RIFLE	0CT. 1-14	
e		

Check the hunt code tables for separate cow and bull/either-sex moose hunting opportunities.

NEED TO KNOW

- NEW GMU GROUPING 50, 51, 59, 501, 511 & 581 HAS BEEN DIVIDED INTO TWO GMU GROUPINGS FOR ARCHERY, MUZZLELOADER & RIFLE SEASONS: See the moose hunt code tables on the following pages to see the new hunt code for new GMU grouping 51, 59, 511 and 581. GMU grouping 50 and 501 still has the same hunt codes as in previous years.
- ▶ New NEW BULL MOOSE HUNTS FOR GMUs 4 & 5: See the new GMU grouping 4, 5 and 14 on page 61 for the new season-choice bull hunts.
- ▶ NEW NEW COW MOOSE HUNTS FOR GMU 55: See page 60 for the new cow hunts for archery, muzzleloader and rifle seasons.
- NEW NEW NONRESIDENT COW MOOSE HUNTS FOR GMU GROUPING 12, 23 & 24: See page 60 for the new nonresident cow hunts for archery, muzzleloader and rifle seasons.
- ► UNITS 1, 20, 38, 44, 45, 53, 54, 55, 63, 65, 68, 74, 75, 79, 201, 551 & 681 have low-density moose populations, and currently there is very little harvest history for these hunts. Some moose habitat occurs on private land, so be sure to get landowner permission before hunting.
- ► **THE LIFETIME BAG LIMIT** for antlered moose is one. All licenses available by draw. If you've harvested a bull, you may not apply for an antlered or either-sex license.

DON'T FORGET!

You can exchange your moose license for a different method of take **within the same unit**. Take your tag to a CPW location to exchange it to hunt in a different season. The exchange fee still applies: **NEW \$5 flat fee** (formerly 50 percent of the cost of the license, not to exceed \$25)

MANDATORY MOOSE INSPECTIONS

- **1. ALL MOOSE LICENSE HOLDERS** must complete and return a mandatory report provided by CPW within 30 days after their hunting season ends. Anyone who does not complete and return it, including those who were unsuccessful or did not hunt, will not be eligible for a future moose license or point.
- 2. ALL MOOSE MUST BE PRESENTED IN PERSON FOR INSPECTION

within five working days of harvest. Hunters must submit the head and lower jaw of antlered moose with antlers attached, and either the head and lower jaw **OR** an incisor of antlerless moose to a CPW office during normal business hours. A mandatory report will be completed during inspection.

- **3. TOOTH EXTRACTION IS MANDATORY.** An incisor will be removed from the lower jaw and retained to determine age. Heads must be unfrozen for inspection.
- **4. VOLUNTARY CWD TESTING.** During inspection, hunters may choose to have their moose tested for chronic wasting disease. CWD testing fees are waived for all moose in 2022.

LIST A, B & C: GET MORE THAN ONE MOOSE LICENSE

All big-game hunting licenses are either List A, B or C, as indicated in the last column of the hunt code tables *(see table example below)*. The List types exist so that you know if you can get more than one license for the same species:

- List A: You can only get ONE List A license = A
- List B: If a hunt is List B, you can get up to TWO licenses: one List A license and one List B license, or two List B licenses = A+B or B+B
- List C: If a hunt is List C, you can get ANY number of List C licenses, as well as one List A license and one List B license, or two List B licenses = A+B+C+C+C, etc. or B+B+C+C+C, etc.

See the chart below for your options of getting more than one moose license!

		ARCHERY		
UNIT	VALID UNIT	DATES	HUNT CODE	LIST
12	12, 23, 24	Sept. 10-30	M-F-012-O1-A	A
14	14	Sept. 10–30	M-F-014-O1-A	А
15	15, 27	Sept. 10–30	M-F-015-O1-A	A

Sample archery moose table, page 59

ATTENTION: You may submit **ONLY ONE** application for **EACH SPECIES, PER DRAW**, **PER YEAR**. Additional licenses for the same species must be obtained as leftovers, over-the-counter or special licenses issued by CPW.

GET 1 LICENSE LIST A	A	► All moose licenses are List A.
GET ANY NUMBER LIST C IN ADDITION TO ANY LIST A LICENSES	A+C+C+C	 CPW auction or raffle licenses Game-damage, population-management or disease-management licenses Youth outreach licenses Ranching for Wildlife licenses held for youth or hunters with mobility impairments One TIPs reward program license a year

HOW TO GET THEM:

- ► LIST A: You may peurchase ONE through the draw.
- ► LIST B: There are no List B licenses for moose.

► LIST C: These are issued by CPW locations when available.

RANCHING FOR WILDLIFE — LIMITED LICENSES

COLORADO RESIDENTS ONLY. Hunting rules differ for every ranch. All legal methods of take are permitted, except when specifically restricted. Read ranch rules at **cpw.state.co.us/rfw** before applying.

UNIT	DATES	SEX	HUNT CODE	LIST
SILVER SPUR RANCH	Sept. 10—19	Either	M-E-006-W1-R	A
6, 16, 161, 171	Sept. 15–24	Cow	M-F-006-W1-R	A

DEFINITIONS

- ► SPECIES IDENTIFICATION PAGE. See page 11.
- BULL (ANTLERED): A male with antlers at least 5 inches long.
- ► COW (ANTLERLESS): A female with no antlers. "Antlerless" also means a young male with antlers less than 5 inches long.

PREFERENCE POINT HUNT CODE; PREFERENCE POINT FEE; WEIGHTED PREFERENCE POINTS

- ► To apply for a preference point only, enter M-P-999-99-P as your first-choice hunt code on your application. You can gain a preference point as a first choice on your primary draw application to use another year. You can use your second choice on the same application to apply for a license.
- Moose, Rocky Mountain bighorn sheep and mountain goat have a preference and weighted preference point fee. If you apply for a preference point hunt code as your first choice or are unsuccessful in drawing your first choice hunt, you'll be charged a \$50 resident or \$100 nonresident preference point fee. The fee is waived for youth and resident lifetime license holders. Residents who are in the military on active duty outside Colorado can request a preference point fee refund.
- ► You'll have the option to **OPT OUT** of paying the preference point fee while filling out your draw application(s), and therefore will not be charged the fee and will **NOT** acquire a preference or weighted point for 2022. This includes if you

apply for a preference point hunt code as your first choice.

If you apply for a point only, your credit card on file will be charged after the draw. The application fee, \$10.59 Habitat Stamp and qualifying license are nonrefundable. If your card can't be charged, you will get an email notification. If you don't pay by the payment deadline (JUNE 17), you will forfeit your preference point for 2022. For more, see "Preference Points" on page 9.

MOOSE LICENSE DRAWS USE WEIGHTED PREFERENCE POINTS:

- There are three species of big-game animals that use the weighted preference point system to award licenses in Colorado: moose, Rocky Mountain bighorn sheep and mountain goat.
- **2.** Weighted preference increases your probability of drawing and applies to both male and female licenses.

- **3.** Hunters can only accumulate up to three points for moose. If you have three preference points and you fail to draw a first-choice license, you will receive weighted preference.
- 4. Weighted preference is calculated by converting your application number into a different, random application number, then dividing that new application number by the number of weighted points you have, plus one. Individuals with three preference points and no weighted preference will have their application number divided by one.
- 5. This generates a new application number. Applications are sorted by this new number from lowest to highest, and low numbers for each hunt code are awarded licenses.

NOTE: The preference point fee for moose, Rocky Mountain bighorn sheep and mountain goat applies to preference points **AND** weighted preference points. For more details, go to: **cpw.state.co.us/ weightedpreference**

LIMITED LICENSES

ARCHERY, MUZZLELOADER, RIFLE --- RESIDENT

COW ONLY — These are NOT season choice licenses.

		ARCHERY		
UNIT	VALID GMUs	DATES	HUNT CODE	LIST
	= 6	Sept. 10–30	M-F-006-O1-A	А
6	■6 Except within 1/4 n from Cameron Pass W	nile of Hwy. 14 in Ja to USFS 740 at Gou	ickson Co. Id.	
7	7, 8, 191 Except within a 1/4 mile of Hwy. 14	Sept. 10–30	M-F-007-O1-A	A
12	12, 23, 24	Sept. 10–30	M-F-012-O1-A	А
14	14	Sept. 10–30	M-F-014-O1-A	A
15	15, 27	Sept. 10–30	M-F-015-O1-A	А
16	16	Sept. 10–30	M-F-016-O1-A	А
17	17	Sept. 10–30	M-F-017-O1-A	А
18	18, 181	Sept. 10–30	M-F-018-O1-A	А
19	19 Except within a 1/4 mile of Hwy. 14	Sept. 10—30	M-F-019-O1-A	A
20	■20 ■20 Closed to hunting at Brainard Lake until I	Sept. 10—30 1/4 mile from the h the USFS gate closes	M-F-020-O1-A igh waterline	A
25	25, 26, 231	Sept. 10–30	M-F-025-O1-A	A
28	28	Sept. 10–30	M-F-028-O1-A	A
	= 29	Sept. 10–30	M-F-029-O1-A	A
29	■29 Closed to hunting at Brainard Lake until 1	1/4 mile from the h the USFS gate closes	igh waterline	
36	36	Sept. 10–30	M-F-036-O1-A	А
37	37, 371	Sept. 10–30	M-F-037-O1-A	А
	38	Sept. 10–30	M-F-038-O1-A	A
38	■38 E of Peak-to-Peak Hwy.	Sept. 10–30	M-F-038-S1-A	A
	-38 Landowner permi Most land is private.	ssion is advisable b	efore applying.	
39	■ 39, ■ 46	Sept. 10–30	M-F-039-O1-A	A
	39,46 See "Land Clo	sures & Use Restricti	ons," page 68.	
41	41, 42, 421	Sept. 10–30	M-F-041-O1-A	А
43	43	Sept. 10–30	M-F-043-O1-A	А
ARCHE	RY continued on next	page.		

1562.				
		ZZLELOADER		
UNIT	VALID GMUs	DATES	HUNT CODE	LIST
	= 6	Sept. 10—18	M-F-006-O1-M	А
6	•6 Except within 1/4 m from Cameron Pass W t	nile of Hwy. 14 in Ja to USFS 740 at Goul	ckson Co. d.	
7	7, 8, 191 Except within a 1/4 mile of Hwy. 14	Sept. 10—18	M-F-007-O1-M	A
12	12, 23, 24	Sept. 10—18	M-F-012-O1-M	А
14	14	Sept. 10—18	M-F-014-O1-M	А
15	15, 27	Sept. 10—18	M-F-015-O1-M	А
16	16	Sept. 10—18	M-F-016-O1-M	А
17	17	Sept. 10—18	M-F-017-O1-M	А
18	18, 181	Sept. 10—18	M-F-018-O1-M	А
19	19 Except within a 1/4 mile of Hwy. 14	Sept. 10—18	M-F-019-O1-M	A
	=20	Sept. 10—18	M-F-020-O1-M	А
20	-20 Closed to hunting at Brainard Lake until t			
25	25, 26, 231	Sept. 10–18	M-F-025-O1-M	А
28	28	Sept. 10—18	M-F-028-O1-M	А
	= 29	Sept. 10—18	M-F-029-O1-M	А
29	■29 Closed to hunting at Brainard Lake until t	1/4 mile from the hi he USFS gate closes.	igh waterline	
36	36	Sept. 10—18	M-F-036-O1-M	А
37	37, 371	Sept. 10–18	M-F-037-O1-M	А
	38	Sept. 10—18	M-F-038-O1-M	А
38	■38 E of Peak-to-Peak Hwy.	Sept. 10—18	M-F-038-S1-M	A
	-38 Landowner permis Most land is private.	ssion is advisable be	efore applying.	
39	= 39, = 46	Sept. 10—18	M-F-039-O1-M	Α
	39, 46 See "Land Clos	ures & Use Restrictio	ons," page 68.	
41	41, 42, 421	Sept. 10—18	M-F-041-O1-M	А
43	43	Sept. 10—18	M-F-043-O1-M	А
MUZZL	ELOADER continued o	n next page.		

		RIFLE			
UNIT	VALID GMUs	DATES	HUNT CODE	LIST	
	= 6	0ct. 1–14	M-F-006-O1-R	А	
6	•6 Except within 1/4 from Cameron Pass W				
7	7, 8, 191 Except within a 1/4 mile of Hwy. 14	0ct. 1–14	M-F-007-O1-R	A	
12	12, 23, 24	0ct. 1–14	M-F-012-O1-R	Α	
14	14	0ct. 1–14	M-F-014-O1-R	Α	
15	15, 27	0ct. 1–14	M-F-015-O1-R	Α	
16	16	0ct. 1–14	M-F-016-O1-R	A	
17	17	0ct. 1–14	M-F-017-O1-R	A	
18	18, 181	0ct. 1–14	M-F-018-O1-R	A	
19	19 Except within a 1/4 mile of Hwy. 14	0ct. 1–14	M-F-019-O1-R	A	
	= 20	0ct. 1–14	M-F-020-O1-R	A	
20	=20 Closed to hunting 1/4 mile from the high waterline at Brainard Lake until the USFS gate closes.				
25	25, 26, 231	0ct. 1–14	M-F-025-O1-R	Α	
28	28	0ct. 1–14	M-F-028-O1-R	А	
	■29	0ct. 1–14	M-F-029-O1-R	Α	
29	-29 Closed to hunting at Brainard Lake until	g 1/4 mile from the l the USFS gate close	nigh waterline s.		
36	36	0ct. 1–14	M-F-036-O1-R	А	
37	37, 371	0ct. 1–14	M-F-037-O1-R	А	
	38	0ct. 1–14	M-F-038-O1-R	A	
38	■38 E of Peak-to-Peak Hwy.	Oct. 15–19 Oct. 29–Nov. 6 Nov. 12–18 Nov. 23–27	M-F-038-L1-R	A	
	-38 Landowner pern Most land is private.	nission is advisable b	efore applying.		
39	= 39, = 46	0ct. 1–14	M-F-039-O1-R	Α	
22	=39, 46 See "Land Cl	osures & Use Restrict	ions," page 68.		
41	41, 42, 421	Oct. 15–19 Oct. 29–Nov. 6 Nov. 12–18 Nov. 23–27	M-F-041-L1-R	A	

ARCHERY, MUZZLELOADER, RIFLE --- RESIDENT

COW ONLY — These are NOT season choice licenses ARCHERY UNIT VALID GMUs DATES HUNT CODE LIST 47 47, 444, 471 Sept. 10-30 M-F-047-O1-A А Sept. 10-30 49, **=**500 M-F-049-O1-A Α 49 500 See "Land Closures & Use Restrictions," page 68. M-F-050-O1-A NEW 50, =501 Sept. 10-30 А 50 **•501** See "Land Closures & Use Restrictions," page 68. NEW 51, 59, 511, 581 Sept. 10–30 M-F-051-O1-A A 51 52 52, 411, 521 M-F-052-O1-A Sept. 10-30 А NEW 55 Sept. 10-30 M-F-055-O1-A A 55 66 66 Sept. 10-30 M-F-066-O1-A А 67 67 Sept. 10-30 M-F-067-O1-A А 76 Sept. 10-30 M-F-076-O1-A А 76, 77, 751 76 Weminuche Wilder-Sept. 10-30 M-F-076-S1-A А ness only Sept. 10-30 161 161 M-F-161-O1-A А **171** Sept. 10-30 M-F-171-O1-A А 171 **171** Except within 1/4 mile of Hwy. 14 in Jackson Co. from Cameron Pass W to USFS 740 at Gould. 7, 8, 191 Except within a 1/4 Sept. 10-30 M-F-007-O1-A А mile of Hwy. 14 191 191 Except within a 1/4 Sept. 10-30 M-F-191-O1-A А mile of Hwy. 14 361 361 Sept. 10-30 M-F-361-O1-A А

ses.				
	MUZ	ZLELOADER		
UNIT	VALID GMUs	DATES	HUNT CODE	LIST
47	47, 444, 471	Sept. 10—18	M-F-047-O1-M	А
49	49, = 500	Sept. 10—18	M-F-049-O1-M	А
49	=500 See "Land Closure	es & Use Restrictions	," page 68.	
50	NEW 50, =501	Sept. 10—18	M-F-050-O1-M	А
50	=501 See "Land Closure	es & Use Restrictions	," page 68.	
NEW 51	51, 59, 511, 581	Sept. 10–18	M-F-051-O1-M	A
52	52, 411, 521	Sept. 10—18	M-F-052-O1-M	А
NEW 55	55	Sept. 10–18	M-F-055-O1-M	A
66	66	Sept. 10—18	M-F-066-O1-M	A
67	67	Sept. 10—18	M-F-067-O1-M	A
	76	Sept. 10—18	M-F-076-O1-M	А
76	76, 77, 751 Weminuche Wilder- ness only	Sept. 10—18	M-F-076-S1-M	A
161	161	Sept. 10—18	M-F-161-O1-M	A
	= 171	Sept. 10—18	M-F-171-O1-M	А
171	171 Except within 1/4 from Cameron Pass W	4 mile of Hwy. 14 in to USFS 740 at Goul	Jackson Co. d.	
191	7, 8, 191 Except within a 1/4 mile of Hwy. 14	Sept. 10–18	M-F-007-O1-M	A
171	191 Except within a 1/4 mile of Hwy. 14	Sept. 10–18	M-F-191-O1-M	A
361	361	Sept. 10—18	M-F-361-O1-M	А

RIFLE						
UNIT	VALID GMUs	DATES	HUNT CODE	LIST		
43	43	0ct. 1–14	M-F-043-O1-R	А		
47	47, 444, 471	0ct. 1–14	M-F-047-O1-R	A		
49	49, = 500	0ct. 1–14	M-F-049-O1-R	Α		
	=500 See "Land Closu	:	:			
50	NEW 50, =501	0ct. 1–14	M-F-050-O1-R	A		
NEW 51	501 See "Land Closu" 51, 59, 511, 581	0ct. 1–14	s, paye os. M-F-051-O1-R	A		
52	52, 411, 521	Oct. 15–19 Oct. 29–Nov. 6 Nov. 12–18 Nov. 23–27	M-F-052-L1-R	A		
NEW 55	55	0ct. 1–14	M-F-055-O1-R	A		
66	66	0ct. 1–14	M-F-066-O1-R	A		
67	67	0ct. 1–14	M-F-067-O1-R	Α		
	76	0ct. 1–14	M-F-076-O1-R	A		
76	76, 77, 751 Weminuche Wilder- ness only	0ct. 1–14	M-F-076-S1-R	A		
161	161	0ct. 1–14	M-F-161-O1-R	A		
	= 171	0ct. 1–14	M-F-171-O1-R	A		
171	•171 Except within 1, from Cameron Pass W	/4 mile of Hwy. 14 i to USFS 740 at Gou	n Jackson Co. Id.			
191	7, 8, 191 Except within a 1/4 mile of Hwy. 14	0ct. 1–14	M-F-007-O1-R	A		
ופו	191 Except within a 1/4 mile of Hwy. 14	0ct. 1–14	M-F-191-O1-R	A		
361	361	0ct. 1–14	M-F-361-O1-R	А		

ARCHERY, MUZZLELOADER, RIFLE — NONRESIDENT

COW ONLY — These are NOT season choice licenses.

ARCHERY						
UNIT	VALID GMUs	DATES	HUNT CODE	LIST		
	= 6	Sept. 10–30	M-F-006-O1-A	А		
6	6 •6 Except within 1/4 mile of Hwy. 14 in Jackson Co. from Cameron Pass W to USFS 740 at Gould.					
7	7, 8, 191 Except within a 1/4 mile of Hwy. 14	Sept. 10—30	M-F-007-O1-A	A		
NEW 12	12, 23, 24	Sept. 10–30	M-F-012-O1-A	A		
14	14	Sept. 10–30	M-F-014-O1-A	A		
15	15, 27	Sept. 10–30	M-F-015-O1-A	Α		
17	17	Sept. 10–30	M-F-017-O1-A	А		
18	18, 181	Sept. 10–30	M-F-018-O1-A	Α		
28	28	Sept. 10-30	M-F-028-O1-A	А		
	= 29	Sept. 10–30	M-F-029-O1-A	А		
29	=29 Closed to hunting 1/4 mile from the high waterline at Brainard Lake until the USFS gate closes.					
37	37, 371	Sept. 10–30	M-F-037-O1-A	A		
38	38	Sept. 10–30	M-F-038-O1-A	A		
41	41, 42, 421	Sept. 10–30	M-F-041-O1-A	A		
49	49, =500	Sept. 10–30	M-F-049-O1-A	A		
49	= 500 See "Land Closures &	Use Restrictions,"	page 68.			
52	52, 411, 521	Sept. 10–30	M-F-052-O1-A	A		
	171	Sept. 10–30	M-F-171-O1-A	A		
171	•171 Except within 1/4 mi from Cameron Pass W to US	le of Hwy. 14 in Jo SFS 740 at Gould.	ackson Co.			

MUZZLELOADER							
UNIT	VALID GMUs	DATES	HUNT CODE	LIST			
	=6	Sept. 10–18	M-F-006-O1-M	А			
6	■6 Except within 1/4 mile of Hwy. 14 in Jackson Co. from Cameron Pass W to USFS 740 at Gould.						
7	7, 8, 191 Except within a 1/4 mile of Hwy. 14	Sept. 10—18	M-F-007-O1-M	A			
NEW 12	12, 23, 24	Sept. 10–18	M-F-012-O1-M	A			
14	14	Sept. 10–18	M-F-014-O1-M	A			
15	15, 27	Sept. 10–18	M-F-015-O1-M	А			
17	17	Sept. 10–18	M-F-017-O1-M	А			
18	18, 181	Sept. 10–18	M-F-018-O1-M	А			
28	28	Sept. 10–18	M-F-028-O1-M	А			
	= 29	Sept. 10–18	M-F-029-O1-M	А			
29	•29 Closed to hunting 1/4 mile from the high waterline at Brainard Lake until the USFS gate closes.						
37	37, 371	Sept. 10–18	M-F-037-O1-M	A			
38	38	Sept. 10–18	M-F-038-O1-M	А			
41	41, 42, 421	Sept. 10–18	M-F-041-O1-M	А			
49	49, = 500	Sept. 10–18	M-F-049-O1-M	Α			
47	= 500 See "Land Closures &	Use Restrictions,	" page 68.				
52	52, 411, 521	Sept. 10–18	M-F-052-O1-M	A			
	• 171	Sept. 10–18	M-F-171-O1-M	A			
171	171 Except within 1/4 mi from Cameron Pass W to U	ile of Hwy. 14 in J SFS 740 at Gould	lackson Co.				

RIFLE						
UNIT	VALID GMUs	DATES	HUNT CODE	LIST		
	= 6	0ct. 1–14	M-F-006-O1-R	А		
6	■6 Except within 1/4 mile from Cameron Pass W to U	of Hwy. 14 in Jaci SFS 740 at Gould	kson Co.			
7	7, 8, 191 Except within a 1/4 mile of Hwy. 14	0ct. 1–14	M-F-007-O1-R	A		
NEW 12	12, 23, 24	0ct. 1–14	M-F-012-O1-R	A		
14	14	0ct. 1–14	M-F-014-O1-R	A		
15	15, 27	0ct. 1–14	M-F-015-O1-R	А		
17	17	0ct. 1–14	M-F-017-O1-R	А		
18	18, 181	0ct. 1–14	M-F-018-O1-R	А		
28	28	0ct. 1–14	M-F-028-O1-R	A		
	= 29	0ct. 1–14	M-F-029-O1-R	Α		
29 -29 Closed to hunting 1/4 mile from the high waterline at Brainard Lake until the USFS gate closes.						
37	37, 371	0ct. 1–14	M-F-037-O1-R	A		
38	38	0ct. 1–14	M-F-038-O1-R	А		
41	41, 42, 421	Oct. 15–19 Oct. 29–Nov. 6 Nov. 12–18 Nov. 23–27	M-F-041-L1-R	A		
49	49, =500	0ct. 1–14	M-F-049-O1-R	А		
47	• 500 See "Land Closures & Use Restrictions," page 68.					
52	52, 411, 521	Oct. 15–19 Oct. 29–Nov. 6 Nov. 12–18 Nov. 23–27	M-F-052-L1-R	A		
	• 171	0ct. 1–14	M-F-171-O1-R	A		
171	•171 Except within 1/4 m from Cameron Pass W to U	 171 Oct. 1–14 MIP-171-OT-K 171 Except within 1/4 mile of Hwy. 14 in Jackson Co. from Cameron Pass W to USFS 740 at Gould. 				

SEASON CHOICE LIMITED LICENSES

Hunt all seasons until you fill your bull or either-sex moose license!

- ► Season choice licenses are available to residents and nonresidents for hunting moose in the units specified in the tables below.
- ► You may use these licenses to hunt in any or all of the seasons in the specified units until your tag is filled: archery, muzzleloader and/or rifle seasons.
- ► You **MUST** use the correct method of take and follow the dates for each season. All other season restrictions also apply.

RIFLE DATES

MUZZLE-

LOADER DATES

SEASON CHOICE — RESIDENT

BULL & EITHER-SEX ONLY — These licenses are season choice **ONLY**.

Licenses valid during archery, muzzleloader and/or rifle seasons until filled. Hunters must follow all season restrictions, including season dates and manner-of-take restrictions.

VALID GMUs

41 42 52

ARCHERY

DATES

VALID GMUs	ARCHERY DATES	MUZZLE- Loader Dates	RIFLE DATES	SEX	HUNT CODE	LIST
1, 201	Sept. 10–30	Sept. 10—18	0ct. 1–14	Either	M-E-001-O1-X	A
<mark>NEW</mark> 4, 5, 14	Sept. 10–30	Sept. 10–18	0ct. 1–14	Bull	M-M-004-O1-X	A
6	Sept. 10—30	Sept. 10—18	0ct. 1–14	Bull	M-M-006-O1-X	A
Except within 1,	/4 mile of Hwy. 14 ii	n Jackson Co. from C	ameron Pass W to U.	SFS 740 a	t Gould.	
7, 8, 191	Sept. 10—30	Sept. 10—18	0ct. 1–14	Bull	M-M-007-O1-X	А
Except within a 1/4 mile of Hwy. 14						
12, 23, 24	Sept. 10—30	Sept. 10—18	0ct. 1–14	Bull	M-M-012-O1-X	A
15, 27	Sept. 10—30	Sept. 10—18	0ct. 1–14	Bull	M-M-015-O1-X	A
16	Sept. 10—30	Sept. 10—18	0ct. 1–14	Bull	M-M-016-O1-X	A
17	Sept. 10—30	Sept. 10—18	0ct. 1–14	Bull	M-M-017-O1-X	А
18, 181	Sept. 10–30	Sept. 10—18	0ct. 1–14	Bull	M-M-018-O1-X	A
18	Sept. 10—30	Sept. 10—18	0ct. 1–14	Bull	M-M-018-S1-X	A
Hunting only in Fork of Troubles	area bounded on N	by Continental Divia divide between Corr		ween Will	low Creek and East k drainages; on S by	
19	Sept. 10—30	Sept. 10—18	0ct. 1–14	Bull	M-M-019-O1-X	A
Except within a	1/4 mile of Hwy 14	4	-			
20, 29	Sept. 10—30	Sept. 10—18	0ct. 1–14	Bull	M-M-020-O1-X	A
Closed to huntir	ng 1/4 mile from the	high waterline at Bi	rainard Lake until th	e USFS ga	te closes.	
25, 26, 231	Sept. 10–30	Sept. 10—18	0ct. 1–14	Bull	M-M-025-O1-X	A
28	Sept. 10—30	Sept. 10—18	0ct. 1–14	Bull	M-M-028-O1-X	A
36	Sept. 10—30	Sept. 10—18	0ct. 1–14	Bull	M-M-036-O1-X	A
37, 371	Sept. 10—30	Sept. 10–18	0ct. 1–14	Bull	M-M-037-O1-X	A
38	Sept. 10—30	Sept. 10–18	0ct. 1–14	Bull	M-M-038-O1-X	A
39,46	Sept. 10—30	Sept. 10—18	0ct. 1–14	Bull	M-M-039-O1-X	Α

41, 42, 52, 411, 421, 521	Sept. 10—30	Sept. 10—18	0ct. 1–14	Bull	M-M-041-O1-X	A
43	Sept. 10—30	Sept. 10–18	0ct. 1–14	Bull	M-M-043-O1-X	A
44, 45	Sept. 10—30	Sept. 10—18	0ct. 1–14	Bull	M-M-044-O1-X	Α
47, 444, 471	Sept. 10—30	Sept. 10—18	0ct. 1–14	Bull	M-M-047-O1-X	A
48, 481	Sept. 10—30	Sept. 10—18	0ct. 1–14	Bull	M-M-048-O1-X	Α
49, =500	Sept. 10—30	Sept. 10—18	0ct. 1–14	Bull	M-M-049-O1-X	Α
-500 See "Land Closures & Use Restrictions," page 68.						
NEW 50, =501	Sept. 10—30	Sept. 10—18	0ct. 1–14	Bull	M-M-050-O1-X	A
=501 See "Land	l Closures & Use Rest	rictions," page 68.				
NEW 51, 59, 511, 581	Sept. 10–30	Sept. 10–18	0ct. 1–14	Bull	M-M-051-O1-X	A
53, 54, 63	Sept. 10—30	Sept. 10—18	0ct. 1–14	Bull	M-M-053-O1-X	Α
55, 551	Sept. 10—30	Sept. 10—18	0ct. 1–14	Bull	M-M-055-O1-X	А
56, 561	Sept. 10—30	Sept. 10—18	0ct. 1–14	Bull	M-M-056-O1-X	А
65	Sept. 10—30	Sept. 10—18	0ct. 1–14	Either	M-E-065-O1-X	A
66	Sept. 10—30	Sept. 10—18	0ct. 1–14	Bull	M-M-066-O1-X	Α
67	Sept. 10—30	Sept. 10—18	0ct. 1–14	Bull	M-M-067-O1-X	A
68, 79, 681	Sept. 10—30	Sept. 10—18	0ct. 1–14	Bull	M-M-068-O1-X	A
74, 75	Sept. 10—30	Sept. 10—18	0ct. 1–14	Bull	M-M-074-O1-X	A
76	Sept. 10—30	Sept. 10—18	0ct. 1–14	Bull	M-M-076-O1-X	A
76, 77, 751	Sept. 10—30	Sept. 10—18	0ct. 1–14	Bull	M-M-076-S1-X	Α
Weminuche Wi	lderness only			,		
161	Sept. 10—30	Sept. 10—18	0ct. 1–14	Bull	M-M-161-O1-X	A
171	Sept. 10—30	Sept. 10—18	0ct. 1–14	Bull	M-M-171-O1-X	А
Except within 1,	/4 mile of Hwy. 14 ir	n Jackson Co. from Co	ameron Pass W to U	SFS 740 a	t Gould.	
361	Sept. 10–30	Sept. 10–18	0ct. 1–14	Bull	M-M-361-O1-X	Α

SEASON CHOICE — NONRESIDENT

BULL & EITHER-SEX ONLY — These licenses are season choice ONLY.

Licenses valid during archery, muzzleloader and/or rifle seasons until filled. Hunters must follow all season restrictions, including season dates and manner-of-take restrictions.

VALID GMUs	ARCHERY DATES	MUZZLE- LOADER DATES	RIFLE DATES	SEX	HUNT CODE	LIST
NEW 4, 5, 14	Sept. 10–30	Sept. 10–18	0ct. 1–14	Bull	M-M-004-O1-X	A
6	Sept. 10–30	Sept. 10–18	0ct. 1–14	Bull	M-M-006-O1-X	Α
Except within 1/4 mile of Hwy. 14 in Jackson Co. from Cameron Pass W to USFS 740 at Gould.						
7, 8, 181	Sept. 10–30	Sept. 10–18	0ct. 1–14	Bull	M-M-007-O1-X	Α
Except within a	Except within a 1/4 mile of Hwy. 14					
12, 23, 24	Sept. 10–30	Sept. 10—18	0ct. 1–14	Bull	M-M-012-O1-X	Α
15, 27	Sept. 10–30	Sept. 10–18	0ct. 1–14	Bull	M-M-015-O1-X	Α
17	Sept. 10–30	Sept. 10–18	0ct. 1–14	Bull	M-M-017-O1-X	А
18, 181	Sept. 10–30	Sept. 10–18	0ct. 1–14	Bull	M-M-018-O1-X	А
28	Sept. 10–30	Sept. 10–18	0ct. 1–14	Bull	M-M-028-O1-X	Α

VALID GMUs	ARCHERY DATES	MUZZLE- LOADER DATES	RIFLE DATES	SEX	HUNT CODE	LIST
37, 371	Sept. 10–30	Sept. 10–18	0ct. 1–14	Bull	M-M-037-O1-X	А
41, 42, 52, 411, 421, 521	Sept. 10–30	Sept. 10–18	0ct. 1–14	Bull	M-M-041-O1-X	A
49, =500	Sept. 10–30	Sept. 10–18	0ct. 1–14	Bull	M-M-049-O1-X	Α
=500 See "Lan	d Closures & Use Rest	trictions," page 68.				
76	Sept. 10–30	Sept. 10–18	0ct. 1–14	Bull	M-M-076-O1-X	Α
76, 77, 751	Sept. 10–30	Sept. 10–18	0ct. 1–14	Bull	M-M-076-S1-X	А
Weminuche Wilderness only						
171	Sept. 10–30	Sept. 10–18	0ct. 1–14	Bull	M-M-171-O1-X	Α
Except within 1	– /4 mile of Hwy. 14 i	n Jackson Co. from C	ameron Pass W to U	SFS 740 a	t Gould.	

HUNT CODE

BEAR

ATTENTION HUNTERS: MOST LAND IS PRIVATE IN UNITS EAST OF I-25. Landowner permission is advisable before applying for hunts in these units.

Such units include: 107, 114, 115 and 121.

Black bear © Wayne D. Lewis, CPW

BEAR SEASON DATES

► ARCHERY (over-the-counter and/or limited)	SEPT. 2–30
MUZZLELOADER (over-the-counter and/or limited)	SEPT. 10–18
► SEPT. RIFLE (limited)	SEPT. 2–30*
► RIFLE (over-the-counter and/or limited)	1 st season: OCT. 15–19 2 nd season: OCT. 29–NOV. 6 3 rd season: NOV. 12–18 4 th season: NOV. 23–27
PRIVATE-LAND-ONLY RIFLE (over-the-counter)	SEPT. 2–NOV. 27*
	*unless otherwise noted in the brochure tables

NEED TO KNOW

▶ NEW NEW OVER-THE-COUNTER PRIVATE-LAND-ONLY RIFLE BEAR HUNTS FOR UNITS 4, 5, 12, 13, 14, 23, 24, 33, 214 & 441: See page 67.

► LOOK FOR THE BEAR PAW SYMBOL TO GET AN ADD-ON OVER-THE-COUNTER ARCHERY OR MUZZLELOADER BEAR LICENSE!



Some archery and muzzleloader bear licenses are available in unlimited numbers as "add-on" licenses only: You can add on one of these bear licenses if you have a deer or elk license for the same method of take and at least one unit overlaps. Check the archery and

muzzleloader hunt code tables for deer (*pages 23–26*) and elk (*pages 42–44*), and the OTC archery maps for elk (*pages 38–39*) for the available add-on OTC bear license hunts.

Note that for some unit groupings, not every unit is valid for adding on an OTC bear license. Check the unit information in the tables carefully! *Also see page 66 of this section*. Go to **cpw.state**. **co.us/bearhunts** and check out the full list of every available bear hunt broken out by unit and hunt code to help find your ideal hunt.

BEAR-SPECIFIC HUNTING LAWS

- ► INSIDE DENS: Hunting, harvesting or harassing bears inside their dens is prohibited.
- ► **CUBS:** Black bears accompanied by one or more cubs cannot be killed. Cubs (bears younger than one year old) cannot be killed.
- ▶ **HIDES:** Having a carcass, hide, skull, claws or parts of bears without a valid hunting license or unless authorized by CPW is illegal. It is also illegal to sell, trade, barter or offer to sell, trade or barter bear gall bladders or edible portions of bears.
- ► **CARCASS TAGS:** See page 16 for detailed instructions on when to detach your tag and how to transport your harvest.
- ► See pages 14–16 for important additional hunting laws.

PREFERENCE POINTS

To apply for a point, enter **B-P-999-99-P** as your first-choice hunt code on your primary draw application.

You can gain a preference point as a first choice on your primary draw application to use another year. You can use your second through fourth choices on the same application to apply for a license. You may only submit one application per species, per draw, per year. Note that the secondary draw does not gain or use preference points.

All big game species, except for moose, Rocky Mountain bighorn sheep and mountain goat, do not have a preference point fee. The application fee, \$10.59 Habitat Stamp and qualifying license are nonrefundable. *See "Preference Points" on page 9.* **62**

LIST A, B & C: GET MORE THAN ONE BEAR LICENSE

All big-game hunting licenses are either List A, B or C, as indicated in the last column of the hunt code tables *(see table example below)*. The List types exist so that you know if you can get more than one license for the same species:

- List A: You can only get ONE List A license = A
- List B: If a hunt is List B, you can get up to TWO licenses: one List A license and one List B license, or two List B licenses = A+B or B+B
- List C: If a hunt is List C, you can get ANY number of List C licenses, as well as one List A license and one List B license, or two List B licenses = A+B+C+C+C, etc. or B+B+C+C+C, etc.

See below for your options of getting more than one bear license!

SEASO	N DATES: See hu	int code table be	low. — SEX: E	ither
UNIT	VALID GMUs	HUNT CODE	HUNT COD	LIS
-		Sept. 2–30	B-E-001-O1-R	B
1	1	Oct. 15–19 Oct. 29–Nov. 6 Nov. 12–18 Nov. 23–27	B-E-001-05-R	B
		Sept. 2–30	B-E-002-O1-R	В

Sample rifle bear table, page 64

ATTENTION: You may submit **ONLY ONE** application for **EACH SPECIES**, **PER DRAW**, **PER YEAR**. Additional licenses for the same species must be obtained as leftovers, over the counter or special licenses issued by CPW.

GET 1 LICENSE LIST A	A	► Check the hunt tables for List A licenses.
GET UP TO 2 LIST B	A+B or B+B	 Some private-land-only licenses NEW Ranching for Wildlife licenses not included Check the hunt tables for List B licenses.
GET ANY NUMBER LIST C IN ADDITION TO ANY LIST A OR B LICENSES	A+B+C+C/ B+B+C+C	 Some private-land-only licenses Over-the-counter licenses for hunt code B-E-087-U6-R Game-damage, population-management or disease-management licenses Ranching for Wildlife licenses held for youths or hunters with mobility impairments One TIPs reward program license a year Check the hunt tables for List C licenses.

HOW TO GET THEM:

- ► LIST A & B: You may purchase ONE List A and ONE List B license per year, OR TWO List B licenses per year. These licenses are available through the primary draw, secondary draw, as leftover licenses and over-the-counter as available.
- ► LIST C: You may purchase as many List C licenses per year that you'd like, in addition to any other licenses you hold. These are available through the primary draw, secondary draw, as leftover licenses and over-the-counter as available.
- ► **EXAMPLE:** If you get a List B license in the primary draw, you can get either a List A or List B license in the secondary draw, and multiple List C licenses as leftover or over-the-counter licenses.
- OVER-THE-COUNTER: Sold at sales agents, CPW locations and online for rifle, archery and muzzleloader seasons. OTC archery and muzzleloader bear licenses are add-on only licenses. See page 66 for details.

MANDATORY BEAR INSPECTIONS & SEALS

Hunters must **personally present their bear** to any CPW office (*see inside front cover*) during normal business hours, or by appointment with a CPW officer, for a free inspection, check report and sealing within five working days after harvest.

Bear heads and hides must be unfrozen when presented for inspection. Seals must be attached to the hide until tanned. Meat needs to be prepared for human consumption.

At inspection, CPW is authorized to extract and keep a premolar tooth. If the head and hide are frozen, CPW may keep them long enough to thaw so that a tooth can be removed. Hunters can help by making sure the jaw is propped open with a stick before rigor mortis sets in.

Bears cannot be taken out of Colorado until hide and skull are inspected and sealed. Having a bear hide without a seal after the five-day period is illegal, and the hide becomes state property.

To transport a bear or parts to a foreign country, you must first obtain CITES documents. Contact the U.S. Fish and Wildlife Service, 303-342-7430. Do not call the U.S Fish and Wildlife Service about inspections or seals for bears.

MULTIPLE OPTIONS FOR HUNTING BEAR!

There are multiple ways to get a license and hunt bear in Colorado. For example: Hunter A: Hunter A only likes to hunt bear, so hunter A would need to:

- Apply for a limited archery, muzzleloader or rifle bear license from the hunt code tables on pages 63–65. And/or:
- Buy an over-the-counter rifle bear license when OTC licenses go on sale Aug. 2 at 9 a.m. (hunt code tables on page 67).

Hunter B: Hunter B is planning to draw a deer or elk license, so hunter B has two options:
 1. Also apply for a limited archery, muzzleloader or rifle bear license.

2. Wait to see if they are awarded an archery or muzzleloader deer or elk license, and then add on an over-the-counter bear license of the same method of take that matches at least one of the same units when OTC licenses go on sale.

Hunter C: Hunter C does not participate in the draw, but purchases an over-the-counter archery elk license every year. Hunter C will wait until over-the-counter licenses go on sale, purchase an OTC archery elk license, and then add on an OTC archery bear license that matches at least one of the same units. There are no OTC archery deer licenses or OTC muzzleloader licenses for any species available.

LIMITED LICENSES

RANCHING FOR WILDLIFE — LIMITED LICENSES	UNIT	DATES	SEX	HUNT CODE	LIST
	BUFFALO HORN RANCH 11, 211	Sept. 28–0ct. 11	Either	B-E-011-W1-R	A
COLORADO RESIDENTS ONLY. Hunting rules differ for every ranch. All legal methods of take are permitted, except when specifically restricted.	TWIN PEAKS RANCH 85	0ct. 17–30	Either	B-E-085-W1-R	A
Read ranch rules at cpw.state.co.us/rfw before applying.	TWIN PEAKS RANCH 85 youth only	0ct. 17–30	Either	B-E-085-W2-R	A

ARCHERY — LIMITED LICENSES

SEASON DATES: Sept. 2–30 — SEX: Either				
UNIT	VALID GMUs	HUNT CODE	LIST	
1	1	B-E-001-O1-A	В	
2	2	B-E-002-O1-A	В	
3	3, 11, 211, 301	B-E-003-O1-A	В	
4	4, 5, 6, 14, 16, 17, 161, 171, 214, 441	B-E-004-01-A	В	
5	see unit 4			
6	see unit 4			
7	7, 8, 9, 19, 191	B-E-007-O1-A	A	
8	see unit 7			
9	see unit 7			
10	10	B-E-010-O1-A	В	
11	see unit 3			
12	12, 13, 23, 24,	B-E-012-O1-A	В	
13	see unit 12			
14	see unit 4			
15	15, 18, 27, 28, 37, 181, 371	B-E-015-O1-A	A	
16	see unit 4			
17	see unit 4			
18	see unit 15			
19	see unit 7			
20	20, 29, 38	B-E-020-O1-A	A	
21	21, 22, 30, 31, 32	B-E-021-O1-A	В	
22	see unit 21			
23	see unit 12			
24	see unit 12			
25	see unit 12			
26	see unit 12			
27	see unit 15			
28	see unit 15			
29	see unit 20			
30	see unit 21			
31	see unit 21			
32	see unit 21			
33	see unit 12			
34	34	B-E-034-O1-A	В	
35	35, 36, 44, 45,	B-E-035-O1-A	В	
26	361, 444			
36	see unit 35			

			_	
UNIT	VALID GMUs	HUNT CODE	LIST	
37	see unit 15			
38	see unit 20			
39	 39, =46, 51, 391, 461 39, 46 See "Land Restrictions," page 6 	B-E-039-O1-A Closures & Use	В	
40=	40 •40 Landowner per advisable before a land is private.	B-E-040-O1-A ermission is	В	
41	41, 42, 52, 411, 421, 521	B-E-041-O1-A	В	
42	see unit 41			
43	 43 B-E-043-O1-A 43 B-E-043-O1-A 43 Hunting area boundaries: N and W of Capitol Creek and Capitol Peak; W and S of the Elk Mountains ridgeline between Capitol Peak and Snowmass Mountain; W of Pitkin- Gunnison Co. lines. 43 Advance reservation camping permit required for some areas in the Maroon Bells-Snowmass Wilderness. More information: fs.usda.gov/ whiteriver 43, 47, 471 B-E-047-O1-A 43 Hunting area boundaries: S and E of Capitol Creek and Capitol Peak; E and N of the Elk Mountains ridgeline between Capitol Peak and Snowmass Mountain; E of Pitkin- Gunnison Co. lines. 43 Advance reservation camping permit required for some areas in the Maroon Bells-Snowmass Wilderness. 			
44	see unit 35			
45	see unit 35			
46	see unit 39			
47	see unit 43			
48	48, 49, 56, 57, 481, 561	B-E-048-O1-A	В	
49	see unit 48			
50	50, = 500, = 501 =500, 501 See "La Restrictions," page 6	B-E-050-O1-A nd Closures & Use 58.	В	

UNIT	VALID GMUs	HUNT CODE	LIST
51	see unit 39		
52	see unit 41	D E 053 04 A	
53	53, 63		B
54	54, 55, 551	B-E-054-O1-A	A
55	see unit 54		
56	see unit 48		
57	see unit 48		
58	58, 581	B-E-058-O1-A	В
59	59, 511, 591	B-E-059-O1-A	В
60	60,70	B-E-060-O1-A	В
61	61	B-E-061-O1-A	В
62	62, 64, 65	B-E-062-O1-A	В
63	see unit 53		
64	see unit 62		
65	see unit 62		
66	66, 67	B-E-066-O1-A	Α
67	see unit 66		
68	68, 76, 79, 80, 81, 681, 682, 791	B-E-068-O1-A	A
69	69, 84, 691	B-E-069-O1-A	Α
70	see unit 60		
71	71, 72, 73, 74, 711, 741	B-E-071-O1-A	В
72	see unit 71		
73	see unit 71		
74	see unit 71		
75	75, 77, 78, 751, 771	B-E-075-O1-A	В
76	see unit 68		
77	see unit 75		
78	see unit 75		
79	see unit 68		
80	see unit 68		
81	see unit 68		
82	82, 86, 861	B-E-082-O1-A	A
	83, 85, 140, 851	5 2 002 OT N	
83	Except Bosque del Oso SWA	B-E-083-O1-A	A
84	see unit 69		
85	see unit 83		
86	see unit 82		
131	see unit 12		
140	see unit 83		

UNIT	VALID GMUs	HUNT CODE	LIST
161	see unit 4		
171	see unit 4		
181	see unit 15		
191	see unit 7		
201	201	B-E-201-O1-A	В
211	see unit 3		
214	see unit 4		
231	see unit 12		
301	see unit 3		
361	see unit 35		
371	see unit 15		
391	see unit 39		
411	see unit 41		
421	see unit 41		
441	see unit 4		
444	see unit 35		
461	see unit 39		
471	see unit 43		
481	see unit 48		
500	see unit 50		
501	see unit 50		
511	see unit 59		
521	see unit 41		
551	see unit 54		
561	see unit 48		
581	see unit 58		
591	see unit 59		
681	see unit 68		
682	see unit 68		
691	see unit 69		
711	see unit 71		
741	see unit 71		
751	see unit 75		
771	see unit 75		
791	see unit 68		
	83, 85, 140, 851		
	Except Bosque del	B-E-083-O1-A	А
851	Oso SWA		
100	851		
	Bosque del Oso	B-E-851-O1-A	Α
	SWA only		
861	see unit 82		

MUZZLELOADER — LIMITED LICENSES

			5 4-1
SEASO	N DATES: Sept.	10–18 — Sex	: Either
UNIT	VALID GMUs	HUNT CODE	LIST
1	1	B-E-001-O1-M	В
2	2	B-E-002-O1-M	В
3	3, 11, 211, 301	B-E-003-O1-M	В
4	4, 5, 6, 14, 16, 17, 161, 171, 214, 441	B-E-004-O1-M	В
5	see unit 4	-	
6	see unit 4	-	
7	7, 8, 9, 19, 191	B-E-007-O1-M	A
8	see unit 7	-	
9	see unit 7		
10	10	B-E-010-O1-M	В
11	see unit 3	-	
12	12, 13, 23, 24, 25, 26, 33, 131, 231	B-E-012-O1-M	В
13	see unit 12	-	
14	see unit 4	•	
15	15, 18, 27, 28, 37, 181, 371	B-E-015-O1-M	A
16	see unit 4		
17	see unit 4		
18	see unit 15		
19	see unit 7		
20	20, 29, 38	B-E-020-O1-M	A
21	21, 22, 30, 31, 32	B-E-021-O1-M	В
22	see unit 21		
23	see unit 12	-	
24	see unit 12	-	
25	see unit 12		
26	see unit 12		
27	see unit 15		
28	see unit 15		
29	see unit 20		
30	see unit 21	•	
31	see unit 21	•	
32	see unit 21		
33	see unit 12		
34	34	B-E-034-O1-M	В
35	35, 36, 44, 45, 361, 444	B-E-035-O1-M	В
36	see unit 35	-	

UNIT	VALID GMUs	HUNT CODE	LIST		
37	see unit 15				
38	see unit 20				
39	■39, ■46, 51, 391, 461	B-E-039-O1-M	В		
	•39, 46 See "Land Restrictions," page				
	40	B-E-040-O1-M	В		
40	•40 Landowner p advisable before a land is private.	ermission is pplying. Most			
41	41, 42, 52, 411, 421, 521	B-E-041-O1-M	В		
42	see unit 41				
	= 43	B-E-043-O1-M	В		
	-43 Hunting area N and W of Capitol Peak; W and S of th ridgeline between Snowmass Mounto Gunnison Co. lines.				
	•43 Advance reservation camping permit required for some areas in the Maroon Bells-Snowmass Wilder- ness. More information: fs.usda. gov/whiteriver				
43	4 3, 47, 471	B-E-047-O1-M	В		
	-43 Hunting area S and E of Capitol C Peak; E and N of th ridgeline between Snowmass Mounto Gunnison Co. lines.				
	=43 Advance reser permit required for the Maroon Bells-S ness. More informa gov/whiteriv				
44	see unit 35				
45	see unit 35				
46	see unit 39				
47	see unit 43				
48	48, 49, 56, 57, 481, 561	B-E-048-O1-M	В		
49	see unit 48				
	50, =500, =501	B-E-050-O1-M	В		
50	=500, 501 See "La Restrictions," page	nd Closures & Use 68.			
51	see unit 39				
52	see unit 41				

UNIT	VALID GMUs	HUNT CODE	LIST
53	53, 63	B-E-053-O1-M	В
54	54, 55, 551	B-E-054-O1-M	A
55	see unit 54		
56	see unit 48		
57	see unit 48		
58	58, 581	B-E-058-O1-M	В
59	59, 511, 591	B-E-059-O1-M	В
60	60, 70	B-E-060-O1-M	В
61	61	B-E-061-O1-M	В
62	62, 64, 65	B-E-062-O1-M	В
63	see unit 53		
64	see unit 62		
65	see unit 62		
66	66, 67	B-E-066-O1-M	A
67	see unit 66		
68	68, 76, 79, 80, 81, 681, 682, 791	B-E-068-O1-M	A
69	69, 84, 691	B-E-069-O1-M	Α
70	see unit 60	-	
71	71, 72, 73, 74, 711, 741	B-E-071-O1-M	В
72	see unit 71		
73	see unit 71		
74	see unit 71		
75	75, 77, 78, 751, 771	B-E-075-O1-M	В
76	see unit 68		
77	see unit 75		
78	see unit 75		
79	see unit 68		
80	see unit 68		
81	see unit 68	-	
82	82, 86, 861	B-E-082-O1-M	A
83	83, 85, 140, 851 Except Bosque del Oso SWA	B-E-083-O1-M	A
84	see unit 69		
85	see unit 83		
86	see unit 82		
131	see unit 12		
140	see unit 83		

UNIT	VALID GMUs	HUNT CODE	LIST			
161	see unit 4					
171	see unit 4					
181	see unit 15					
191	see unit 7					
201	201	B-E-201-O1-M	В			
211	see unit 3	-				
214	see unit 4	-				
231	see unit 12	-				
301	see unit 3	-				
361	see unit 35					
371	see unit 15					
391	see unit 39					
411	see unit 41					
421	see unit 41					
441	see unit 4					
444	see unit 35					
461	see unit 39					
471	see unit 43					
481	see unit 48	-				
500	see unit 50	-				
501	see unit 50					
511	see unit 59					
521						
551	see unit 54	see unit 41				
561	see unit 48					
581	see unit 58					
591						
681	see unit 68	see unit 59				
682	see unit 68					
691	see unit 69					
711	see unit 71					
741						
751	see unit 71					
771	see unit 75					
/91	see unit 68					
851	83, 85, 140, 851 Except Bosque del Oso SWA	B-E-083-O1-M	A			
021	851 Bosque del Oso SWA only	B-E-851-O1-M	A			
861	see unit 82					

RIFLE — LIMITED LICENSES

SEASON DATES: See hunt code table below. — SEX: Either					
UNIT	VALID GMUs	HUNT CODE	HUNT CODE	LIST	
		Sept. 2–30	B-E-001-O1-R	В	
1	1	Oct. 15–19 Oct. 29–Nov. 6 Nov. 12–18 Nov. 23–27	B-E-001-O5-R	В	
		Sept. 2–30	B-E-002-O1-R	В	
2	2	Oct. 15–19 Oct. 29–Nov. 6 Nov. 12–18 Nov. 23–27	B-E-002-O5-R	В	
		Sept. 2–30	B-E-003-O1-R	В	
3	3, 11, 211, 301	Oct. 15–19 Oct. 29–Nov. 6 Nov. 12–18 Nov. 23–27	B-E-003-O5-R	В	
4	4, 5, 6, 14, 16, 17, 161, 171, 214, 441	Sept. 2–30	B-E-004-O1-R	В	

UNIT	VALID GMUs	HUNT CODE	HUNT CODE	LIST		
5	see unit 4					
6	see unit 4					
		Sept. 2–30	B-E-007-O1-R	А		
7	7, 8, 9, 19, 191	Oct. 15–19 Oct. 29–Nov. 6 Nov. 12–18 Nov. 23–27	B-E-007-O5-R	A		
8	see unit 7	see unit 7				
9	see unit 7	see unit 7				
		Sept. 2–30	B-E-010-O1-R	В		
10	10	Oct. 15–19 Oct. 29–Nov. 6 Nov. 12–18 Nov. 23–27	B-E-010-O5-R	В		
11	see unit 3					

UNIT	VALID GMUs	HUNT CODE	HUNT CODE	LIST	
12	12, 13, 23, 24, 25, 26, 33, 131, 231	Sept. 2—30	B-E-012-O1-R	В	
13	see unit 12				
14	see unit 4				
15	15, 18, 27, 28, 37, 181, 371	Sept. 2—30	B-E-015-O1-R	A	
16	see unit 4				
17	see unit 4				
18	see unit 15				
19	see unit 7				
		Sept. 2–30	B-E-020-O1-R	А	
20	20, 29, 38	Oct. 15–19 Oct. 29–Nov. 6 Nov. 12–18 Nov. 23–27	B-E-020-O5-R	A	

RIFLE — LIMITED LICENSES

KIF	DN DATES: See hu	IED LICEN		ithor			
JEAJU	JN DATES: See IIu		10w. — Jek. E				
UNIT	VALID GMUs	HUNT CODE	HUNT CODE	LIST			
21	21, 22, 30, 31, 32	Sept. 2–30	B-E-021-O1-R	В			
22	see unit 21						
23 24	see unit 12						
24							
25	see unit 12						
27	see unit 15						
28	see unit 15		•				
29	see unit 20		•				
30	see unit 21		••••••				
31	see unit 21		•				
32	see unit 21						
33	see unit 12		•				
34	34	Sept. 2–30	B-E-034-O1-R	В			
	35, 36, 44, 45, 361, 444	Sept. 2–30	B-E-035-O1-R	В			
	361, 444	÷	DE 000 OT IX				
35	35, 36, = 43, 44, 45, 47, 361, 444, 471	Oct. 15–19 Oct. 29–Nov. 6 Nov. 12–18 Nov. 23–27	B-E-035-O5-R	В			
	some areas in the l	vation camping per Maroon Bells-Snown fs.usda.gov/ v	mass Wilderness.				
36	see unit 35						
37	see unit 15						
38	see unit 20						
39	■39, ■46, 51, 391, 461 ■ 39, 46 See "Land	Sept. 2–30 Closures & Use Rest	B-E-039-O1-R	В			
	=40	Sept. 2–30	B-E-040-O1-R	В			
40		ermission is advisa		5			
	applying. Most lar						
41	41, 42, 52, 411, 421, 521	Sept. 2–30	B-E-041-O1-R	В			
42	see unit 41		<u>.</u>				
		0ct. 15–19					
	35, 36, = 43, 44, 45, 47, 361, 444, 471	Oct. 29–Nov. 6 Nov. 12–18 Nov. 23–27	B-E-035-O5-R	В			
	•43 Advance reservation camping permit required for some areas in the Maroon Bells-Snowmass Wilderness. More information: fs.usda.gov/whiteriver						
	= 43	Sept. 2–30	B-E-043-O1-R	В			
= 43	•43 Hunting area boundaries: N and W of Capitol Creek and Capitol Peak; W and S of the Elk Mountains ridgeline between Capitol Peak and Snowmass Mountain; W of Pitkin-Gunnison Co. lines.						
	•43 Advance reservation camping permit required for some areas in the Maroon Bells-Snowmass Wilderness. More information: fs.usda.gov/whiteriver						
	■43, 47, 471 Sept. 2–30 B-E-047-O1-R						
	•43 Hunting area boundaries: S and E of Capitol Creek and Capitol Peak; E and N of the Elk Mountains ridge- line between Capitol Peak and Snowmass Mountain; E of Pitkin-Gunnison Co. line						
	some areas in the l	vation camping per Naroon Bells-Snown fs.usda.gov /v	mass Wilderness.				
44	see unit 35		-				
45	see unit 35						
46	see unit 39						
47	see unit 43	1					
	10.10.51.55	Sept. 2–30	B-E-048-O1-R	В			
48	48, 49, 56, 57, 481, 561	Oct. 15–19 Oct. 29–Nov. 6 Nov. 12–18 Nov. 23–27	B-E-048-O5-R	В			
49	see unit 48						

UNIT	VALID GMUs	HUNT CODE	HUNT CODE	LIST					
50	1	Sept. 2–30	B-E-050-O1-R	В					
	=500, 501 See "Lai page 68.	TU CIOSUTES & USE K	estrictions,						
51	see unit 39								
52	see unit 41								
53	53, 63	Sept. 2–30	B-E-053-O1-R	В					
		Sept. 2–30	B-E-054-O1-R	A					
54	54, 55, 551	Oct. 15–19 Oct. 29–Nov. 6 Nov. 12–18 Nov. 23–27	B-E-054-O5-R	A					
55	see unit 54	<u>.</u>	.						
56	see unit 48	••••							
57	see unit 48								
	58, 581	Sept. 2–30	B-E-058-O1-R	В					
58	58, 59, 511, 581, 591	Oct. 15–19 Oct. 29–Nov. 6 Nov. 12–18 Nov. 23–27	B-E-058-O5-R	В					
	59, 511, 591	Sept. 2–30	B-E-059-O1-R	В					
59	58, 59, 511, 581, 591	Oct. 15–19 Oct. 29–Nov. 6 Nov. 12–18 Nov. 23–27	B-E-058-O5-R	В					
60	60, 70	Sept. 2–30	B-E-060-O1-R	В					
		Sept. 2–30	B-E-061-O1-R	В					
		0ct. 1–7	B-E-061-O2-R	В					
61	61	Oct. 15–19 Oct. 29–Nov. 6 Nov. 12–18 Nov. 23–27	B-E-061-O5-R	В					
62	62, 64, 65	Sept. 2–30	B-E-062-O1-R	В					
63	see unit 53								
64	see unit 62								
65	see unit 62	1							
		Sept. 2–30	B-E-066-O1-R	A					
66	66, 67	Oct. 15–19 Oct. 29–Nov. 6 Nov. 12–18 Nov. 23–27	B-E-066-O5-R	A					
67	see unit 66		p						
	68, 76, 79, 80, 81, 681, 682, 791	Sept. 2–30	B-E-068-O1-R	А					
68	68, 79, 80, 81, 681, 682, 791	Oct. 15–19 Oct. 29–Nov. 6 Nov. 12–18 Nov. 23–27	B-E-068-O5-R	A					
		Sept. 2–30	B-E-069-O1-R	А					
69	69, 84, 691	Oct. 15–19 Oct. 29–Nov. 6 Nov. 12–18 Nov. 23–27	B-E-069-O5-R	A					
70	see unit 60								
71	71, 72, 73, 74, 711, 741	Sept. 2–30	B-E-071-O1-R	В					
72	see unit 71	<u>i</u>							
73	see unit 71								
74	see unit 71								
75	75, 77, 78, 751, 771	Sept. 2–30	B-E-075-O1-R	В					
	68, 76, 79, 80, 81, 681, 682, 791	Sept. 2–30	B-E-068-O1-R	A					
76	76	Oct. 15–19 Oct. 29–Nov. 6 Nov. 12–18 Nov. 23–27	B-E-076-O5-R	A					
77	see unit 75	<u>.</u>							
78	see unit 75								
79	see unit 68	•							
80	see unit 68								
	1								

UNIT	VALID GMUs	HUNT CODE	HUNT CODE	LIST
		Sept. 2–30	B-E-082-O1-R	A
82	82, 86, 861	Oct. 15–19 Oct. 29–Nov. 6 Nov. 12–18 Nov. 23–27	B-E-082-O5-R	A
		Sept. 2–30	B-E-083-O1-R	A
83	83, 85, 140, 851 Except Bosque del Oso SWA	Oct. 15–19 Oct. 29–Nov. 6 Nov. 12–18 Nov. 23–27	B-E-083-O5-R	A
84	see unit 69			
85	see unit 83	•		
86	see unit 82			
131	see unit 12			
140	see unit 83			
161	see unit 4			
171	see unit 4			
181	see unit 15			
191	see unit 7			
201	201	Sept. 2–30 Oct. 15–19 Oct. 29–Nov. 6 Nov. 12–18 Nov. 23–27	B-E-201-O1-R B-E-201-O5-R	B B
211	see unit 3	<u>.</u>		
214	see unit 4	•		
231	see unit 12			
301	see unit 3			
361	see unit 35			
371	see unit 15			
391	see unit 39	-		
411	see unit 41	•		
421	see unit 41	-	-	
441	see unit 4			
444	see unit 35			
461	see unit 39			
471	see unit 47			
481	see unit 48			
500	see unit 50 see unit 50	•		
501 511	see unit 50	•		
521	see unit 41			
551	see unit 54			
561	see unit 48			
581	see unit 58			
581	see unit 58			
591	see unit 59	•		
681	see unit 68			
682	see unit 68			
691	see unit 69			
711	see unit 71	•		
741	see unit 71	•••••••••••••••••••••••••••••••••••••••		
751	see unit 75			
771	see unit 75			
791	see unit 68			
	83, 85, 140, 851 Except Bosque del Oso SWA	Sept. 2–30 Oct. 15–19 Oct. 29–Nov. 6 Nov. 12–18 Nov. 23–27	B-E-083-O1-R B-E-083-O5-R	A A
851	851 Bosque del Oso SWA only	Sept. 2–16 Sept. 17–0ct. 2 Oct. 15–19 Oct. 29–Nov. 6 Nov. 12–18	B-E-851-O1-R B-E-851-O2-R B-E-851-O5-R	A A A
961	coo un:+ 02	Nov. 23–27		
861	see unit 82			

ADD-ON OVER-THE-COUNTER LICENSES

Hunting bear during archery and muzzleloader deer and elk seasons:



► WHEN YOU SEE THE BEAR PAW SYMBOL: You can purchase an addon over-the-counter archery or muzzleloader bear license ONLY

- if you have a deer or elk license for the same method of take:
- You *must* have any deer or elk license that is valid during archery season before you can purchase an over-the-counter archery bear license.
- You *must* have any deer or elk license that is valid during muzzleloader season before you can purchase an over-the-counter muzzleloader bear license.
- At least *one* game management unit on your deer or elk license must match *one* unit listed on your bear license.
- ► CHECK THE DEER & ELK HUNT CODE TABLES: Look for the bear paw symbol in the archery and muzzleloader hunt code tables for deer (*pages 23–26*) and elk (*pages 42–44*), and the OTC archery maps for elk (*pages 38–39*) to find hunts with add-on archery and muzzleloader bear licenses available.
- ► WHEN YOU CAN HUNT: You may hunt bear any time during the dates specified in the archery and muzzleloader tables below, with the correct method of take.
- ▶ WHERE YOU CAN HUNT: You may hunt bear in any of the unit(s) listed in the table for which your bear license is valid. If your deer or elk license is for private land only, you must use your bear license on private land only.

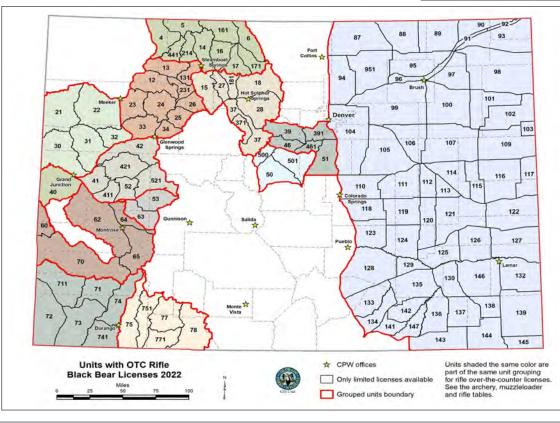
OVER-THE-COUNTER RIFLE LICENSES: OTC rifle bear licenses are **NOT** add-on licenses, meaning you don't have to have an elk or deer license in order to purchase one of these bear licenses. *See the next page for more information on over-the-counter rifle licenses*.

🖄 ARCHERY — ADD-ON OVER-THE-COUNTER LICENSES 🖄

SEASON DATES: Sept. 2–30 — SEX: Either — You must hold an archery deer or elk license to purchase one of these licenses. — Do not apply in the draw for these hunts.									
VALID GMUs	HUNT CODE	LIST	VALID GMUs	HUNT CODE	LIST	VALID GMUs	HUNT CODE	LIST	
4, 5, 6, 14, 16, 17, 161, 171,	B-E-004-U1-A	В	= 39, = 46, 51, 391, 461	B-E-039-U1-A	В	50, =500, =501	B-E-050-U1-A	В	
214, 441	DEWIN	5	39, 46 See "Land Closures & Use Rest	39, 46 See "Land Closures & Use Restrictions," page 68.			Restrictions," page 68.		
12, 13, 23, 24, 25, 26, 33, 131, 231	B-E-012-U1-A	В	=40	B-E-040-U1-A	В	53, 63	B-E-053-U1-A	В	
15, 18, 27, 28, 37, 181, 371	B-E-015-U1-A	Δ		-40 Landowner permission is advisable before applying.		60, 70	B-E-060-U1-A	В	
			Most land is private.			62, 64, 65	B-E-062-U1-A	В	
21, 22, 30, 31, 32	B-E-021-U1-A	В	41, 42, 52, 411, 421, 521	B-E-041-U1-A	В	71, 72, 73, 74, 711, 741	B-E-071-U1-A	D	
34	B-E-034-U1-A	В	L	•				D	
•						75, 77, 78, 751, 771	B-E-075-U1-A	В	

🖄 MUZZLELOADER — ADD-ON OVER-THE-COUNTER LICENSES 🖄

SEASON DATES: Sept. 10–18 — SEX: Either — You must hold a muzzleloader deer or elk license to purchase one of these licenses. — Do not apply in the draw for these hunts.								
VALID GMUs	HUNT CODE	LIST	VALID GMUs	HUNT CODE	LIST	VALID GMUs	HUNT CODE	LIST
4, 5, 6, 14, 16, 17, 161, 171, 214, 441	B-E-004-U1-M	В	= 39, = 46, 51, 391, 461	B-E-039-U1-M	В	50, =500, =501	B-E-050-U1-M	В
		, , , , , , , , , , , , , , , , , , ,	=39, 46 See "Land Closures & Use Re	estrictions," page 68.		=500, 501 See "Land Closures & Us	e Restrictions," page 68.	
12, 13, 23, 24, 25, 26, 33, 131, 231	B-E-012-U1-M	В	=40	B-E-040-U1-M	В	53, 63	B-E-053-U1-M	В
15, 18, 27, 28, 37, 181, 371	B-E-015-U1-M	Α	40 Landowner permission is advis	able before applying.		60, 70	B-E-060-U1-M	В
21, 22, 30, 31, 32	B-E-021-U1-M	B	Most land is private.			62, 64, 65	B-E-062-U1-M	В
21, 22, 30, 31, 32	B-E-034-U1-M	B	41, 42, 52, 411, 421, 521	B-E-041-U1-M	В	71, 72, 73, 74, 711, 741	B-E-071-U1-M	В
דע	D-L-034-01-W	D I				75, 77, 78, 751, 771	B-E-075-U1-M	В



NOTE: This map does not show the OTC private-land-only rifle hunts. See the hunt code table on the next page.

OVER-THE-COUNTER LICENSES

All archery, muzzleloader and rifle bear licenses that are sold over the counter are unlimited in number. **There are no longer licenses with caps.** These are either-sex licenses and can be purchased at CPW locations, sales agents, by phone (**1-800-244-5613**) or online at **cpw.state.co.us**. You can purchase licenses even after a season has started: Available online, by phone and in person at CPW offices and sales agents around the state. These licenses are **NOT** available through the draws. If you apply for these hunt codes in a draw, your application will be automatically disqualified. Licenses are available on a first-come, first-served basis starting at **9**A.M. on **AUG2**.

Certain rules apply to over-the-counter archery and muzzleloader bear licenses: See "Add-on Over-the-Counter Licenses" on the previous page.

REMEMBER! Over-the-counter rifle bear licenses are NOT add-on licenses, meaning you don't have to have an elk or deer license in order to purchase one of the bear licenses in the tables below.

RIFLE — OVER-THE-COUNTER LICENSES

SEASON DATES: See hu	nt table below. —	– SEX: Either —	Do not a	appl	ly in the draw for these	hunts.	
VALID GMUs	DATES	HUNT CODE	LIST		VALID GMUs	D	
	0ct. 15–19					0ct. 1	
4, 5, 6, 14, 16, 17, 161,	Oct. 29–Nov. 6	B-E-004-U5-R	В		= 39, = 46, 51, = 391,	0ct. 2	
171, 214, 441	Nov. 12–18	В-Е-004-05-К	Б		= 461	Nov. 1	
	Nov. 23–27					Nov. 2	
	Oct. 15–19			1	=39, 46 See "Land Closures	& Use Re.	
12, 13, 23, 24, 25, 26,	Oct. 29–Nov. 6	B-E-012-U5-R	В		391, 461 Landowner permission		
33, 34, 131, 231	Nov. 12–18				Most land is private.		
	Nov. 23-27			ĺ		0ct. 1	
	0ct. 15–19			1	=40	0ct. 2	
15, 18, 27, 28, 37,	Oct. 29–Nov. 6			l I		Nov. 1	
181, 371	Nov. 12–18	B-E-015-U5-R	A			Nov. 2	
	Nov. 23–27				=40 Landowner permission is advis Most land is private.		
	0ct. 15–19				most and is private.	0ct. 1	
	Oct. 29–Nov. 6	B-E-021-U5-R	В		41, 42, 52, 411, 421,	0ct. 2	
21, 22, 30, 31, 32	Nov. 12–18	D-E-021-03-K	В			521	Nov. 1
	Nov. 23-27					Nov. 2	

VALID GMUs	DATES	HUNT CODE	LIST
	0ct. 15–19		
= 39, = 46, 51, = 391,	Oct. 29–Nov. 6	B-E-039-U5-R	В
= 461	Nov. 12–18	D-E-039-03-K	D
	Nov. 23–27		
39,46 See "Land Closures	& Use Restrictions," p	oage 68.	
=391, 461 Landowner per	rmission is advisable	before applying.	
Most land is private.			
	0ct. 15–19		
=40	Oct. 29–Nov. 6	B-E-040-U5-R	В
	Nov. 12–18	D L 010 05 M	
	Nov. 23–27		
•40 Landowner permission Most land is private.	n is advisable before	applying.	
	0ct. 15–19		
41, 42, 52, 411, 421,	Oct. 29–Nov. 6	B-E-041-U5-R	В
521	Nov. 12–18	B-E-041-00-K	Б
	Nov. 23–27		
	0ct. 15–19		
50, =500, =501	Oct. 29–Nov. 6		
	Nov. 12–18	B-E-050-U5-R	В
	Nov. 23–27		
-500, 501 See "Land Closu	res & Use Restrictions	." page 68.	

VALID GMUs	DATES	HUNT CODE	LIST	
	0ct. 15–19			
53, 63	Oct. 29–Nov. 6	B-E-053-U5-R	В	
55,05	Nov. 12–18	D-E-033-03-V	D	
	Nov. 23–27			
	0ct. 15–19		В	
60, 62, 64, 65, 70	Oct. 29–Nov. 6	B-E-060-U5-R		
00, 02, 04, 03, 70	Nov. 12–18	D-E-000-03-N		
	Nov. 23–27			
	0ct. 15–19		В	
71, 72, 73, 74, 711, 741	Oct. 29–Nov. 6	B-E-071-U5-R		
/1,/2,/3,/4,/11,/41	Nov. 12–18	D-E-071-03-N		
	Nov. 23–27			
	0ct. 15–19			
76 77 70 761 771	Oct. 29–Nov. 6	B-E-075-U5-R	В	
75, 77, 78, 751, 771	Nov. 12–18	D-E-073-03-K		
	Nov. 23-27			

SEASON DATES: See	hunt table below	v. — SEX: Either	— Do i	not apply in the draw for	these hunts.						
VALID GMUs	DATES	HUNT CODE	LIST	VALID GMUs	DATES	HUNT CODE	LIST	VALID GMUs	DATES	HUNT CODE	LIST
NEW 4, 5, 14, 214,			_	34	Sept. 2–30	B-E-034-P1-R	C	60, 70	Sept. 2–30	B-E-060-P1-R	C
441 private land only	Oct. 1–Nov. 27	B-E-004-P5-R	В	private land only	Oct. 1–Nov. 27	B-E-034-P5-R	C	private land only	Oct. 1-Nov. 27	B-E-060-P5-R	C
NEW 12, 13, 23, 24				35, 36, 43, 44, 45, 47, 361, 444, 471	Sept. 2–30	B-E-035-P1-R	C	61 private land only	Sept. 2–30	B-E-061-P1-R	C
private land only	Oct. 1–Nov. 27	B-E-012-P5-R	В	private land only	Oct. 1–Nov. 27	B-E-035-P5-R	C	62, 64, 65	Sept. 2–30	B-E-062-P1-R	C
14	Sept. 2–30	B-E-014-P1-R	c	37, 371	Sept. 2–30	B-E-037-P1-R	В	private land only	Oct. 1–Nov. 27	B-E-062-P5-R	C C
private land only		D-L-014-11-1		private land only	Oct. 1–Nov. 27	B-E-037-P5-R	В	69, 84, 691			
15, 27 private land only	Sept. 2–30	B-E-015-P1-R	В	39, 46, 51, 104, 391, 461 private land only	Sept. 2–Nov. 27 B-	B-E-039-P5-R		private land only	Sept. 2–30	B-E-069-P1-R	В
	Oct. 1–Nov. 27	B-E-015-P5-R	В				C	71, 72, 73, 74, 711, 741	Sept. 2–30	B-E-071-P1-R	C
18, 28, 181	Sept. 2–30	B-E-018-P1-R	В					private land only	JCpt. 2–30	DECOTITIEN	
private land only	Oct. 1–Nov. 27	B-E-018-P5-R	В	40 private land only	Sept. 2–30	B-E-040-P1-R	C	75, 77, 78, 751, 771 private land only	Sept. 2–30	B-E-075-P1-R	C
20, 29, 38 private land only	Sept. 2–Nov. 27	B-E-020-P5-R	В	41, 42, 52, 411, 421,	Sept. 2–30	B-E-041-P1-R	С	83, 85, 140, 851			_
25, 26	Sept. 2–30	B-E-025-P1-R	C	521 private land only	Oct. 1–Nov. 27	B-E-041-P5-R	С	private land only	Sept. 2–30	B-E-083-P1-R	В
private land only	Oct. 1–Nov. 27	B-E-025-P5-R	C	48, 49, 56, 57, 481, 561	Sept. 2–Nov. 27	B-E-048-P5-R	с	84 private land only	Sept. 2–Nov. 27	B-E-084-P5-R	В
30	Sept. 2–30	B-E-030-P1-R	C	private land only	Sept. 2-1100. 27	D-L-040-F J-N	C	86, 861			
private land only	Oct. 1–Nov. 27	B-E-030-P5-R	C	50, 500, 501	Sept. 2–Nov. 27	B-E-050-P5-R	С	private land only	Sept. 2–30	B-E-086-P1-R	В
31, 32	Sept. 2–30	B-E-031-P1-R	C	private land only 58, 581				131	Sept. 2—30	B-E-131-P1-R	C
private land only	Oct. 1–Nov. 27	B-E-031-P5-R	C	private land only	Sept. 2–Nov. 27	B-E-058-P5-R	C	private land only	Juli 7-20	D-F-121-11-V	, C
NEW 33 private land only	Oct. 1–Nov. 27	B-E-033-P5-R	В	59, 511 private land only	Sept. 2–Nov. 27	B-E-059-P5-R	с				

RIFLE — *PLAINS* — OVER-THE-COUNTER LICENSES

SEASON DATES: Sept. 2–Nov. 27 — SEX: Either — Do not apply in the draw for these hunts.	
VALID GMUs	HUNT CODE
87, 88, 89, 90, 91, 92, 93, 94, 95, 96, 97, 98, 99, 100, 101, 102, 103, 104, 105, 106, 107, 109, 110, 111, 112, 113, 114, 115, 116, 117, 118, 119, 120, 121, 122, 123, 124, 125, 126, 127, 128, 129, 130, 132, 133, 134, 135, 136, 137, 138, 139, 141, 142, 143, 144, 145, 146, 147, 951	Sales agents only: B-E-087-U6-R

C

LAND CLOSURES & USE RESTRICTIONS

LATE-SEASON BIG-GAME COUNTS

CPW conducts big-game counts with planes and helicopters in late seasons. The counts must occur at this time and may disperse animals.

4UR RANCH ACCESS PERMIT (UNIT 76)

Limited public access to USFS lands for big-game hunting is available through the 4UR ranch by permit during rifle seasons only. Hunters must possess a valid GMU 76 rifle elk or rifle deer license. Hunters are selected by random drawing. Application deadline: August 15. Group applications are allowed. Permits not issued by draw will be issued on a first request basis. For information or a permit application, call the CPW Monte Vista Office at 719-587-6900.

AIR FORCE ACADEMY (AFA)

Hunters must pay an Air Force Academy access fee and receive a mandatory safety orientation. All hunting is escorted, and is allowed only on the days, areas and by method of take authorized by the Academy. Call 719-333-3308 or visit **usafa.isportsman.net** for more details.

- Oct. 1–Dec. 31, unit 512 (specific days determined by AFA): Limited buck and doe deer licenses available by CPW drawing. See unit 512 in deer rifle section for hunt code. Deer hunting on the AFA is conducted to accomplish population management objectives.
- Limited cow elk licenses, unit 512. Prospective hunters must apply online at usafa.isportsman.net from Jan. 1–May 31 for a random drawing held by AFA. See the AFA iSportsman website for more details.

BOULDER COUNTY PARKS & OPEN SPACE ELK MANAGEMENT (UNIT 20)

Hunters must obtain a GMU 20 (subunit) antlerless elk license **WITH HUNT CODE E-F-020-L3-R** through the primary draw. Drawing the license does not guarantee a hunt on Boulder County Open Space.

Elk hunting is through a special access permit obtained via lottery through Boulder County Parks & Open Space shortly after the regular draw. Other GMU 20 elk licenses, landowner licenses, damage/dispersal licenses, leftover licenses and licenses obtained in the secondary draw are **NOT** eligible. Successful applicants must attend a mandatory orientation and pass a shooting proficiency test. For more information go to: **bouldercountyopenspace.org/elk**

CONUNDRUM HOT SPRINGS AREA OF MAROON BELLS-SNOWMASS WILDERNESS (UNIT 43)

Overnight camping permits required for some areas of the Maroon Bells-Snowmass Wilderness. Hunters who wish to hunt or scout in the Maroon Bells-Snowmass Wilderness portion of GMU 43 should be aware that some areas require an overnight camping permit reserved in advance. A limited number of permits are available. More information: **fs.usda.gov/whiteriver**

FORT CARSON (UNIT 591), PIÑON CANYON MANEUVER SITE (UNIT 142)

ATTENTION HUNTERS! Access policies for Fort Carson have changed. Detailed requirements are posted on the website below. Limited licenses are available by CPW drawing. Archery either-sex and bull elk licenses for second and third seasons are sold over the counter. A CPW license does not guarantee or authorize access to Fort Carson or Piñon Canyon. Military training has priority, CPW cannot offer refunds after the start of the season if access is unavailable.

Seasons on Fort Carson may be limited to muzzleloader, shotgun or archery. Access to Fort Carson and Piñon Canyon may be limited and subject to closures, call or check website. In addition to CPW requirements, Fort Carson requires other permits and briefings for hunters. *continued* ► Be advised that both Fort Carson and Piñon Canyon utilize an automated check-in procedure called I-Sportsman. Check the website below for more information.

Hunting regulations specific to this area are in Fort Carson Regulation 200-6. Hunting information, firearms registration form and updates are at **fortcarson.isports man.net**. Deer harvest information is available for Piñon Canyon on the website. ► Fort Carson information: 719-526-8006 ► Piñon Canyon information: 719-503-6529

GREEN RANCH, GOLDEN GATE CANYON (UNIT 38)

Limited hunting at Green Ranch is by permit and fee via a State Parks drawing in August. Hunters must have a limited license for unit 38 or an unlimited rifle bull elk license or unlimited archery license. Go to **cpw.state.co.us/bg/ greenranch** or write: Golden Gate Canyon State Park, attn: Green Ranch, 92 Crawford Gulch Rd., Golden, CO 80403, 303-582-3707.

JAMES M. JOHN SWA (UNIT 140)

Hunting access allowed during the regular rifle deer and elk seasons to hunters with permits, issued by drawing. Maximum of 12 hunters per season. Maximum of two applicants per group application.

JUMPING COW SWA (UNIT 105)

Access by permit only for doe, pronghorn and antlerless deer hunting; Woodard Unit is restricted to only doe pronghorn and antlerless deer hunting. Access begins Monday after opening weekend. Hunters are selected by random drawing. Applications are due the third Monday in Aug. For information/draw application, call 303-291-7227.

KENOSHA PASS & GUANELLA PASS RD. (UNITS 39, 46, 500 & 501)

Closed to hunting year-round along Kenosha Pass within 1/4 mile of Hwy. 285, between mile markers 203 and 206 in Park Co., excluding private lands.

Also closed to hunting within 1/4 mile of Guanella Pass Rd. (Clear Creek CR 381 and Park CR 62) when the road is open to motor-vehicle traffic, from mile markers 12.5 to 19 (located at the intersection of Guanella Pass Rd. and the Clear Lake picnic area). This closure includes 1/4 mile around and including Deadman's Lake (E of Guanella Pass Rd., N of Mt. Bierstadt Trail (USFS trail 711)), excluding private lands. When Guanella Pass Rd. is closed to motor-vehicle traffic, the hunting closure is lifted.

LONE MESA STATE PARK (UNIT 711)

Limited public hunting at Lone Mesa State Park is by permit and fee via state parks drawing in July. Hunters must have a limited archery, muzzleloader or rifle license for unit 711, or an unlimited rifle bull elk license. Contact Lone Mesa State Park, Attn: Hunting Packet Request, Box 1047, Dolores, CO 81323. Phone: 970-882-2213; fax: 970-882-4640; email: **lone.mesa.park@state.co.us**

MOUNT EVANS HIGHWAY

Hunting prohibited on Mt. Evans Summit Lake Cirque and within a half-mile of either side of the centerline of Mt. Evans Hwy. (Colo. 5) while the road is open to vehicle traffic from the intersection with Colo. 103 to the summit.

When Mt. Evans Hwy. is closed to vehicles at the intersection with Colo. 103, the hunting closure is lifted and hunting is permitted within a half-mile of the highway, with the exception of white-tailed ptarmigan hunting.

RED MOUNTAIN OPEN SPACE (UNIT 9)

Limited bull and cow elk, buck deer and late doe pronghorn hunting in portions of the second, third and fourth rifle seasons is by special access permit via a Larimer County Department of Natural Resources drawing in Feb. Applicants must submit an online application. Successful applicants must attend a mandatory orientation.

Hunters must have a valid CPW license for the unit and season; these are available through the CPW draw process. Information is at: larimer.org/parks/red_mountain_ hunting.htm

STATEWIDE RESTRICTIONS

- **1.** Hunting is prohibited within 50 feet of centerline of state highways or municipal or county roads. Land between divided highways is closed to hunting.
- 2. HUNTERS: Be aware that specific restrictions apply on State Wildlife Areas and State Trust Lands leased by CPW. Before hunting on any of these properties, please consult the CPW State Recreational Lands brochure, available at CPW offices, license agents or online.
- **3.** Hunting is prohibited in Gore Creek drainage south of I-70 from Lion's Head ski lift at Vail to I-70 and U.S. 24. Hunting is prohibited north of I-70 and within a half-mile of I-70 between Vail and I-70 and U.S. 24.
- **4.** Certain counties and national wildlife refuges may have individual restrictions. Consult specific counties and refuges websites for more information.
- **5.** National parks and monuments managed by the National Park Service are closed to hunting. Check park websites for more information.
- **6.** Research your hunting area before your hunting season. CPW cannot offer refunds after the start of the season if hunting access is unavailable.

STATE TRUST LANDS (STL)

CPW participates in the State Trust Lands public access program, but not all State Trust Lands designated on maps are in the CPW program. Only STL properties in CPW's State Recreational Lands brochure may be open for wildlife recreation.

PUBLIC LANDS USE & CLOSURES

Public lands throughout Colorado are managed by several different agencies. At any time, projects and other uses can be occurring on the land and impact hunting destination, access or change animal distribution. Hunters must be aware that destinations or travel routes might be altered during hunting seasons. Contact the agency that manages the land where you will be hunting before the start of the hunting season.

Forest Service closures: fs.usda.gov/aboutagency/contact-us to find regional offices.

Roads and trails were damaged by the 2013 flood and 2020 Cameron Peak and East Troublesome fires in GMUs 7, 8, 18, 19, 20 and portions of 29, 38 and 191. Motorized and foot access may still be limited. Project work could also impact these and additional GMUs on the Arapaho and Roosevelt national forests. Go to fs.usda.gov/goto/arp/hunting.

RIDGWAY STATE PARK (UNIT 62)

Deer hunting allowed for hunters with mobility impairment in second and third rifle deer seasons. Two hunters are selected by drawing for each season. Contact the park, 28555 Hwy. 550, Ridgway, CO 81432. Phone: 970-626-5822; or email: **ridgway.park@state.co.us**

SHARPTAIL RIDGE SWA (UNIT 51)

Deer and elk hunting only by permit. Permits are valid for 2–3 days, starting after Labor Day weekend. A limited deer or elk license valid for public land in unit 51 is required to apply. Applications are available from CPW's Northeast Regional Office in Denver, 6060 Broadway, 303-291-7227. Maximum of two applicants per group. Application dead-line is Mon., Aug 8. Successful applicants are notified by mail. Date, time, location of drawing is on application.

SOAPSTONE PRAIRIE NATURAL AREA (UNIT 9)

Limited late-season doe pronghorn hunting in December is by special access permit via a joint Larimer County/City of Fort Collins drawing in Feb. Successful applicants must attend a mandatory orientation. Hunters must have a valid CPW license for the unit and season; these are available through the CPW draw process. Information is at: **larimer.org/parks/red_mountain_hunting.htm** or **fcgov.com/naturalareas/finder/soapstone**

LANDS

GAME MANAGEMENT UNIT (GMU) DESCRIPTIONS

DEER, ELK, PRONGHORN, MOOSE, BEAR

These units are for hunting big-game species, except bighorn sheep, mountain goat and mountain lion. **Unit boundaries are subject to change.** These descriptions are **exact boundaries** of the units; the boundaries depicted on the maps in this brochure are approximate.

1 MOFFAT CO.

bounded on N, E and S by Green River; on W by UT.

2 MOFFAT CO.

bounded on N by WY; on E by Little Snake River; on S by Yampa River; on W by Green River, CRs 34 & 10, Colo. 318 and CR 10N (Irish Canyon Rd.).

3 MOFFAT CO.

bounded on N by WY; on E by Colo. 13 and CRs 108, 3, 5 & 17; on S by Yampa River, U.S. 40 and Colo. 318; on W by Little Snake River.

4 MOFFAT & ROUTT COs.

bounded on N by WY; on E by Moffat CR1, Routt CR 82, USFS 150 and Elkhead Creek; on S by U.S. 40; on W by Colo. 13.

5 MOFFAT & ROUTT COs.

bounded on N by WY; on E by Continental Divide; on S by Little Snake-Elk River divide and USFS 42; on W by USFS 150, Routt CR 82 and Moffat CR 1.

6 JACKSON CO.

bounded on N by WY; on E by Jackson-Larimer Co. line; on S by Colo. 14; on W by Colo. 125, from Colo. 14 to WY.

7 LARIMER CO.

bounded on N by WY; on E by CR 103 (Laramie River Rd.); on S by Colo. 14; on W by Larimer-Jackson Co. line.

8 LARIMER CO.

bounded on N by WY; on E by CRs 59, 80C (Cherokee Park Rd.), 179 (Prairie Divide Rd.), 74E (Red Feather Lakes Rd.), 68C (Boy Scout Ranch Rd.) & 69 (Manhattan Rd.); on S by Colo. 14; on W by CR 103 (Laramie River Rd.).

9* LARIMER & WELD COs.

bounded on N by WY; on E by I-25; on S by Colo. 14; on W by U.S. 287.

10 MOFFAT & RIO BLANCO COs.

bounded on N by Green and Yampa rivers; on E by Twelvemile Gulch Rd., U.S. 40 to mile marker 38.3 to Elk Springs Ridge to Drill Hole, Winter Valley Gulch, Coal Creek and Wolf Creek; on S by White River; on W by UT.

11 MOFFAT & RIO BLANCO COs.

bounded on N by Colo. 318 and U.S. 40; on E by NEW Moffat CR 57 and Rio Blanco CR 7; on S by White River; on W by Wolf Creek, Coal Creek, Winter Valley Gulch to Drill Hole to Elk Springs Ridge to mile marker 38.3 on U.S. 40, Twelvemile Gulch Rd., Yampa River and Little Snake River.

12 MOFFAT, ROUTT, RIO BLANCO & GARFIELD COs.

bounded on N by Colo. 317, Routt CRs 29 & 55, Rio Blanco CRs 10 & 8; on E by Williams Fork-Yampa River divide; on S by Williams Fork-White River divide, USFS 250 and Rio Blanco CRs 48, 15 & 30; on W by Colo. 13.

13 MOFFAT & ROUTT COs.

bounded on N by U.S. 40; on E by Routt CR 179, Trout Creek, Fish Creek; on S by Routt CR 29 and Colo. 317; on W by Colo. 13.

14 ROUTT & GRAND COs.

bounded on N by Little Snake-Elk River divide; on E by Continental Divide; on S by U.S. 40; on W by U.S. 40 and Routt CR 129.

15 ROUTT, GRAND & EAGLE COs.

bounded on N by U.S. 40; on E by Muddy Creek-Yampa River divide (Gore Range divide) and Canyon Creek; on S by Colorado River; on W by Colo. 131.

16 JACKSON CO.

bounded on N by Lone Pine Creek, CRs 16 & 12W; on E by Colo. 14; on S by U.S. 40; on W by Continental Divide.

U.S.

COLO.

CR

RES.

NF

USFS

ABBREVIATIONS:

U.S. highway

county road

National Forest

U.S. Forest Service

reservoir

CO./COs. county/counties

Colorado highway

17 JACKSON CO.

bounded on N and E by Colo. 125; on S by Continental Divide (Jackson-Grand Co. line); on W and N by Colo. 14.

18 GRAND CO.

bounded on N and E by Continental Divide; on S by Arapaho Creek, Lake Granby and Colorado River; on W by main fork of Troublesome Creek and Poison Creek.

19 LARIMER CO.

bounded on N by Colo. 14 (Poudre Canyon Rd.); on E by I-25; on S by Harmony Rd., CRs 19, 38E, 27 & 44H (Buckhorn Rd.), Elk Creek-Pennock Creek divide and RMNP boundary; on W by Larimer-Jackson Co. line.

20 LARIMER, BOULDER & WELD COs.

bounded on N by Larimer CRs 44H (Buckhorn Rd.), 27, 38E & 19 and Harmony Rd.; on E by I-25; on S by Colo. 52, U.S. 287, Boulder CR 34 (Niwot/Neva roads), U.S. 36, Boulder CRs 94, 81, 106, 95 (Lefthand Canyon Drive) & 102 (Brainard Lake Rd.) and ridge line from Brainard Lake W to Pawnee Peak; on W by Continental Divide, RMNP boundary and Pennock Creek-Elk Creek divide.

21 RIO BLANCO & GARFIELD COs.

bounded on N by White River; on E by Monument Gulch, Colo. 64, Monument Gulch Rd. and Rio Blanco CRs 103 & 26; on S by Douglas Creek-Roan Creek divide, Douglas Creek-Salt Creeks divide, Evacuation Creek-Salt Creeks divide and Bitter Creek-West Salt Creek divide; on W by UT.

22 RIO BLANCO & GARFIELD COs.

bounded on N by White River; on E by Colo. 13; on S by White River-Colorado River divide; on W by Rio Blanco CRs 26 & 103, Monument Gulch Rd., Colo. 64 and Monument Gulch.

23 RIO BLANCO & GARFIELD COs.

bounded on N by Rio Blanco CRs 30, 15 & 48 and USFS 250; on E by USFS 250, Rio Blanco CRs 8 & 17 and USFS Primary Forest Rd. 245 (Buford-Newcastle Rd.); on S by White River-Colorado River divide; on W by Colo. 13.

24 RIO BLANCO & GARFIELD COs.

bounded on N by Williams Fork River-White River divide; on E by White River-Yampa River divide and White River-Colorado River divide; on S by South Fork of White River-Colorado River divide; on W by USFS Primary Forest Rd. 245 and Rio Blanco CRs 17 (Buford-Newcastle Rd.), 8 and USFS 250.

25 GARFIELD & EAGLE COs.

bounded on N by Middle Fork of Derby Creek and Derby Creek; on E by Colorado River; on S by Deep Creek; on W by Colorado River-White River divide.

26 GARFIELD, EAGLE & ROUTT COs.

bounded on N by Bear River; on E by Colo. 131; on S by Colorado River; on W by Derby Creek, Middle Fork of Derby Creek and USFS Trail 1802.

27 GRAND, ROUTT & JACKSON COs.

bounded on N and E by U.S. 40; on S by Colo. 9 and Colorado River; on W by Canyon Creek and Muddy Creek-Yampa River divide (Gore Range divide).

28 GRAND CO.

Forest Service

RMNP Rocky Mtn. National Park

Kansas

Nebraska

New Mexico

Oklahoma

Bureau of Land Management

FS

KS

NE

NM

0K

BLM

bounded on N by Colorado River, Lake Granby and Arapaho Creek; on E by Continental Divide; on S by Continental Divide and Williams Fork-Straight Creek divide; on W by Williams Fork-Blue River divide and Barger Gulch.

UT Utah

WY

E east

W west

Wyoming

N/NW/NE north/northwest/northeast

S/SW/SW south/southwest/southeast

* Landowner permission is advisable

before applying. Most land is private.

29 BOULDER, JEFFERSON & GILPIN COs.

bounded on N by ridge line from Pawnee Peak to Brainard Lake, Boulder CRs 102 (Brainard Lake Rd.), 94, 81, 106 & 95 (Lefthand Canyon Drive), U.S. 36, Boulder CR 34 (Neva/Niwot roads) and Colo. 52 (Mineral Rd.); on E by I-25; on S by Colo. 128, 93, 72, & 119 and USFS 149 (Rollins Pass Rd.); on W by Continental Divide.

30 GARFIELD & MESA COs.

bounded on N by West Salt Creek-Bitter Creek divide, Evacuation Creek-Salt Creeks divide and Douglas Creek-Salt Creeks divide; on E by East Salt Creek-Roan Creek divide, Big Salt Wash- and Little Salt Wash-Roan Creek divides and Bookcliffs; on S by Colorado River; on W by UT.

31 MESA, GARFIELD & RIO BLANCO COS.

bounded on N by Colorado-White River divide; on E by Roan Creek-Parachute Creek divide and Kelly Gulch; on S by Colorado River; on W by Bookdiffs, Little Salt Wash-Roan Creek divide, Big Salt Wash-Roan Creek divide and East Salt Creek-Roan Creek divide.

32 GARFIELD CO.

bounded on N by Parachute Creek-Piceance Creek divide; on E by Colo. 13; on S by Colorado River; on W by Kelly Gulch and Roan Creek-Parachute Creek divide.

33 GARFIELD & RIO BLANCO COs.

bounded on N by White River-Colorado River divide; on E by Canyon Creek; on S by Colorado River; on W by Colo. 13.

34 GARFIELD & EAGLE COs.

bounded on N by Deep Creek; on E and S by Colorado River; on W by Canyon Creek.

35 EAGLE CO.

bounded on N by Colorado River; on E by Colo. 131; on S by Eagle River; on W by Colorado River.

36 EAGLE CO.

bounded on N by Elk Creek to Piney Ridge, to Eagle's Nest Wilderness boundary and Gore Range divide (Elliot Ridge); on E by Gore Range divide; on S from Gore Range divide to Vail Pass summit on I-70, following I-70 to Dowd Junction, then to Wolcott by Eagle River; on W by Colo. 131 and Colorado River from State Bridge to Elk Creek.

37 SUMMIT & GRAND COs.

bounded on N by Colorado River; on E by Barger Gulch, Williams Fork River-Blue River divide, Williams Fork River-Straight Creek divide and Continental Divide; on S by Continental Divide; on W by Eagle River-Tenmile Creek divide, I-70, Blue River, Cataract Creek and Gore Range divide.

38 GILPIN, BOULDER, CLEAR CREEK & JEFFERSON COS. bounded on N by USFS 149 (Rollins Pass Rd.) and Colo. 119, 72, 93 & 128; on E by I-25; on S by I-70 and U.S. 40; on W by Continental Divide.

39 JEFFERSON, CLEAR CREEK & PARK COs.

bounded on N by U.S. 40 and I-70; on E by Colo. 74 and Jefferson CR 73; on S by U.S. 285, North Turkey Creek-Elk Creek divide and Pike-Arapaho NF boundary; on W by Continental Divide. (See unit 391.) See "Land Closures & Use Restrictions," page 68.

40* MESA CO.

bounded on N by Colorado River; on E by U.S. 50; on S by Colo. 141 and Dolores River; on W by UT.

41 MESA & DELTA COs.

bounded on N by Colorado River and Colo. 65; on E by Colo. 65, Lands End Rd., Flowing Park Rd. and Mesa-Delta Co. line; on W by U.S. 50.

42 MESA & GARFIELD COs.

bounded on N by Colorado River; on E by South Canyon Creek, divide between Roaring Fork-Crystal River and Baldy Creek-Divide Creek drainages and common point of Mesa-Pitkin-Gunnison Co. lines; on S by Divide Creek-Muddy Creek divide, Divide Creek-Plateau Creek divide and Plateau Creek-Colorado River divide; on W by Colorado River.

43 GARFIELD, PITKIN, EAGLE & GUNNISON COs.

bounded on N by Colorado River; on E by Roaring Fork River and Castle Creek; on S by divide between Roaring Fork-Crystal River drainages, East River-Muddy Creek drainages and McClure Pass; on W by Muddy Creek-Crystal River divide, divide between Roaring Fork-Crystal River drainages and Divide Creek-Baldy Creek drainages and South Canyon Creek.

44 EAGLE CO.

bounded on N by Colorado River and Eagle River; on E by East Lake Creek; on S by Fryingpan River-Eagle River divide; on W by USFS 514 (Red Table Mountain Rd.), CR 10A (Cottonwood Pass Rd.) and Cottonwood Creek.

45 EAGLE & PITKIN COs.

bounded on N by Eagle River from East Lake Creek to Dowd Junction, I-70 from Dowd Junction to Eagle River-Tenmile Creek divide; on E by Eagle River-Tenmile Creek divide; on S by Continental Divide; on W by divide between Chance Creek-North Fork Fryingpan-Cunningham Creek drainages and East Lake Creek.

46 CLEAR CREEK, PARK & JEFFERSON COs.

bounded on N by Pike-Arapaho NF boundary and North Turkey Creek-Elk Creek divide; on E and S by U.S. 285; on W by North Fork of South Platte River and Continental Divide. *See "Land Closures & Use Restrictions," page 68.*

47 EAGLE & PITKIN COs.

bounded on N by Frying Pan River and Ivanhoe Creek; on E by Continental Divide; on S by Colo. 82; on W by Roaring Fork River.

48 LAKE & CHAFFEE COs.

bounded on N by Continental Divide; on E by Tennessee Creek and Arkansas River; on S by Clear Creek and South Fork of Clear Creek; on W by Continental Divide.

49 LAKE, PARK & CHAFFEE COs.

bounded on N by Continental Divide; on E by Colo. 9 and U.S. 285; on S by U.S. 24; on W by Arkansas River and Tennessee Creek.

50 PARK CO.

bounded on N by U.S. 285; on E by CR 77; on S by U.S. 24; on W by U.S. 285.

51 DOUGLAS CO.

bounded on N by Colo. 470; on E by I-25; on S by Douglas-Teller Co. line; on W by South Platte River.

52 DELTA CO.

bounded on N by Delta-Mesa Co. line; on E by Grand Mesa-Gunnison NF boundary, Overland Ditch, West Res. No. 1 and Jay Creek; on S by North Fork of Gunnison River and Colo. 92; on W by Colo. 65.

53 DELTA & GUNNISON COs.

bounded on N by North Fork of Gunnison River, Gunnison CR 12 (Kebler Pass Rd.), Kebler Pass and Ohio Pass; on E and S by Gunnison River-North Fork of Gunnison River divide and Curecanti Pass, Smith Fork-Curecanti Creek divide, Smith Fork-Dyer Creek divide and Delta-Montrose Co. line; on W by Colo. 92.

54 GUNNISON CO.

bounded on N by Gunnison River-North Fork of Gunnison River divide and CR 12 (Kebler Pass Rd.); on E by Colo. 135; on S by U.S. 50, Blue Mesa Res. and Gunnison River; on W by Curecanti Creek.

55 GUNNISON CO.

bounded on N by Gunnison-Pitkin Co. line; on E by Continental Divide; on S by Taylor River-Tomichi Creek divide and Cumberland Pass, USFS 765 (N Quartz Creek Rd.), Quartz Creek Rd. and U.S. 50; on W by Colo. 135, CR 12 (Kebler Pass Rd.), Kebler Pass and Ruby Range Summit.

56 CHAFFEE CO.

bounded on N by Tincup Pass Rd. and Chalk Creek; on E by Arkansas River; on S by South Arkansas River and U.S. 50; on W by Continental Divide.

57 CHAFFEE, PARK & FREMONT COs.

bounded on N by U.S. 24; on E by Kaufman Ridge and Badger Creek; on S and W by Arkansas River.

58 FREMONT & PARK COs.

bounded on N by U.S. 24; on E by Park CRs 59, 102 and Colo. 9; on S by U.S. 50 and Arkansas River; on W by Kaufman Ridge and Badger Creek.

59 PUEBLO, FREMONT, EL PASO & TELLER Cos. bounded on N by U.S. 24; on E by I-25; on S by U.S. 50; on W by Colo. 67 and Phantom Canyon Rd., except portions of Pueblo, Fremont and El Paso counties within Fort Carson Military Reservation. (See unit 591.)

60 MESA & MONTROSE COs.

bounded on N and E by Dolores River; on S by Colo. 90; on W by UT.

61 MESA, MONTROSE, OURAY & SAN MIGUEL COs. bounded on N by Colo. 141; on E by USFS 402 (Divide Rd.) and Dave Wood Rd.; on S by Colo. 62; on W by San Miguel River and Dolores River.

62 DELTA, MESA, MONTROSE & OURAY COS. bounded on N by Colo. 141; on E by Colo. 50 & 550; on S by Colo. 62; on W by Dave Wood Rd. and USFS 402 (Divide Rd.).

63 DELTA, GUNNISON & MONTROSE COs. bounded on N by Colo. 92; on E by Colo. 92, Delta-Montrose Co. line, Smith Fork-Dyer Creek divide, Smith Fork-Curecanti Creek divide, Curecanti Pass and Curecanti Creek; on S and W by Gunnison River.

64 DELTA & MONTROSE COs.

bounded on N and E by Colo. 92 to Gunnison River, south to Morrow Point Res.; on E by Big Blue Creek; on S and W by U.S. 50.

65 GUNNISON, HINSDALE, MONTROSE & OURAY COS. bounded on N by U.S. 50; on E by Big Blue Creek-Cimarron Creek divide; on S by Ouray-San Juan Co. line; on W by Ouray-San Miguel Co. line and Colo. 62 & 550.

66 GUNNISON, HINSDALE & SAGUACHE COs.

bounded on N by Morrow Point Res., Gunnison River and Blue Mesa Res.; on E by Colo. 149, Cebolla Creek, Spring Creek, Cathedral Creek, Groundhog Park and Spring Creek-Cochetopa Creek divide; on S by Continental Divide; on W by Hinsdale-San Juan Co. line, Hinsdale-Ouray Co. line, Cimarron River-Henson Creek divide and Big Blue Creek-Little Cimarron River divide, U.S. 50 and Big Blue Creek.

67 GUNNISON, HINSDALE & SAGUACHE COs.

bounded on N by U.S. 50; on E by Colo. 114 and North Pass; on E and S by Continental Divide; on W by Cochetopa Creek-Spring Creek divide and Groundhog Park, Cathedral Creek, Spring Creek, Cebolla Creek and Colo. 149.

68 SAGUACHE CO.

bounded on N by Colo. 114; on E by U.S. 285; on S by CRs G & 41G, USFS 675 & 676, USFS Trails 796 & 787 and Saguache-Mineral Co. line; on W by Continental Divide.

69 CUSTER & FREMONT COs.

bounded on N by U.S. 50; on E by Colo. 67; on S by Colo. 96; on W by Colo. 69, Grape Creek and Arkansas River.

70 DOLORES, MONTROSE & SAN MIGUEL COs.

bounded on N by Colo. 90, Dolores River, San Miguel River and Colo. 62; on E by Ouray-San Miguel Co. line and San Miguel-San Juan Co. line; on S by San Miguel-Dolores Co. line, Disappointment Creek, Dolores River and Summit Canyon Creek; on W by UT.

71 DOLORES & MONTEZUMA COs.

bounded on N by Disappointment Creek and Dolores-San Miguel Co. line; on E by Dolores-San Juan Co. line, Montezuma-La Plata Co. line and Bear Creek; on S by Colo. 145; on W by USFS 526 (Dolores-Norwood Rd.).

72 DOLORES & MONTEZUMA COs.

bounded on N and E by U.S. 491; on S by NM; on W by UT.

73 MONTEZUMA CO.

bounded on N by Colo. 184 & 145 and Bear Creek; on E by Montezuma-La Plata Co. line; on S by NM; on W by U.S. 491.

74 LAS PLATA & SAN JUAN COS.

bounded on N by Ouray-San Juan Co. line; on E by San Juan-Hinsdale Co. line and Animas River; on S by U.S. 160; on W by Montezuma-La Plata Co. line, Dolores-San Juan Co. line, San Miguel-San Juan Co. line and Ouray-San Juan Co. line.

75 LA PLATA & SAN JUAN COs.

bounded on N and E by Hinsdale-San Juan Co. line, Continental Divide, Los Pinos River-Florida River divide, La Plata CR 240 (Pine River-Florida River Rd.), Bayfield-Vallecito Rd. and Los Pinos River; on S by NM; on W by Animas River.

76 HINSDALE, MINERAL, RIO GRANDE, SAGUACHE & SAN JUAN COS.

bounded on N by Continental Divide, Saguache-Mineral Co. line and USFS Trail 787; on E by La Garita Stock Driveway (ATV trail), USFS 600-3A & 600, Colo. 149 and U.S. 160; on S and W by Continental Divide.

77 ARCHULETA, HINSDALE, LA PLATA & MINERAL COS.

bounded on N by Continental Divide and Piedra River-San Juan River divide; on E by Piedra River-San Juan River divide, Four Mile Creek and San Juan River; on S by U.S. 160; on W by Los Pinos River-Piedra River divide.

78 ARCHULETA, CONEJOS, MINERAL & RIO GRANDE COS. bounded on N and E by Continental Divide; on S by NM; on W by San Juan River, Four Mile Creek and Piedra River-San Juan River divide.

79 MINERAL, RIO GRANDE & SAGUACHE COs. bounded on N by USFS trails 787 & 796, USFS 676 & 675 and

Saguache CRs 41G & G; on E by U.S. 285; on S by U.S. 160; on W by Colo. 149, USFS 600 & 600-3A and La Garita Stock Driveway (ATV trail).

- 80 ALAMOSA, CONEJOS, MINERAL & RIO GRANDE COS. bounded on N by U.S. 160; on E by Rio Grande; on S by La Jara Creek, Alamosa River, USFS 250 & 380 and Elwood Pass; on W by Continental Divide.
- 81 ALAMOSA, ARCHULETA, CONEJOS & RIO GRANDE COS. bounded on N by USFS 380 & 250, Alamosa River and La Jara Creek; on E by Rio Grande; on S by NM; on W by Continental Divide.

82 ALAMOSA & SAGUACHE COs.

bounded on N by Poncha Pass; on N and E by Rio Grande-Arkansas River divide; on S by Alamosa-Costilla Co. line and U.S. 160; on W by Colo. 17 and U.S. 285.

83 ALAMOSA, COSTILLA & HUERFANO COs. bounded on N by U.S. 160 and Alamosa-Costilla Co. line; on E by Costilla-Huerfano Co. line and Sangre de Cristo-Culebra Range; on S by NM; on W by Rio Grande River.

84 CUSTER, FREMONT, HERFANO & PUEBLO COs. bounded on N by U.S. 50; on E by I-25 and Colo. 1; on S by Colo. 69; on W by Colo. 96 & 67.

85 HUERFANO & LAS ANIMAS COs.

bounded on N by Colo. 69; on E by I-25; on S by Colo. 12 and North and West forks of Purgatoire River; on W by Sangre de Cristo divide and Huerfano CRs 570, 572 (Pass Creek Rd.) & 555 (Muddy Creek Rd.).

86 FREMONT, CUSTER & CHAFFEE COs.

bounded on N by U.S. 50, South Arkansas River and Arkansas River; on E by Colo. 69 and Fremont CR 27; on S by Huerfano-Custer Co. line; on W by Sangre De Cristo divide and U.S. 285.

87 LARIMER & WELD COs.

bounded on N by WY; on E by Weld CRs 390 (Keota-Grover Rd.) & 105 between Keota and Colo. 14; on S by Colo. 14; on W by I-25.

88 WELD CO.

bounded on N by WY and NEB; on E by Colo. 71; on S by Colo. 14; on W by CRs 390 (Keota-Grover Rd.) & 105 (between Keota and Colo. 14).

89 WELD & LOGAN COs.

bounded on N by NEB; on E by Colo. 113 and U.S. 138; on S by Colo. 14; on W by Colo. 71.

90 LOGAN & SEDGWICK COs.

bounded on N by NEB; on E and S by U.S. 138; on W by Colo. 113.

91 LOGAN CO.

bounded on N by U.S. 138; on E by Red Lion Rd. (CR 93); on S by I-76 and U.S. 6; on W by U.S. 138.

92 LOGAN & SEDGWICK COs.

bounded on N by U.S. 138 and NEB; on E and S by I-76; on W by Red Lion Rd. (Logan CR 93).

93 LOGAN, SEDGWICK & PHILLIPS COs. bounded on N by I-76; on N and E by NEB state line; on S by U.S. 6; on W by I-76.

94 LARIMER, ADAMS & WELD COS. bounded on N by Colo. 14; on E by U.S. 85 & 34, Weld CR 49 (Hudson-Keenesburg Cutoff) and I-76; on S by Colo. 7; on W by I-25.

95 WELD, LOGAN, MORGAN & WASHINGTON COS. bounded on N by Colo. 14; on E and S by U.S. 6, Logan CRs 6 & 17.7, Washington CR 58, Morgan CR W.7, 2nd Street in Snyder, Colo. 71, Morgan CRs W.5, 28, W, 13.5 & W.5 and Colo. 144; on W by Morgan CR 2, Morgan CR KK/Weld CR 74 and Weld CR 105.

96 LOGAN, WASHINGTON & MORGAN COs.

bounded on N by Colo. 144, Morgan CRs W.5, 13.5, W, 28 & W.5, Colo. 71, Morgan CR W.7 (becomes Washington CR 58 at Co. line), Washington CR 58 (becomes Logan CR 17.7 at Co. line), Logan CRs 17.7 & 6 and U.S. 6; on E and S by U.S. 6 and I-76; on W by Colo. 144.

- 97 LOGAN, WASHINGTON & MORGAN COs. bounded on N and E by Colo. 61; on S by U.S. 34; on W by I-76.
- **98** LOGAN, PHILLIPS, YUMA & WASHINGTON COs. bounded on N by Colo. 6; on E by NEB; on S by U.S. 34; on W by Colo. 61.
- **99** WELD, MORGAN & ADAMS COS. bounded on N by I-76; on E by Colo. 71; on S by U.S. 36; on W by Colo. 79 and 144th Ave.; on S and W by Adams CR 25N, 152nd Ave. and I-76; on W by I-76.

100 WASHINGTON & MORGAN COs.

bounded on N by U.S. 34; on E by Colo. 61; on S by U.S. 36; on W by Colo. 71.

101 WASHINGTON & YUMA COs.

bounded on N by U.S. 34; on E by U.S. 385, Yuma CR 26, Colo. 59, Yuma CRs 16, C & 9 (becomes Washington CR 9 at Co. line) and Washington CRs 9, YY & 7; on S by U.S. 36; on W by Colo. 61.

102 WASHINGTON & YUMA COs.

bounded on N by U.S. 34; on E by NEB and KS; on S by U.S. 36; on W by Washington CRs 7, YY, & 9 (becomes Yuma CR 9 at Co. line), Yuma CRs 9, C & 16, Colo. 59, Yuma CR 26 and U.S. 385.

103 YUMA CO.

bounded on N by U.S. 36; on E by KS; on S by Kit Carson-Yuma Co. line; on W by U.S. 385.

104* DENVER, ADAMS, ARAPAHOE, DOUGLAS & ELBERT COs.

bounded on N by Colo. 7, I-76, 152nd Ave., Adams CR 25N and 144th Ave.; on E by Colo. 79, Colo. 36 (Arapahoe CR 137), Kiowa-Bennett Mile Rd., Elbert CRs 53, 166 & 45–49, Colo. 86 and Elbert CR 25–41; on S by Elbert-Douglas-El Paso Co. lines; on W by I-25.

105 ADAMS, ARAPAHOE & ELBERT COs.

bounded on N by U.S. 36; on E by I-70; on S by U.S. 24 and Elbert-El Paso Co. line; on W by Arapahoe CR 137 (Kiowa-Bennett Mile Rd.), Elbert CRs 53, 166, & 45–49, Colo. 86 and Elbert CR 25–41.

106 ARAPAHOE, ELBERT, WASHINGTON & LINCOLN COs. bounded on N by U.S. 36; on E by Colo. 71; on S and W by I-70.

107 WASHINGTON, LINCOLN & KIT CARSON COs. bounded on N by U.S. 36; on E by Colo. 59; on S by I-70; on W by Colo. 71.

109 WASHINGTON, YUMA & KIT CARSON Cos. bounded on N by U.S. 36; on E by U.S. 385, Yuma-Kit Carson Co. line and KS; on S by I-70; on W by Colo. 59.

110 EL PASO CO.

bounded on N by Douglas-Elbert-El Paso Co. lines; on E by U.S. 24 and CR 523 (Calhan Hwy.); on S by Colo. 94; on W by I-25.

111 EL PASO, LINCOLN & ELBERT COS. bounded on N by U.S. 24; on E by Colo. 71; on S by Colo. 94; on W by U.S. 24 and El Paso CR 523 (Calhan Hwy).

112 LINCOLN CO. bounded on N by U.S. 40; on E by Co. Primary 109; on S by Colo. 94; on W by Colo. 71.

113 LINCOLN & CHEYENNE COS. bounded on N by U.S. 40; on E by Cheyenne CR 8; on S by Colo. 94; on W by Co. Primary 109.

114 LINCOLN, KIT CARSON & CHEYENNE COS. bounded on N by I-70; on E by Flagler-Wildhorse Rd. (CRs 5, G, 6, A [Kit Carson Co. line], GG [Cheyenne Co. line] & 9); on S and W by U.S. 40.

115 KIT CARSON & CHEYENNE COs. bounded on N by I-70; on E by Colo. 59; on S by U.S. 40; and W by Flagler-Wildhorse Rd.

- **116 KIT CARSON & CHEYENNE COs.** bounded on N by I-70; on E by U.S. 385; on S by U.S. 40; on W by Colo. 59.
- 117 KIT CARSON & CHEYENNE COs. bounded on N by I-70; on E by KS; on S by U.S. 40; on W by U.S. 385.
- **118** EL PASO CO. bounded on N by Colo. 94; on E by Yoder Rd., Shear Rd. and Boone Rd.; on S by Hanover Rd., Finch Rd. and Myers Rd.; on W by I-25.

119 EL PASO & LINCOLN COs.

bounded on N by Colo. 94; on E by Colo. 71; on S by Crowley-Lincoln and El Paso-Pueblo Co. lines; on W by Yoder Rd., Shear Rd. and Boone Rd.

120 LINCOLN, CROWLEY & KIOWA COs.

bounded on N by Colo. 94; on E by Co. primary roads 109, 1 & 2 and Secondary Rd. 35; on S by Colo. 96; on W by Colo. 71.

121 CHEYENNE, LINCOLN & KIOWA COS.

bounded on N by Colo. 94 and U.S. 40; on E by U.S. 287; on S by Colo. 96; on W by Co. primary roads 109, 1 & 2 and Secondary Rd. 35.

122 CHEYENNE & KIOWA COs.

bounded on N by U.S. 40; on E by KS; on S by Colo. 96; on W by U.S. 287.

123 EL PASO & PUEBLO COs.

bounded on N by Hanover Rd., Finch Rd. and Myers Rd.; on E by Yoder Rd., Shear Rd. and Boone Rd.; on S by Arkansas River; on W by I-25.

124 CROWLEY & PUEBLO COs.

bounded on N by Lincoln-Crowley and El Paso-Pueblo Co. lines; on E by Colo. 71; on S by Arkansas River; on W by Yoder-Boone Rd.

125 CROWLEY, KIOWA, BENT & OTERO COs.

bounded on N by Colo. 96; on E by Kiowa CR 19 and Bent CR 14 to Bent CR HH, S on Bent CR 15 to Arkansas River; on S by Arkansas River; on W by Colo. 71.

126 KIOWA, BENT & PROWERS COs.

bounded on N by Colo. 96; on E by U.S. 287; on S by Arkansas River; on W by Kiowa CR 19 and Bent CR 14 to Bent CR HH, S on Bent CR 15 to Arkansas river.

127 KIOWA & PROWERS COs.

bounded on N by Colo. 96; on E by KS; on S by Arkansas River; on W by U.S. 287.

128* PUEBLO, HUERFANO, LAS ANIMAS & OTERO COs.

bounded on N by Arkansas River; on E by Colo. 167; on S by Colo. 10; on W by I-25.

129* OTERO CO.

bounded on N and E by Arkansas River; on S by Colo. 10; on W by Colo. 167.

130 OTERO & BENT COs.

bounded on N by Arkansas River; on E by Colo. 101, Pritchett-Las Animas improved Rd. and U.S. 50; on S by Bent-Las Animas & Bent-Baca Co. lines; on W by Colo. 109.

131 ROUTT & RIO BLANCO COs.

bounded on N by U.S. 40; on E by Colo. 131; on S by Routt CRs 15, 132, 25, 132A & 29; on W by Fish Creek, Trout Creek and Routt CR 179.

132 PROWERS CO.

bounded on N by Arkansas River; on E by KS; on S by Prowers CRs D & F; on W by U.S. 287.

133 HUERFANO, PUEBLO & LAS ANIMAS COs.

bounded on N by Colo. 10; on E by Colo. Interstate Gas Pipeline Rd.; on S by Apishapa River; on W by I-25.

134 LAS ANIMAS CO.

bounded on N by Apishapa River; on E by Colo. Interstate Gas Pipeline Rd.; on S by U.S. 350; on W by I-25.

135 LAS ANIMAS, PUEBLO & OTERO COs.

bounded on N by Colo. 10 and Arkansas River; on E by Colo. 109 (N of Purgatoire River) and Purgatoire River (S of Colo. 109); on S by Las Animas-Otero Co. line, N boundary of U.S. Army Pinon Canyon Maneuver Site and U.S. 350; on W by Colo. Interstate Gas Pipeline Rd.

136 OTERO, BENT & LAS ANIMAS COs.

bounded on N by Colo. 109 and Purgatoire River; on E by Colo. 109; on S by U.S. 160; on W by Chacuaco Creek and Purgatoire River.

137 LAS ANIMAS & BACA COs.

bounded on N by Bent-Las Animas & Bent-Baca Co. lines; on E by Pritchett-Las Animas improved Rd. and U.S. 160; on S by U.S. 160; on W by Colo. 109.

LANDS

138 BACA CO.

bounded on N by Baca-Bent & Baca-Prowers Co. lines; on E by U.S. 287; on S by U.S. 160; on W by Pritchett-Las Animas improved Rd.

139 BACA CO.

bounded on N by Prowers CRs D & F; on E by KS; on S by Baca CR M; on W by U.S. 287.

140 LAS ANIMAS CO.

bounded on N by U.S. 160; on E by Colo. 389; on S by NM; on W by I-25.

141 LAS ANIMAS CO.

bounded on N by W and S boundaries of U.S. Army Pinon Canyon Maneuver Site and Colo. Interstate Gas Pipeline Rd.; on E by Purgatoire River and San Francisco Creek; on S by U.S. 160; on W by U.S. 350.

142 LAS ANIMAS CO.

in U.S. Army Piñon Canyon Maneuver Site.

143 LAS ANIMAS CO.

bounded on N by U.S. 160; on E by Baca-Las Animas Co. line; on S by OK & NM; on W by Colo. 389.

144 BACA CO.

bounded on N by U.S. 160; on E by U.S. 287; on S by OK; on W by Baca-Las Animas Co. line.

145 BACA CO.

bounded on N by CR M; on E by KS; on S by OK; on W by U.S. 287.

146 BENT & PROWERS COs.

bounded on N by Arkansas River; on E by U.S. 287; on S by Prowers-Baca & Bent-Baca Co. lines; on W by Colo. 101 and Pritchett-Las Animas improved Rd. and U.S. 50.

147 LAS ANIMAS CO.

bounded on N by Las Animas-Otero Co. line; on E by Purgatoire River and Chacuaco Creek; on S by U.S. 160; on W by San Francisco Creek, Purgatoire River, Colo. Interstate Gas Pipeline Rd., east boundary of U.S. Army Piñon Canyon Maneuver Site.

161 JACKSON CO.

bounded on N by WY; on E by Colo. 125; on S by Colo. 14, CRs 12W & 16, Lone Pine Creek and Continental Divide; on W by Continental Divide.

171 JACKSON CO.

bounded on N and E by Colo. 14 and Jackson-Larimer Co. line; on S by Jackson-Grand Co. line; on W by Colo. 125.

181 GRAND CO.

bounded on N by Continental Divide; on E by Poison Creek and Main Fork of Troublesome Creek; on S by Colorado River; on W by Colo. 9 and U.S. 40.

191 LARIMER CO.

bounded on N by WY; on E by U.S. 287; on S by Colo. 14; on W by CRs 69, 68C, 74E (Red Feather Lakes Rd.), 67J, 179, 80C (Cherokee Park Rd.) & 59.

201 MOFFAT CO.

bounded on N by WY; on E by CR 10N (Irish Canyon Rd.), Colo. 318 and CR 10; on S by CR 34 and Green River; on W by UT.

211 MOFFAT & RIO BLANCO COS.

bounded on N by U.S. 40 and Yampa River; on E by Colo. 13; NEW on S by Colo. 13 and Colo. 64; on W by Rio Blanco CR 7 and Moffat CR 57.

214* ROUTT CO.

bounded on N by Little Snake-Elk River divide; on E by CR 129; on S by U.S. 40; on W by Wolf Creek, Wolf Mountain, along Elk River-Elkhead Creek divide.

231 ROUTT, RIO BLANCO & GARFIELD COs.

bounded on N by Routt CRs 29, 132A, 25, 132 & 15; on E by Colo. 131; on S by Bear River; on W by Williams Fork-Yampa River divide to Dunkley Pass, Rio Blanco CRs 8 & 19 and Routt CR 55.

301 MOFFAT CO.

bounded on N by CRs 5, 3 & 108; on E by Colo. 13; on S by Yampa River; on W by CR 17.

361 EAGLE & GRAND COs.

bounded on N by Colorado River from Elk Creek to Inspiration Point; on E by Gore Range divide; on S and W by Piney Ridge to Elk Creek, following Piney Ridge to Eagle's Nest Wilderness boundary and Gore Range divide (Elliott Ridge).

371 SUMMIT CO.

bounded on N by Cataract Creek; on E by Green Mountain Reservoir and Blue River; on S by I-70; on W by Gore Range divide.

391* JEFFERSON CO.

bounded on N by I-70; on E by I-25; on S by Colo. 470, CRs 124 (Deer Creek Canyon) & 122 (South Turkey Creek) and U.S. 285; on W by CR 73 and Colo. 74. (*See unit 39.*)

411 MESA & DELTA COs.

bounded on N by Delta-Mesa Co. line, Flowing Park Rd. and Lands End Rd.; on E by Colo. 65 & 92; on S by U.S. 50.

421 MESA & GARFIELD COs.

bounded on N by Colorado River-Plateau Creek divide; on E by Divide Creek-Buzzard Creek divide; on S by Mesa-Delta Co. line; on W by Colo. 65.

441 MOFFAT & ROUTT COs.

bounded on N by USFS 42; on E by Elkhead Creek-Elk River divide and Wolf Creek; on S by U.S. 40; on W by Elkhead Creek.

444 EAGLE, GARFIELD & PITKIN COs.

bounded on N by Colorado River, Cottonwood Creek, Eagle CR 10A (Cottonwood Pass Rd.), USFS 514 (Red Table Mountain Rd.) and Fryingpan-Eagle River divide; on E by divide between Lime Creek and North Fork of Fryingpan River and its tributaries and Cross Creek-Homestake Creek drainages; on S by Ivanhoe Creek and Fryingpan River; on W by Roaring Fork River.

461* JEFFERSON & PARK COs.

bounded on N by Jefferson CRs 122 (South Turkey Creek Canyon) & 124 (Deer Creek Canyon) and Colo. 7 & 470; on E by South Platte River; on S by North Fork of South Platte River; on W by U.S. 285.

471 PITKIN CO.

bounded on N by Roaring Fork and Colo. 82; on E by Continental Divide; on S by Roaring Fork River-Taylor River divide; on W by Castle Creek.

481 CHAFFEE CO.

bounded on N by South Fork of Clear Creek and Clear Creek; on E by Arkansas River; on S by Chalk Creek and Tincup Pass Rd. from St. Elmo; on W by Continental Divide.

500 PARK CO.

bounded on N by Continental Divide; on E by North Fork of South Platte River; on S by U.S. 285; on W by Colo. 9. See "Land Closures & Use Restrictions," page 68.

501 PARK & JEFFERSON COs.

bounded on N by U.S. 285 and North Fork of South Platte River; on E by South Platte River; on S by U.S. 24; on W by Park CR 77. See "Land Closures & Use Restrictions," page 68.

511 TELLER, EL PASO & PARK COs.

bounded on N by Douglas Co. line; on E by I-25; on S by U.S. 24; on W by South Platte River, except on U.S. Air Force Academy.

512 EL PASO CO.

bounded on N by north boundary of U.S. Air Force Academy; on E by I-25; on S and W by south and west U.S. Air Force Academy boundaries. See Air Force Academy (AFA), page 60.

521 GUNNISON & DELTA COs.

bounded on N by Delta-Mesa Co. line and Gunnison-Mesa Co. line; on E by Gunnison-Pitkin Co. line, White River-Gunnison NF boundary and Ruby Range Summit; on S by Gunnison CR 12 (Kebler Pass Rd.) and North Fork of Gunnison River; on W by Jay Creek, West Res. No. 1, Overland Ditch and Grand Mesa-Gunnison NF boundary.

551 GUNNISON & SAGUACHE COs.

bounded on N by U.S. 50, Quartz Creek Rd., North Quartz Creek Rd. and Taylor River-Tomichi Creek divide; on E by Continental Divide; on S and W by Colo. 114.

561 CHAFFEE & SAGUACHE COs.

bounded on N by U.S. 50; on E by U.S. 285; on S by Arkansas River-Rio Grande drainage divide; on W by Continental Divide.

581 PARK, TELLER & FREMONT COs.

bounded on N by U.S. 24; on E by Colo. 67 and Phantom Canyon Rd.; on S by U.S. 50; on W by Colo. 9 and Park CRs 59 and 102.

591 PUEBLO, FREMONT & EL PASO COs.

on Fort Carson Military Reservation land. See Fort Carson on page 60.

681 SAGUACHE CO.

bounded on N by Continental Divide and Arkansas River Divide between North Pass and Poncha Pass; on E by U.S. 285; on S by U.S. 285 and Colo. 114; on W by Colo. 114.

682 SAGUACHE CO.

bounded on N by U.S. 285; on E by Colo. 17; on S by CR G; on W by U.S. 285.

691 CUSTER & FREMONT COs.

bounded on N by Arkansas River and U.S. 50; on E and S by Arkansas River and Grape Creek and Arkansas River; on W by Colo. 69, U.S. 50 and Fremont CR 27.

711 DOLORES, MONTEZUMA & SAN MIGUEL COS.

bounded on N by Summit Canyon Creek, Dolores River and Disappointment Creek; on E by USFS 526 (Dolores-Norwood Rd.); on E and S by Colo. 145; on S by Colo. 184; on W by U.S. 491 and UT.

741 LA PLATA CO.

bounded on N by U.S. 160; on E by Animas River; on S by NM; on W by Montezuma-La Plata Co. line.

751 ARCHULETA, HINSDALE, LA PLATA & SAN JUAN COS. bounded on N by Continental Divide; on E by Los Pinos River-Piedra River divide; on S by NM; on W by Los Pinos River, CRS 501 (Bayfield-Vallecito Rd.) & 240 (Pine River-Florida River Rd.) and Los Pinos River-Florida River divide.

771 ARCHUELTA CO.

bounded on N by U.S. 160; on E by San Juan River; on S by NM; on W by Los Pinos River-Piedra River divide.

791 ALAMOSA, RIO GRANDE & SAGUACHE COs. bounded on N by CR G; on E by Colo. 17; on S by U.S. 160; on W by U.S. 285.

851 COSTILLA & LAS ANIMAS COS.

bounded on N by West and North forks of Purgatoire River and Colo. 12; on E by I-25; on S by NM; on W by Sangre de Cristo divide.

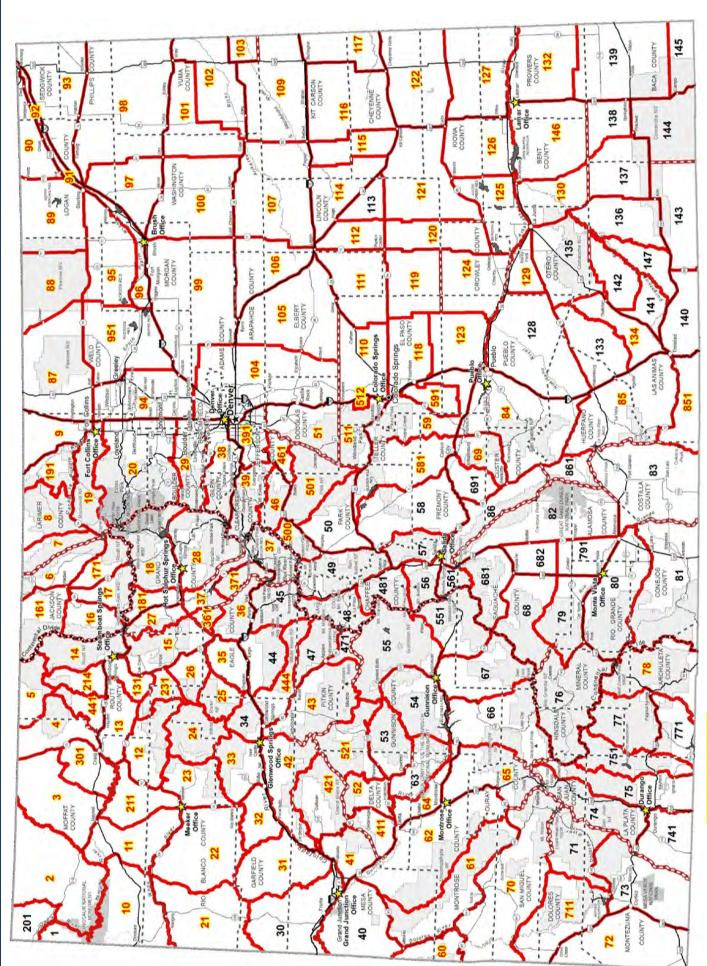
861 HUERFANO CO.

bounded on N by Custer-Huerfano Co. line; on E by Colo. 69, CRs 555 (Muddy Creek Rd.), 570 & 572 (Pass Creek Rd.); on S and W by Sangre de Cristo divide.

951 WELD & MORGAN COs.

bounded on N by Colo. 14; on E by Weld CR 105, Morgan CR KK/Weld CR 74, Morgan CR 2 and Colo. 144; on S by I-76; on W by Weld CR 49 and U.S. 34 & U.S. 85.







Printed for free distribution by: **COLORADO PARKS AND WILDLIFE** 6060 Broadway, Denver, CO 80216 303-297-1192

cpw.state.co.us



ONLINE BROCHURE

NOTICE: This brochure includes information on big-game hunting. It is not a legal notice nor a complete collection of hunting regulations and laws. It is a condensed guide issued for hunters' convenience. Copies of statutes and regulations can be obtained from a Colorado Parks and Wildlife region or area office, or at **cpw.state**. **co.us/regulations**. For questions, call CPW at 303-297-1192.

2022 BIG GAME

PRIMARY LIMITED LICENSE DRAW

MARCH 1Applications accepted and qualifying licenses
available for purchase starting on this date.APRIL 5Application & correction deadline, 8 p.m. MTMAY 31-
JUNE 3Draw results posted online
(check your online account)JUNE 17License payment deadline, midnight MTJUNE 7-24Licenses in the mail

SECONDARY LIMITED LICENSE DRAW

Secondary draw applications accepted **JUNE 21** starting on this date. Secondary draw application & correction JULY 5 deadline, 8 p.m. MT Secondary draw results posted online JULY 7 (check your online account) Secondary draw license payment **JULY 21** deadline, midnight MT **JULY 29** Secondary draw licenses in the mail **LEFTOVER & OVER-THE-COUNTER LICENSES** Remaining (leftover) limited licenses on sale AUG. 2 online, in person and by phone, **9 a.m. MT**

AUG. 2 Over-the-counter licenses on sale, 9 a.m. MT

Take a friend hunting.



REPORT POACHERS

OPERATION GAME THIEF: 1-877-265-6648 • EMAIL: GAME.THIEF@STATE.CO.US

Earn a reward payment for reporting wildlife violations by calling Operation Game Thief. Callers can remain anonymous.

(This number is not for information requests or emergencies.)

