

Economic Benefits of the Global Positioning System (GPS)

August 6, 2019

Alan C. O'Connor Michael P. Gallaher



RTI International





RTI International is an independent, nonprofit research institute dedicated to improving the human condition. We combine scientific rigor and technical expertise in social and laboratory sciences, engineering, and international development to deliver solutions to the critical needs of clients worldwide.

RTI's Innovation Economics Program

- Qualitative and quantitative analysis to
 - understand and communicate results from existing initiatives,
 - guide future ones, and
 - identify best practices and lessons learned
- Approaches
 - benefit-cost analysis
 - impact assessment
 - evaluation and performance management
 - strategic planning
 - innovation policy analysis
 - economic development analysis

- Current and recent sponsors
 - Alberta Innovates
 - Bill & Melinda Gates Foundation
 - Canada Foundation for Innovation
 - Canadian Institutes of Health Research
 - CSIRO
 - Department of Commerce
 - Department of Energy
 - Department of Homeland Security
 - Environmental Protection Agency
 - Gordon & Betty Moore Foundation
 - National Institutes of Health
 - National Institute of Standards & Technology
 - National Institute of Food & Agriculture
 - New York Academy of Sciences
 - Richard King Mellon Foundation
 - U.S. Agency for International Development

Talk Outline



- Summary
- Motivation for the analysis
- Scope
- Approach
- Retrospective benefits
- Potential impacts of a GPS disruption
- Perspectives on ROI
- Concluding remarks

O'Connor, A.C., Gallaher, M.P., Clark-Sutton, K., Lapidus, D., Oliver, Z.T., Scott, T.J., Wood, D.W., Gonzalez, M.A., Brown, E.G., and Fletcher, J. 2019, June. *Economic Benefits of the Global Positioning System (GPS)*. RTI Report Number 0215471. Sponsored by the National Institute of Standards and Technology. Research Triangle Park, NC: RTI International.

The Private-Sector Value of the Global Positioning System (GPS)

- \$1.4 trillion in economic benefits since 1984 for 10 sectors
 - Productivity, efficiency gains
 - Lower environmental emissions, improved public health and safety
 - Enjoyment of location features of personal devices
- Most benefits have accrued since 2010, from innovation initiated in the 1950s and 1960s
- >\$1 billion per day in losses in the event of a GPS outage
- Study offers insights into the relationships between public investments, private-sector innovation, and time

Motivation: Understanding the Private-Sector Benefits of Federal Laboratory Innovation

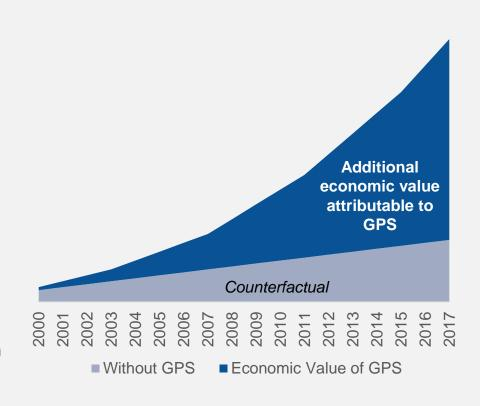
- GPS delivers an extremely precise positioning, navigation, and timing signal used in countless applications in many industries
 - Positioning (e.g., precision agriculture, professional surveying, mining, oil & gas)
 - Navigation (e.g., telematics, location services)
 - Timing (e.g., electricity, high-frequency trading, telecommunications)
- GPS has its foundations in federal laboratory research programs
 - Vanguard, Transit, System 621B, Timation
 - Atomic clock research
 - Public-private collaboration and technology transfer
- Even the term "GPS" has entered the American vernacular.
- What does the experience of GPS tell us about the role of technologies like GPS and federal laboratories in the innovation cycle?

Study Scope

- Economic analysis has an important role in the evaluation and strategic planning cycle
 - 4 A's: accountability, analysis and learning, allocation, advocacy (communications)
 - Informs decision-making, policy, practices, and investments
- Key objectives
 - 1. Quantify the retrospective benefits of GPS from 1984 to 2017
 - 2. Characterize the role of federal laboratory research and technology transfer
 - 3. Quantify the potential impacts of a disruption in GPS service today
- Potential impacts of GPS service disruption was added after research begun
 - Motivated by emergent policy and planning questions
 - 30-day period of disruption specified by Department of Commerce
 - Assumes all satellite constellations are disrupted (e.g., GLONASS, BeiDou, Galileo)
- Focus was on private-sector use; GPS's defense and geopolitical value was out of scope

Measuring Retrospective Economic Benefits

- Benefits categories
 - Productivity, efficiency
 - Environmental emissions
 - Public health and safety
 - Personal enjoyment and satisfaction
- Benefits measured relative to a counterfactual (next best technology alternative)
 - Assumed that Loran or other methods/tools would have been available
 - Only industries/applications requiring GPS's incremental precision/accuracy included
 - Counterfactuals varied by industry/application



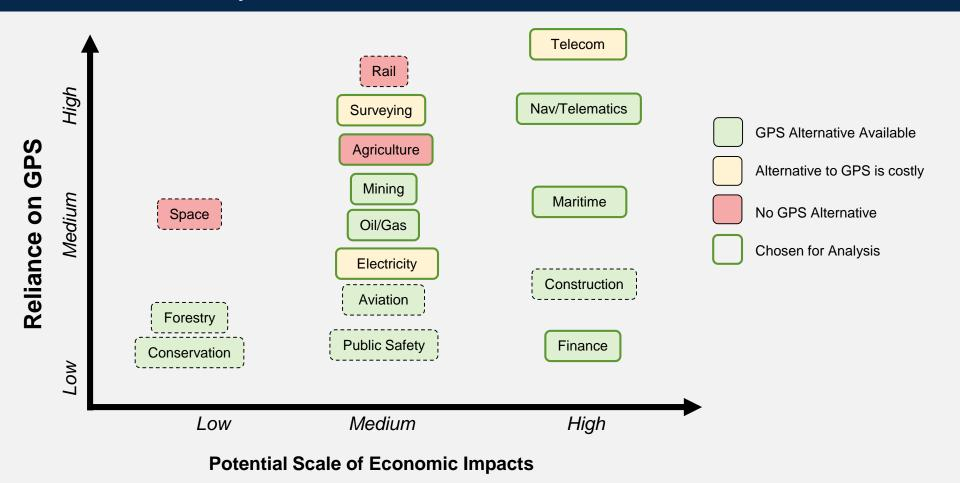
Relative Performance of GPS and Other Technologies

- This study considers a wide variety of alternative PNT signals depending on the sector, though a Loran-based signal was the most common
 - Loran-C
 - eLoran
 - Pseudolites (e.g. Locata)
 - RFID
 - SLAM
- Additionally, we considered each sector in the context of the appropriate GPS augmentation (rather than the accuracy of a raw GPS signal)
 - Differential GPS
 - Assisted GPS
 - GPS Real Time Kinematics (RTK)

Performance of GPS and Loran-based PNT

	Loran-C	eLoran	GPS
Frequency	1 x 10 ⁻¹¹ frequency stability	1 x 10 ⁻¹¹ frequency stability	1 x 10 ⁻¹³ frequency stability
Timing	100 ns	10–50 ns	10 ns
Positioning (meters)	18–90 m	8–20 m	1 cm – 5 m depending on augmentation

GPS Reliance by Sector



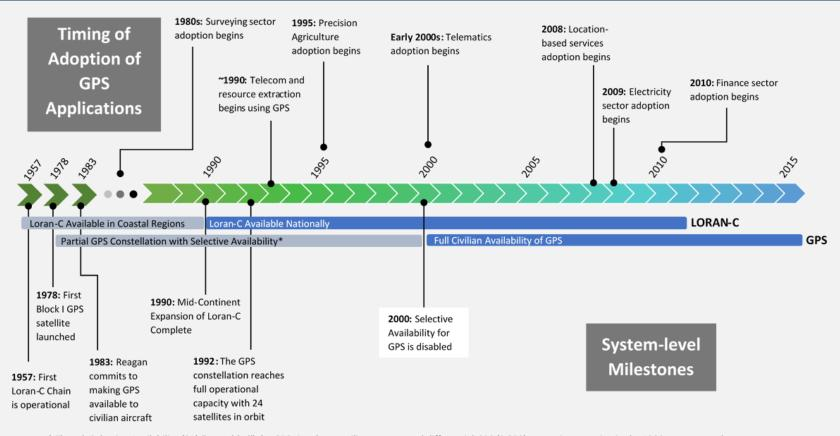
Final Industry Selection and Application Focus

Sector	Specific Analytical Focus		
Agriculture	Precision agriculture technologies and practices		
Electricity	Electrical system reliability and efficiency		
Finance	High-frequency trading		
Location-based services	Smartphone apps and consumer devices that use location services to deliver services and experiences		
Mining	Efficiency gains, cost reductions, and increased accuracy		
Maritime	Navigation, port operations, fishing, and recreational boating		
Oil and gas	Positioning for offshore drilling and exploration		
Surveying	Productivity gains, cost reductions, and increased accuracy in professional surveying		
Telecommunications	Improved reliability and bandwidth utilization for wireless networks		
Telematics	Efficiency gains, cost reductions, and environmental benefits through improved vehicle dispatch and navigation		

Data Collection & Analysis

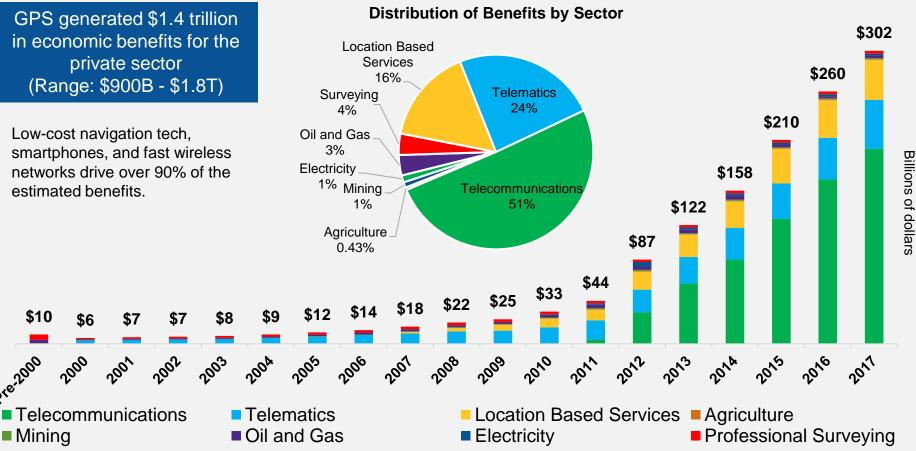
- Primary data collection
 - About 200 interviews with GPS experts, mostly outside of the public sector
 - Representative survey of 1,000 American smartphone users
 - Survey supported by the National Professional Surveyors Association
- Economic models integrated
 - Expert opinion about GPS alternatives, by sector, by application
 - Relative technical performance of using GPS for PNT versus technology alternatives
 - Industry data
 - Timing and estimated adoption of GPS-enabled applications
 - Adjustments to minimize double counting of impacts across sectors
- Because of measurement error, recommend interpreting results as a rough order of magnitude

Timeline of Key Milestones



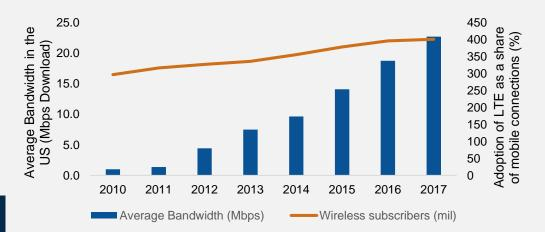
^{*} Though Selective Availability (SA) "scrambled" the GPS signal, non-military users used differential GPS (DGPS) corrections starting in the 1980s to remove the distortion and improve positioning accuracy. By the mid-1990s, SA was rendered mostly useless by DGPS.

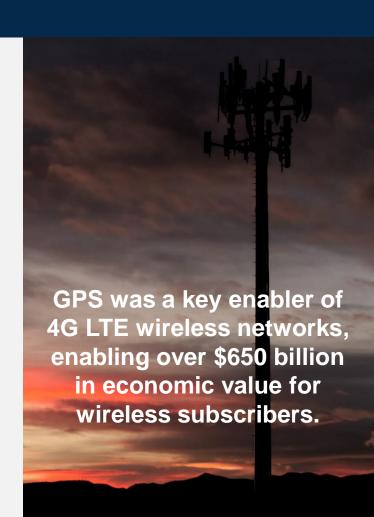
Retrospective Benefits of GPS (\$billions)



Telecommunications

- Drivers of GPS adoption in telecom
 - Digitization of switching networks
 - Industry fragmentation
 - · Growth in demand for high-speed wireless data service
- Benefits
 - Enabled increasing complexity and performance
 - Increased competition and interoperability
 - · High-speed wireless data
- Methods: Consumer willingness to pay captures both quantifiable and intrinsic benefits unlocked by GPS

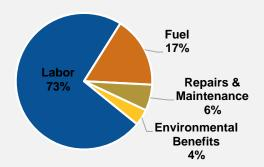




Telematics

- 9.4 million commercial vehicles in the United States use a telematics service
 - Parcel delivery and freight
 - Utilities
 - Telecom field technicians
 - Home services
- Benefits
 - optimize navigation;
 - · manage dispatch efficiently; and
 - monitor driver behavior

Distribution of Benefits from Telematics





In 2017, the telematics sector enabled over \$50 billion in economic benefits and reduced CO2 emissions by nearly 11 million metric tons.

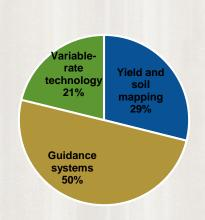
Precision Agriculture

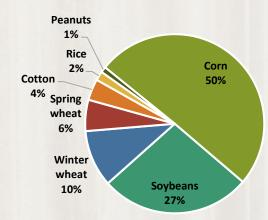


Since 1998, GPS adoption in agriculture has yielded over \$5.8 billion in economic benefits

- Precision agriculture technologies leverage GPS with augmentations to achieve accuracies as low as 5 cm
- Adoption varies widely by crop
- This study monetizes efficiency benefits, but PA may also result in lower food prices, reduced work stress for farmers, and reduced use of agrochemicals

Distribution of benefits by technology and crop



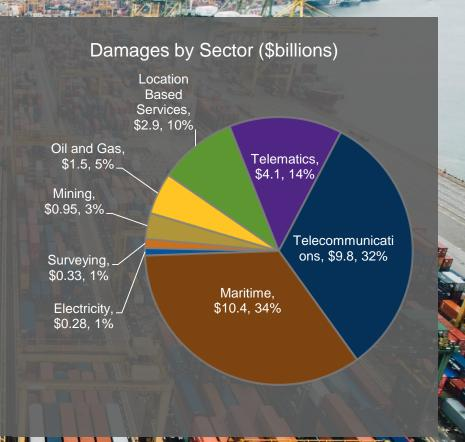


Measuring the Potential Impacts of a GPS Disruption

- Alternate view of understanding the value of GPS today
- Differs from retrospective benefits assessment
 - Considers hold over and access to readily-available alternatives
 - Does not consider the long-term development of alternate systems or mitigation strategies occurring in response to the disruption
- Some industries adopted GPS out of convenience, but legacy approaches may no longer be in use
 - Finance (high-frequency trading)
 - Maritime industries
- Industry coverage differs, as does the relative magnitude of potential impacts by sector

A 30-day widespread outage could erode >\$1 billion in economic value per day

- A widespread outage of GPS would result in \$30.3 billion in economic damages over 30 days.
- During planting season, economic damages in the **agriculture** sector could increase 30-day losses to \$15 billion due to lower yields.
- An outage in the maritime sector could initially bring some ports to a standstill.
- Wireline telecommunications services would be largely unaffected, but wireless networks would slowly degrade in performance over the course of the outage.
- Loss of GPS-based navigation and telematics would result in lost efficiencies and increased fuel consumption in commercial fleets.



In the Maritime Sector Interruptions in Port Operations Account for the Majority of the Impacts



Perspectives on Return on Investment

- Comprehensive R&D and operations costs unclear at this time
 - Investments from 1958, over several agencies, several laboratories....
 - Interrelated defense and non-defense investments
 - Primary mission is defense
 - Roughly \$1.3 billion per year (2017\$) since 2010 [development, procurement, operations]
- What is clear: making GPS available to the public sector was a good idea

Scenario	Benefits to Costs
All GPS expenditures and private- sector benefits since 2010	100 to 1
25% of GPS expenditures and all benefits since 2010	400 to 1
40% of GPS expenditures and all benefits since 2010	250 to 1
Assume expenditures are the same per year, and compare to private benefits since 1984	10 to 1

Assumes 7% real discount rate, with \$1.3 billion in constant annual expenditure (2017\$). Costs occur at the beginning of a period and benefits at the end. For discussion purposes only.

Science Investments, Private-Sector Innovation, and Time

- Key milestones
 - Cesium clock R&D at NIST beginning in the 1950s
 - Successive satellite navigation programs from 1958, culminating in NAVSTAR GPS in 1973
 - President Reagan made GPS available for private sector-use in 1983
 - GPS fully operational in 1996
 - Selective availability turned off in 2000
- Benefits accrue in the 1980s and 1990s, but take off beginning in the late 2000s
 - Advances in chip, hardware, and software technologies
 - Miniaturization and commoditization of powerful devices
 - Availability of robust wireless networks
- Combination of GPS and other advances was transformative

Science Investments, Private-Sector Innovation, and Time

- GPS's PNT signal one less barrier to the development of innovation applications
 - Ubiquitous, available, reliable, accurate, precise... and free*
 - Known resource, promoted by researchers in the public and private-sector
- Innovators leverage GPS for applications not conceived in 1983
 - Telematics
 - High-speed wireless services
 - Location-based services for games, dating, turn-by-turn navigation
 - High-frequency trading
 - Some sectors are beginning to see benefits as long technology life cycles end (electric utilities)
- GPS is a service and asset, with attributes of a utility it is a platform for innovation

Summary

- \$1.4 trillion in economic benefits since 1984 for 10 sectors (range: \$900B to \$1.8T)
 - Productivity, efficiency gains
 - Lower environmental emissions, improved public health and safety
 - Enjoyment of location features of personal devices
- Most benefits have accrued since 2010, from innovation initiated in the 1950s and 1960s
- >\$1 billion per day in losses in the event of a GPS outage
- Study offers insights into the relationships between public investments, private-sector innovation, and time

RTI International





for global good