Department of Transportation and Public Facilities





ALASKA MARINE HIGHWAY SYSTEM Office of the General Manager

> 7559 North Tongass Highway Ketchikan, Alaska 99901-9101 Main: 907.228.7250 Fax: 907.228.6875

January 21, 2020

Dear Community Leaders and Members of the Public Interested in AMHS:

It is time to begin the public review process for the next Alaska Marine Highway System scheduling cycle. The proposed schedule patterns to be reviewed cover the summer from May, 2020 through September, 2020.

The schedule patterns proposed are based on the funding levels for FY21. The operating plan has been designed to meet community service needs while staying within available funding levels, and maintaining regulatory and safety standards for the vessels.

Please take the time to review and comment on this proposed schedule. The link to access the proposed schedule patterns is: http://www.dot.state.ak.us/amhs/share/schedule/considerations.pdf.

AMHS is also interested in knowing about any need for special events scheduling and requests that organizers or communities give the event name, dates, location, and arrival/departure times needed for each special event.

Please provide your written comments prior to February 03, 2020. Information may be faxed to 907-228-6873 or, preferably, emailed to <u>dot.amhs.comments@alaska.gov</u>. A public teleconference to hear additional comments and consider adjustments is scheduled for Tuesday, February 04, 2020 at 10:00 a.m. for Southeast schedules and at 1:30 p.m. for Southwest and Southcentral schedules. The meetings will be held at the Alaska Marine Highway Ketchikan Central Office, 7559 North Tongass Highway for participants wishing to attend in person.

The toll free number to participate in both teleconferences is: 1-515-604-9000, access code 279613.

It is the policy of the Department of Transportation & Public Facilities (DOT & PF) that no person shall be excluded from participation in, or be denied benefits of any and all programs or activities we provide based on race, religion, color, gender, age, marital status, ability, or national origin, regardless of the funding source including Federal Transit Administration, Federal Aviation Administration, Federal Highway Administration and State of Alaska Funds.

The State of Alaska Department of Transportation & Public Facilities (DOT & PF) complies with Title II of the Americans with Disabilities Act of 1990. Individuals with disabilities who may need auxiliary aids, services, and/or special modifications to comment should contact AMHS Operations Manager, Captain Tony Karvelas at

"Keep Alaska Moving through service and infrastructure."

(907) 228-7252 or email at <u>anthony.karvelas@alaska.gov</u> no later than January 27, 2020 to make any necessary arrangements.

If you have any additional questions or need additional information, please contact the AMHS Operations Manager, Captain Tony Karvelas, at (907) 228-7252.

Sincerely, Faliment

Captain John F. Falvey, Jr. General Manager Alaska Marine Highway

ENCLOSURES:

Draft FY21 Operating Plan Calendars of Events Weekly Vessel Pattern Graphs FY21 Vessel Deployment Plan

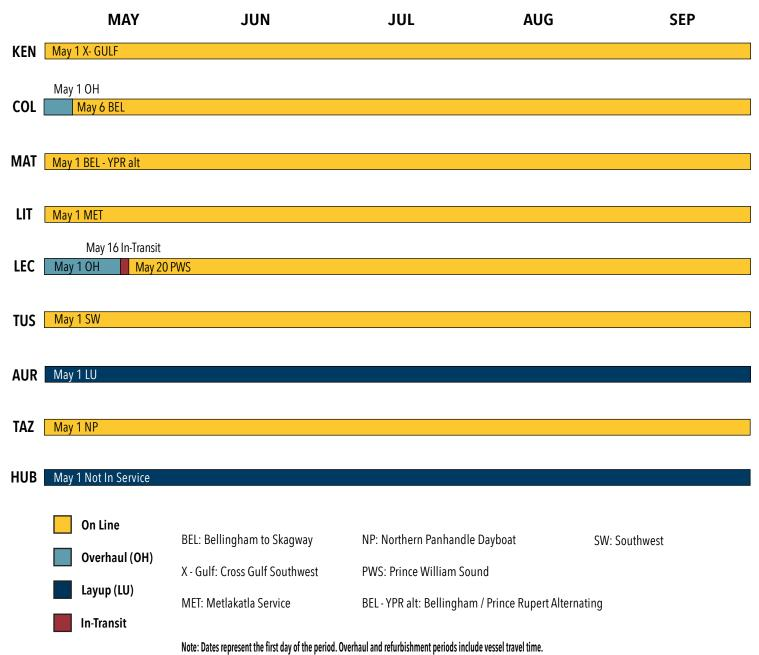
DISTRIBUTION:

All Southeast Alaska Mayors All Southcentral Alaska Mayors All Southwest Alaska Mayors Alaska Travel Industry Association ARDORS Commercial Shipping Companies CVBs DOT/PF Southeast Regional Director Marine Transportation Advisory Board Managers, AMHS Terminals Masters, AMHS Vessels Unions

IBU MM&P MEBA Tlingit & Haida Central Council S.E. Alaska Tribal Government Advisory Committee

Operating Plan

Summer 2020



Alaska Marine Highway System Summer 2020

January 17, 2020

Proposed Vessel Deployment

- Kennicott to operate Bellingham/Juneau cross the Gulf to Southwest, May through September.
- Columbia to remain on the Friday Bellingham Route, May through September.
- Matanuska to sail from Prince Rupert twice per week every other week (4x mo) and from Bellingham twice per month, May through September.
- Tazlina to sail Lynn Canal four days per week, Hoonah/Gustavus twice a week every other week, alternating with Angoon twice a week every other week.
- Lituya to sail 5 days per week between Annette Bay and Ketchikan
- Tustumena to sail the Southwest Route with two Aleutian chain trips in May and September.
- LeConte to sail between Cordova, Valdez and Whittier, also serving Tatitlek and Chenega Bay once per month May 20 through September.

Guide to Reading and Using AMHS Scheduling Graphs

(Or Spider Graphs as they are affectionately known)

The AMHS scheduling graphs convey a massive amount of information on a single page, and they can be confusing to understand and interpret. The following explanations and suggestions may help.

1. The title of the graph defines the geographic area depicted by the chart and the time period to which it applies. When "Wk 1 & 3" or "Wk 2 & 4" appear, it implies that the schedule alternates every other week of the month (i.e. that the schedule is not the same every week). Essentially, a week 1 schedule would be followed by week 2, then back to week 3 (which is the same as week 1) and so on to round out the 4 weeks of a month.

2. The days of the week and times of the day are spread across the top axis of the chart. Midnight to midnight is shown for each day with only noon shown on the graph for reference and to declutter it.

3. The various ports are shown on the left side axis of the chart using their three letter AMHS designator. A key to decipher port and ship codes is on page 2 of this guide. Ports with only one dock or ship berth are shown on a single line. Ports with multiple docks have a line for each dock (e.g. JNU 1, JNU 2, JNU 3). They are generally arranged in geographic order, such as Skagway at the top (north) and Bellingham at the bottom (south).

4. Each ship is shown in a different color, and has the ship's three letter identifier listed beside it throughout the chart for reference. A solid bar of a particular ship's color in a specific port's row on the chart indicates the time for that ship to be in that port. By reference to the top axis, you can determine the approximate times of those in port periods.

5. Thin lines of a ship's color between ports indicate transit time for that particular ship between the two ports at either end of the line.

6. Thin lines that "run off the right edge of the chart" are continued, either on the left edge of the same chart (if running on a weekly scheduling cycle) or on the left edge of the alternating Wk 1&3, Wk 2&4 chart (if running on a two week scheduling cycle).

7. Ships that transition between geographic areas (e.g. Kennicott going across the Gulf of Alaska) have a notation box at the end of their thin transit line indicating such "To X-Gulf" or "Fr X-Gulf"

Suggestions for use:

1. To see what a particular ship does, just follow that ship's colored line as it zigzags across the chart to determine what ports it visits and on what days and at what approximate times.

2. To see what service a particular community receives, just follow that community's horizontal row across the chart to see what ships stop in that community and on which days of the week and times of the day that happens. You can also determine, by looking at that ship's thin transit lines, where a ship serving your community is coming from and where it is going to next.

AMHS Community and Ship Three Letter Codes

Communities

ANB=Annette Bay AKU = AkutanANG = AngoonBEL = Bellingham, WA CBY = Cold BayCDV = CordovaCHB = Chenega BayCHG = ChignikFPS = False Pass GUS = GustavusHNS = Haines HNH = HoonahHOM = HomerJNU = Juneau (Auke Bay) KAE = KakeKCV = King Cove KOD = Kodiak KTN = Ketchikan OLD = Old HarborORI = Port Lions OUZ = OuzinkiePEL = PelicanPSG = Petersburg SDP = Sand Point SDV = SeldoviaSGY = Skagway SIT = SitkaTAT = TatitlekTKE = TenakeeUNA = Unalaska/Dutch Harbor VDZ = ValdezWRG = Wrangell WTR = Whittier YAK = YakutatYPR = Prince Rupert, BC

<u>Ships</u>

AUR = Aurora CHE = Chenega (Fast Ferry) COL = Columbia FWX = Fairweather (Fast Ferry) KEN = Kennicott LEC = LeConte LIT = Lituya MAL = Malaspina MAT = Matanuska TAK = Taku TUS = Tustumena

DRAFT

SE Summer 2020 Wk 1 & 3



TUESDAY WEDNESDAY THURSDAY MONDAY FRIDAY SATURDAY SUNDAY noon noon noon noon noon noon noon To X-Gulf MAT COL τ̈́AΖ ΤΑΖ SGY 1 Fr X-Gulf HNS COL /TAZ 1 TAZ MAT JNU_3 KEN / : JNU_2 COL MAT JNU_1 MAT HNH TKE GU ANG TAZ TAZ COL SIT KAE, MAT PSG MAT COL WRG MAT COL MAT KTN_3 LIT Ĺт LIT ĹГ ĿТ KTN_2 / COL KTN_1 MAT MAT COL - 13 1 1 ANB YPR BEL MAT COL

DRAFT

SGY

HNS

JNU_3

JNU_2

JNU_1

HNH

TKE

SIT

KAE

PSG

WRG

KTN_3

KTN_2

KTN_1

ANB

YPR

BEL

GU ANG SE Summer 2020 Wk 2 & 4



TUESDAY WEDNESDAY THURSDAY MONDAY FRIDAY SATURDAY SUNDAY noon noon noon noon noon noon noon TAZ COL MAT COL TAZ MAT TAZ Fr X-Gulf COL MAT MAT KEN TAZ TAZ MAT COL MAT MAT COL MAT MAT COL MAT MAT MAT COL MAT ĹТ ĹΙΤ LIT LIT ĿΙΤ 1/ MAT MAT KEN | MAT MAT COL MAT MAT COL KEN

MAY	rev 12-20-19			
	Great Ak Craftbeer and Homebrew Fe Little Norway	est HNS PSG	May 22-23	
JUNE	Kluane Bike Relay Celebration	HNS JNU	June 20 June 10-13	
JULY	Dustball Tournament SE Alaska State Fair	WHT HNS	Jul 30-Aug 2	
<u>AUGUST</u>	Founder's Day Dog Salmon Festival	MET KAE		
<u>SEPTEMBER</u>	<u>R</u> Mudball Klondike Road Relay	SIT SGY	Sep 11-12	

Please review the above Community Calendar of Events and comment on any events that are missed for your community. Schedule patterns may be changed if warranted to be able to provide service to/from the events.

Summer 2020 Southeast Community Events

DRAFT

SW Summer 2020 Wk 1 & 3



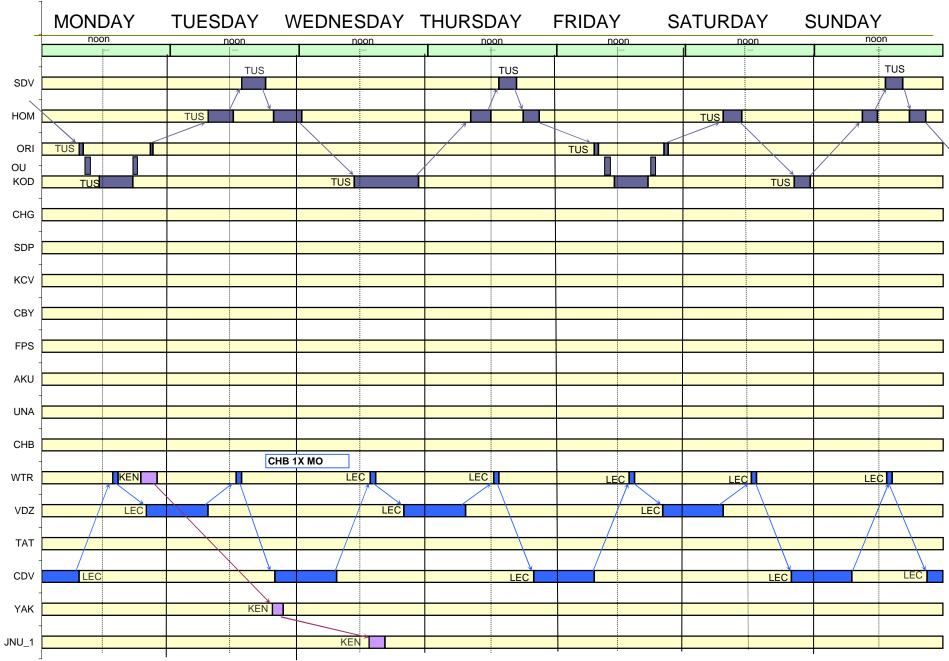
FRIDAY TUESDAY WEDNESDAY THURSDAY MONDAY SATURDAY SUNDAY noon noon noon noon noon noon noon TUS TUS TUS SDV HOM TUS TUS ORI TUS TUS TUS OU KOD TUS KEN TUS CHG SDP KCV CBY FPS AKU UNA CHB LEC WTR LEC KEN LEC LEC LEC VDZ LEC LEC LEC TAT CDV LEC LEC LEC LEC LEC KEN YAK JNU_1 KEN KEN

DRAFT

SW Summer 2020 Wk 2 & 4



Revised 01-15-2020

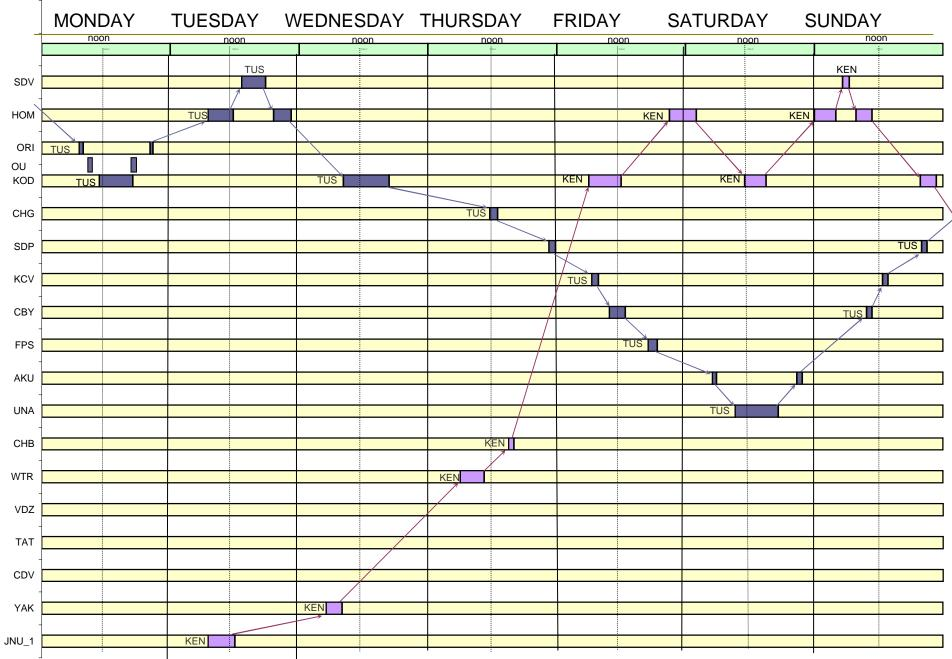


DRAFT

SW Summer 2020 May & Sep Wk 1 & 3



Revised 05-12-2016



MAY	Summer 2020 SW/SC Community Events rev 01-17-20			
<u>MAY</u>	PWS Shorebird Festival Kodiak Crab Festival	CDV KOD	May 7-10 May 21-24	
JUNE	Copper River Nouveau	CDV	6-Jun	
JULY	Copper River Wild Festival	CDV	July 17-18	

<u>AUGUST</u>

SEPTEMBER

Please review the above Community Calendar of Events and comment on any events that are missed for your community. Schedule patterns may be changed if warranted to be able to provide service to/from the events.