### VIRGINIA STANDARDS OF LEARNING

### **Spring 2007 Released Test**

# END OF COURSE WORLD GEOGRAPHY

Form H0117, CORE 1

### **Property of the Virginia Department of Education**

©2007 by the Commonwealth of Virginia, Department of Education, P.O. Box 2120, Richmond, Virginia 23218-2120. All rights reserved. Except as permitted by law, this material may not be reproduced or used in any form or by any means, electronic or mechanical, including photocopying or recording, or by any information storage or retrieval system, without written permission from the copyright owner. Commonwealth of Virginia public school educators may reproduce any portion of these released tests for non-commercial educational purposes without requesting permission. All others should direct their written requests to the Virginia Department of Education, Division of Student Assessment and School Improvement, at the above address or by e-mail to Student\_Assessment@doe.virginia.gov.

Page 27, item 32: © Adam Woolfitt/CORBIS

Page 37, item 49: © Mike Roessler/CORBIS

Page 40, item 53: © K.M. Westermann/CORBIS

Page 44, item 59: © Sheldan Collins/CORBIS

### **Directions**

Read each question carefully and choose the best answer. Then mark the space on your answer document for the answer you have chosen.

### **SAMPLE**

Temperature and precipitation are characteristics of —

- **A** longitude
- **B** climate
- **C** vegetation
- **D** latitude

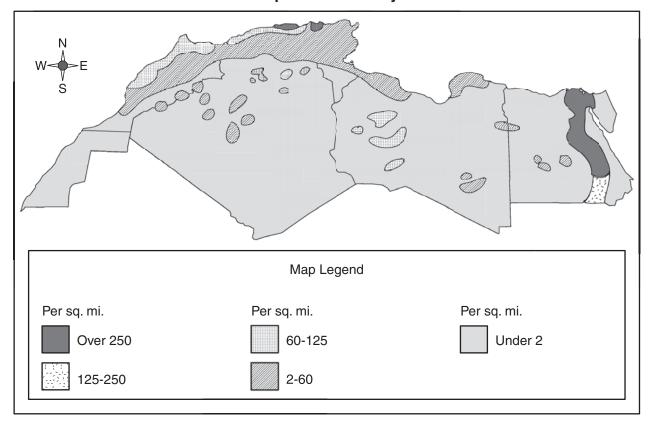
### **Western Europe**



### What is the approximate distance from Paris, France, to Madrid, Spain?

- A 350 miles
- **B** 450 miles
- C 550 miles
- **D** 650 miles

# North Africa Population Density



# Which of the following *best* explains the population distribution of North Africa?

- **F** The natural vegetation encourages nomadic herding.
- **G** Mineral deposits have led to the creation of urban centers.
- **H** Settlements are found in areas with reliable sources of water.
- **J** The economy of the region encourages widespread small communities.

### 3 The conflict between Israelis and Palestinians is *most* likely related to —

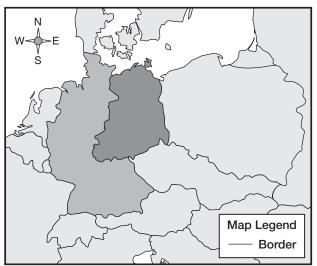
- **A** economic connections to the area
- **B** the petroleum deposits in the area
- **C** religious attachments to the area
- **D** the agricultural growth in the area

4

### **Germany After World War I**

# W E S Map Legend — Border

### **Germany After World War II**

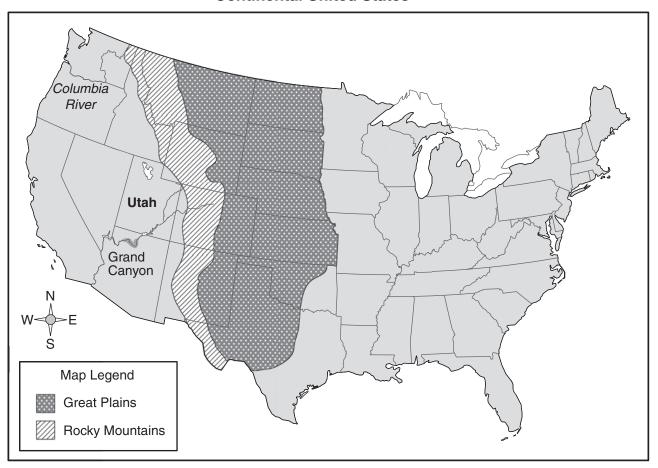


### These maps show that after World War II Germany was —

- **F** controlled by Austria
- **G** expanded into a larger country
- **H** annexed by France
- **J** divided into two countries



### **Continental United States**



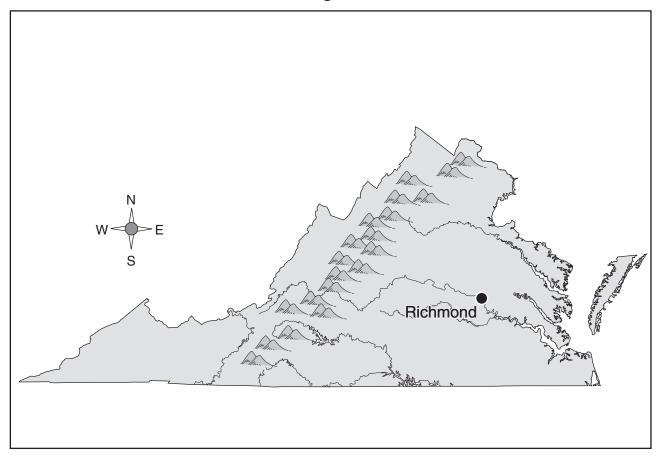
### Using a physical characteristic as a reference point, Utah is located —

- A east of the Great Plains
- **B** south of the Grand Canyon
- **C** north of the Columbia River
- **D** west of the Rocky Mountains

# 6 The negative impact of using coal and oil in the United States and Western Europe is —

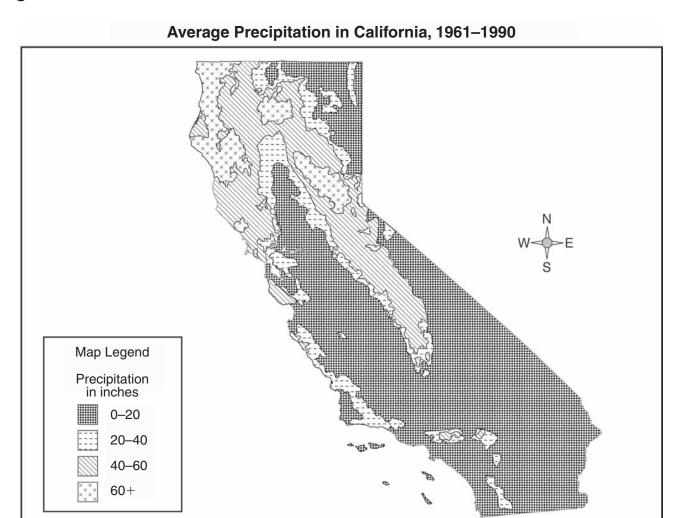
- **F** economic
- **G** cultural
- **H** environmental
- **J** political

### Virginia



### Richmond, Virginia, developed as a site —

- A adjacent to coal fields
- **B** near mountain passes
- **C** along the coast
- **D** at the fall line



### This thematic map would be $\it most$ useful to a -

- **F** manufacturer
- **G** lawyer
- **H** fisher
- **J** farmer

### 9 Which pair of countries shares a common language?

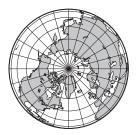
- **A** France and Colombia
- **B** Germany and Egypt
- **C** Italy and Cambodia
- **D** Portugal and Brazil



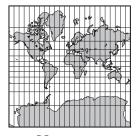
Goode's Interrupted Equal-Area



Robinson



Polar



Mercator

The Southern Hemisphere is visible on how many of these map projections?

- **F** One
- **G** Two
- **H** Three
- **J** Four

### 11 Technological improvements in housing materials allow people to live —

- A closer to schools
- **B** in larger homes
- **C** closer to urban areas
- **D** in various environments

# 12 Which of the following push factors caused millions of people to flee their homes in Bosnia during the early 1990s?

- **F** Religious persecution
- **G** Environmental pollution
- **H** Overpopulation
- J Lack of job opportunities

# 13 Geographers use pictures taken by remote sensing devices for all of the following *EXCEPT*—

- **A** monitoring pollution
- **B** calculating death rates
- **C** forecasting weather
- **D** studying traffic patterns



**Black Sea Area** 



Istanbul's relative location, shown on this map, contributed to its importance by allowing the city to control the  $-\!\!\!\!\!-$ 

- **F** oceans
- **G** rivers
- **H** straits
- **J** plains

- 15 The introduction in South Asia of new types of high-yield rice and wheat is called the
  - **A** green market
  - **B** green revolution
  - **C** greenhouse effect
  - **D** greenbelt movement

- 16 Seismic monitoring provides a way of minimizing the impact of which of the following natural hazards?
  - **F** Tornadoes
  - **G** Hurricanes
  - **H** Floods
  - **J** Earthquakes

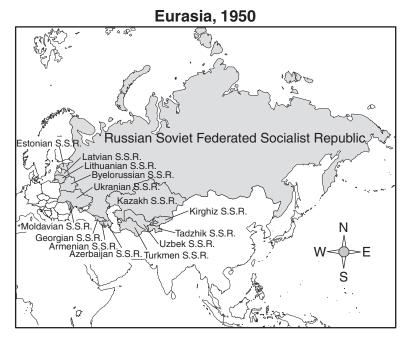
- 17 In eastern Canada, damage has been caused to trees, plants, fish, and buildings by pollutants from factories. This type of pollution is called
  - **A** acid rain
  - **B** the ozone layer
  - **C** the greenhouse effect
  - **D** mercury poisoning

18



According to the information in this map, which languages are *most* likely spoken by a majority of the people of Switzerland?

- **F** Danish, German, and Polish
- **G** English, French, and Spanish
- **H** French, German, and Italian
- **J** English, Italian, and Spanish





### The most likely reason for the differences in the two maps is the —

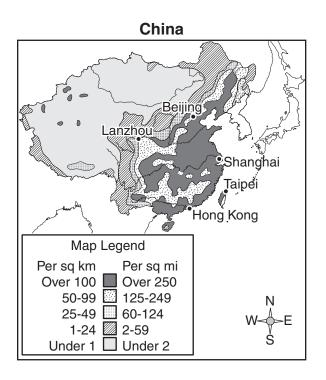
- **A** expanded military power of the old Soviet Union
- **B** collapse of the Soviet Union
- **C** gradual lessening of ethnic loyalties in the former Soviet Union
- **D** successful attempts by the former Soviet Union to crush nationalistic sentiments

### 20 Humanitarian responses to natural disasters led to the creation of the —

- **F** United Nations (UN)
- **G** European Union (EU)
- **H** Red Cross/Red Crescent
- J Commonwealth of Nations

# 21 The uneven distribution of natural resources on the Earth is being balanced through —

- **A** population distribution
- **B** world trade
- **C** forced sharing
- **D** bartering



### This map is *most* useful to determine —

- **F** total population
- **G** natural resources
- **H** population density
- **J** distribution of cities

# Selected Quality of Life Indicators

Urban Population	34%
Population Growth Rate	2.5%
Population Under 15 Years	45%
Life Expectancy (in years)	38
Infant Mortality (per 1,000 births)	114

# Which country would *most* likely be represented by the information in the table?

- **A** Australia
- **B** France
- **C** Ethiopia
- **D** Japan

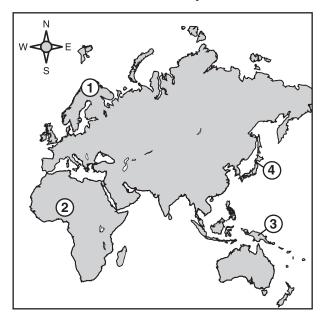
### Mississippi River



### The source of the Mississippi River is closest to —

- F Bemidji, Minnesota
- **G** Cairo, Illinois
- **H** New Orleans, Louisiana
- J St. Louis, Missouri

**Eastern Hemisphere** 



Which region is currently undergoing the process of desertification?

- **A** 1
- **B** 2
- **C** 3
- **D** 4

# Per Capita GDP of Selected South American Countries, 2002



# Based on the information on this map, which of the following statements about economic activity is correct?

- **F** Coastal countries have limited access to natural resources.
- **G** These countries have similar access to human resources.
- **H** These countries have similar access to modern technologies.
- **J** Landlocked countries have limited access to trade routes.



### 27 Pittsburgh, Pennsylvania, owes its growth and prosperity to the —

- **A** steel industry
- **B** aircraft industry
- **C** computer industry
- **D** automobile industry

### 28 Money is an example of a —

- **F** nonrenewable resource
- **G** natural resource
- **H** capital resource
- **J** labor resource

# 29 In the United States, no new nuclear power generators have been constructed since 1996, *primarily* because of the —

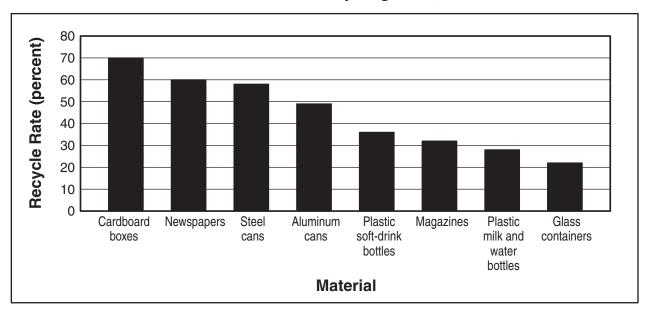
- **A** concerns over the issue of safety
- **B** discovery of vast oil deposits
- **C** opposition from coal miners
- **D** low cost of generating electricity



### 30 A boat sailing on the Seine River is in -

- **F** Spain
- **G** Italy
- **H** Poland
- **J** France

### **United States Recycling Rates, 2001**



# Based on the information in this table, which materials are *most* commonly recycled?

- **A** Wood products
- **B** Metal products
- **C** Plastics
- **D** Glass

### **Carcassonne, France**



Based on the photograph, this city was designed to serve as a center for -

- **F** trade
- **G** religion
- **H** security
- **J** administration

# 33 The Brazilian government is struggling against miners, ranchers, and farmers to preserve what type of ecosystem?

- **A** Rain forests
- **B** Savannas
- **C** Wetlands
- **D** Chaparrals

### 34 The greater the country's level of economic development, the —

- **F** lower the cost of living
- **G** higher the agricultural labor force
- **H** lower the urban population
- **J** higher the quality of life

### 1998

Country	Population	Gross Domestic Product (GDP) per Capita
Bahrain	600 thousand	\$13,000
Italy	58 million	\$19,600
Pakistan	140 million	\$2,300
Singapore	3.5 million	\$21,200


The United Arab Emirates (UAE) is an oil-rich state with many jobs to fill. Which country in the table is *most* likely to be the source of large numbers of immigrants to the UAE?

- **A** Bahrain
- **B** Italy
- **C** Pakistan
- **D** Singapore

# Which of the following factors has slowed India's economic development and prevented improvement in the people's standard of living?

- **F** An aging population
- **G** Lack of energy resources
- **H** Plentiful natural resources
- **J** A high population growth rate





### This image represents Jim's —

- A directional indicator
- **B** absolute location
- **C** map orientation
- **D** mental map

## Regional Manufacturing Jobs, 1970 and 1984

State	1970	1984
Indiana	717,420	630,023
Michigan	1,082,044	958,282
Ohio	1,421,623	1,139,584
Pennsylvania	1,543,859	1,142,821

# As a result of this economic trend, what name has been given to this manufacturing region?

- **F** Sun Belt
- **G** Rust Belt
- **H** Wheat Belt
- J Cotton Belt

### 39 The European Union (EU) was formed primarily to provide —

- **A** emergency assistance for sub-Saharan countries
- **B** economic cooperation between members
- **C** common military defense for members
- **D** political power to rival the United States



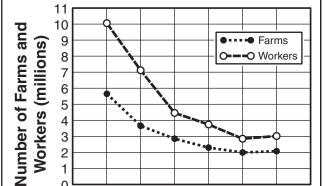
### 40 Farmers in Southeast Asia have adapted mountainous areas for agricultural use by —

- F building levees
- G constructing terraces
- Н practicing crop rotation
- developing contour cultivation J

41

**Farms and Workers** 

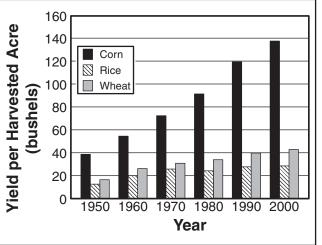
in the United States, 1950–2000



1950 1960 1970 1980 1990 2000

Year

### **United States Harvests for** Selected Crops, 1950-2000



### Which most likely caused the trends shown in these graphs?

- Advanced agricultural technologies Α
- Improved transportation systems В
- Increased agricultural imports C
- Expanded suburban areas D

### 42 The ancient Incan city located in the Andes Mountains of Peru is —

- **F** Machu Picchu
- **G** Chichén Itzá
- **H** Tenochtitlán
- **J** Teotihuacan

43

# Imports and Exports of European Countries (1993)

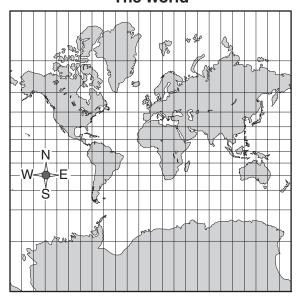
Country	Principal Export	Principal Import
United Kingdom	Oil	Electrical Machinery
Luxembourg	Steel	Oil
Norway	Oil	Machinery
Portugal	Clothing	Oil
Romania	Machinery	Oil

# According to the information in the chart, which two countries are economically interdependent and would make the *most* effective trading partners?

- **A** United Kingdom and Portugal
- **B** Luxembourg and Romania
- **C** Romania and Norway
- **D** Norway and Portugal



**The World** 



On the map, land areas are most distorted at the —

- **F** equator
- **G** high latitudes
- **H** prime meridian
- **J** middle latitudes

- 45 The North Atlantic Treaty Organization (NATO) is a political and military alliance with members *primarily* from Western European nations and the
  - **A** United States
  - **B** Dominican Republic
  - **C** United Arab Emirates
  - **D** Central African Republic

### Per Capita Gross Domestic Product (GDP) for Selected Countries

Country	Per Capita GDP
Chile	\$9,900
Egypt	\$3,900
Greece	\$19,900
Philippines	\$925

### Which country *most* likely relies on primary economic activities?

- **F** Chile
- **G** Egypt
- **H** Greece
- **J** Philippines

### 47 Which technology has promoted globalization?


- **A** Electronic investigations
- **B** Airline security systems
- **C** Internet communications
- **D** Computerized assembly lines



# 48 Which country benefits *most* from a major economic alliance with the United States?

- **F** Chile
- **G** Brazil
- **H** Mexico
- **J** Guatemala

### **Notre Dame**



### With which religion is the structure in this photograph associated?

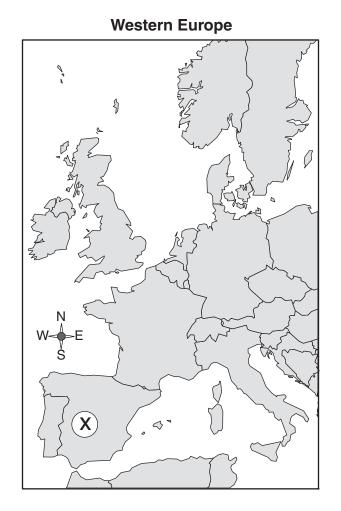
- **A** Hinduism
- **B** Christianity
- **C** Judaism
- **D** Buddhism

# 50 All of the following are demographic factors used in determining the total population of a country EXCEPT —

- **F** birth rate
- **G** marriage rate
- **H** death rate
- **J** immigration


### 51 Which country has a history of the *most* ethnic conflict?

- **A** Brazil
- **B** Canada
- **C** Australia
- **D** Yugoslavia



### Which of the following peninsulas does the "X" on the map represent?

- **F** Iberian
- **G** Italian
- **H** Jutland
- **J** Scandinavian



Systems of canals and pumps like the ones shown in this photograph have created polders in  $\boldsymbol{-}$ 

- **A** Italy
- **B** Spain
- **C** the Netherlands
- **D** the United Kingdom

### 54 The chernozem of Russia is a type of —

- **F** soil
- **G** icon
- **H** ballet
- **J** mineral



### The use of this advertisement in Russia is a result of —

- **A** cultural diffusion
- **B** trademark violations
- **C** advanced technology
- **D** environmental concerns

# One of the factors that contributed to Japan's industrial growth during much of the 20th century was that it benefited from having —

- **F** sources of investment capital
- **G** areas of fertile farmland
- **H** supplies of fossil fuels
- **J** deposits of iron ore

# 57 Which of the following factors significantly contributes to the shrinking of the Aral Sea?

- **A** Erosion
- **B** Irrigation
- **C** Pollution
- **D** Sedimentation

# United States Gross Domestic Product (GDP) in 1998

Industry	Dollars (in billions)
Agriculture, Forestry, and Fishing	125.2
Mining	105.9
Construction	373.2
Manufacturing	1,432.8
Transportation and Public Utilities	759.1
Wholesale Trade	613.8
Retail Trade	781.9
Finance, Insurance, and Real Estate	1,674.2
Services	1,841.3

### Which of the following best summarizes the information in the table?

- **F** The United States economy is diverse.
- **G** The economy of the United States is based on agriculture.
- **H** The United States economy is dependent on imports.
- **J** The economy of the United States is based on manufacturing.



### The monument pictured is found in -

- **A** Egypt
- **B** China
- **C** Turkey
- **D** India

# 60 Which country is characterized by peaceful relationships between its different ethnic groups?

- **F** Nigeria
- **G** Cyprus
- **H** Rwanda
- **J** Switzerland

### Answer Key-EOC029-H0117

Answer Rey-E0C029-H0117			
Test Sequence		Reporting	
Number	Correct Answer	Category	Reporting Category Description
1	D	001	Physical and Regional Geography
2	Н	003	Global and Urban Geography
3	С	003	Global and Urban Geography
4	J	002	Cultural Geography
5	D	001	Physical and Regional Geography
6	Н	003	Global and Urban Geography
7	D	003	Global and Urban Geography
8	J	001	Physical and Regional Geography
9	D	003	Global and Urban Geography
10	Н	001	Physical and Regional Geography
11	D	001	Physical and Regional Geography
12	F	003	Global and Urban Geography
13	В	001	Physical and Regional Geography
14	Н	003	Global and Urban Geography
15	В	001	Physical and Regional Geography
16	J	001	Physical and Regional Geography
17	A	001	Physical and Regional Geography
18	H	002	Cultural Geography
19	В	002	Cultural Geography
20	Н	002	Cultural Geography
21	В	004	Economic Geography
22	Н	001	Physical and Regional Geography
23	С	004	Economic Geography
24	F	001	Physical and Regional Geography
25	В	001	Physical and Regional Geography
26	J	004	Economic Geography
27	Α	003	Global and Urban Geography
28	Н	004	Economic Geography
29	A	004	Economic Geography
30	J	001	Physical and Regional Geography
31	A	003	Global and Urban Geography
32	Н	003	Global and Urban Geography
33	A	003	Global and Urban Geography
34	J	004	Economic Geography
	C	003	
35			Global and Urban Geography
36	J	004	Economic Geography
37	D	001	Physical and Regional Geography
38	G	001	Physical and Regional Geography
39	В	002	Cultural Geography
40	G	001	Physical and Regional Geography
41	Α	001	Physical and Regional Geography
42	F	001	Physical and Regional Geography
43	С	004	Economic Geography
44	G	001	Physical and Regional Geography
45	Α	002	Cultural Geography
46	J	004	Economic Geography
47	С	004	Economic Geography
48	Н	001	Physical and Regional Geography
49	В	003	Global and Urban Geography
50	G	003	Global and Urban Geography
51	D	002	Cultural Geography
52	F	002	Physical and Regional Geography
53	C	001	Physical and Regional Geography  Physical and Regional Geography
	F		
54		001	Physical and Regional Geography
55	A	003	Global and Urban Geography
56	F	004	Economic Geography
57	В	001	Physical and Regional Geography
58	F	004	Economic Geography
59	D	001	Physical and Regional Geography
60	J	002	Cultural Geography

### World Geography, Core 1

<b>1</b>	
If you get this	Then your
many items	converted scale
correct:	score is:
0	000
1	096
2	144
3	172
4	193
5	209
6	223
7	235
8	246
9	255
10	264
11	272
12	280
13	287
14	294
15	301
16	307
17	313
18	319
19	325
20	330
21	336
22	341
23	346
24	351
25	356
26	361
27	366
28	371
29	376
30	381
31	386
32	391
33	396
34	401
35	406
36	411
37	416
38	422
39	427
40	432
41	438
42	444
43	449
44	456
45	462
46	468
47	475
48	483
49	490
50	498
51	507
52	517
53	528
54	540
55	553
56	570
57	
	591
58	600
59	600
60	600